

CYCLE TRACKS, RAIL TRAILS AND GREENWAYS NORTHERN PORTUGAL www.portoenorte.pt

portoenorte

- Presentation 4
- 6 Introduction
- 8 Map

Alfândega da Fé

- Alfândega da Fé Cycle track 10 Alijó
- Town Park Greenway 12 Amarante
- 14 Tâmega Line Rail Trail Arcos de Valdevez
- Arcos de Valdevez Greenway 16
- Ermelo Greenway 18 Armamar
- Douro River Greenway Folgosa 20 Barcelos
- 22 Riverside Front Greenway
- 24 City Park Greenway Braga
- Braga Greenway 26 Braganca
- 28 Fervenca Cycle Track
- Fervenca Polis Cycle Track 30
- Mãe D' Água Rail Trail 32

Cabeceiras de Basto

- 34 Tâmega Line Rail Trail Caminha
- Camboas' Path Cycle Track 36
- Âncora River Mouth Cycle Track 38
- Minho River Greenway Lanhelas 40
- Minho River Greenway Seixas 42
- Sargaceiro's Path Greenway 44
- 46 Minho's Mouth Beach Greenway
- 48 Santo Isidoro Greenway
- Cristelo Greenway 50 Castelo de Paiva
- 52 Vila de Sobrado Cycle Track Celorico de Basto
- Tâmega Line Rail Trail 54 Chaves
- 56 Tâmega Riverbanks Cycle Track
- 58 Tâmega River Greenway - Chaves-Verin Espinho

2 I NORTHERN PORTLIGAL

- City Park Greenway 60
- 62 Coastal Greenway

116 **Riverside Greenway**

Esposende

- Esposende Riverine Greenway 64 Fafe
- 66 Fafe-Guimarães Rail Trail Felgueiras
- Ladário Cycle Track Lixa 68
- Gondomar
- Avenida da Conduta Cycle Track 70
- 72 Avenida Oliveira Martins Cycle Track
- D. Miquel Road Cycle Track 74
- 76 Vila Verde Cycle Track
- 78 Gondomar Polis Cycle Track

Guimarães Guimarães-Fafe Rail Trail

- 80 Lousada
- Lousada Greenway 82
- Macedo de Cavaleiros
- Azibo Reservoir Greenway 84 Maia
- Vilar de Luz Municipal Aerodrome Cycle 86 Track
- Souto Brandinhães Rail Trail 88
- Avioso Park Greenway 90 Matosinhos
- Coastal Cycle Track (Cabo do Mundo) 92
- 94 Matosinhos Beach Cycle Track
- 96 Entre Quintas Cycle Track
- 98 Pampelido Cycle Track
- 100 Matosinhos Boulevard/Promenade Cvcle Track
- Nó de Lavra Cycle Track 102
- Miranda do Douro 104 Sabor Rail Trail - Sendim Section - Duas
- Igreias
- Mirandela
- Mirandela Cycle Track 106 Moncão
- Minho River Rail Trail 108 Oliveira de Azeméis
- 110 Oliveira de Azeméis Cycle Track
- Paços de Ferreira Freamunde City Park Greenway 112 Paredes
- City of Paredes Cycle Track 114
 - Peso da Régua

Ponte da Barca

118 Ponte da Barca Cycle Track 120 Lima River Greenway - Acudes Section Vila do Conde

174

176

178

180

182

184

186

188

190

192

194

196

198

200

202

204

206

208

210

Atlantic Coastal Road Cycle Track

Avenida da Liberdade Cvcle Track

Avenida do Castelo Cvcle Track

Avenida Nassica Cycle Track

Ave Coastal Road Cycle Track

Espaco Natureza Cycle Track

South Coast Greenway

Vila Nova de Cerveira

Vila Nova de Famalição

Cabedelo-Aguda Cycle Track

Famalição - Póvoa de Varzim Rail Trail

Areinho de Oliveira do Douro Cvcle Track

Historic Centre - Waterfront Cycle Track

Granja - São Félix da Marinha Cycle Track

Vila Flor Cycle Track

River Path Rail Trail

Vila Nova de Gaia

Vila Pouca de Aquiar

Vimioso Park Greenway

Riverside Road Greenway

Tourist information

Corgo Rail Trail

Corgo Rail Trail

Vila Real

Vimioso

Vizela

Vila Flor

- Ponte de Lima
- 122 Lagoas Greenway
- Laranjas Greenway 124
- 126 Veigas Greenway Acudes Greenway 128
 - Porto
- Boavista Avenue Cycle Track 130
- 132 Granja Creek Mouth's Cycle Track
- 134 Coastal Road Cycle Track
- 136 Prelada Cvcle track
- Asprela Granja Route Cycle Track 138 Póvoa de Varzim
- 140 Coastal Road Cycle Track
- Ribeira de Pena
- 142 Lamelas Natural Park Greenway Santa Maria da Feira
- Silveirinha Industrial Area's Cycle Track 144
- Ribeiras do Uíma Park Greenway 146 Santo Tirso
- Ribeiro do Matadouro Urban Park Cycle 148 Track
- 150 Ave Riverbank Promenade Cycle track São João da Madeira
- 152 São João da Madeira Cycle Track Network
- Sernancelhe 154 Lapa Cycle Track
 - Tarouca
- 156 City of Tarouca Cycle Track Torre de Moncorvo
- 158 Sabor Rail Trail
- Trofa

172

- 160 Azenhas Park Greenway Vale de Cambra
- 162 Vale de Cambra City Park Cycle Track Valenca
- 164 Minho River Rail Trail
 - Viana do Castelo
- City of Viana do Castelo Cycle Track 166
- 168 Lima River Greenway - Meadows Route
- Carreco Areosa North Coast Greenway 170 North Coast Greenway - South Section of Cahedelo - Riheira do Rodanho

3 | CYCLE TRACKS, RAIL TRAILS AND GREENWAYS



«At times, I also hear the wind blow by / And find that merely to hear the wind blow / makes it worth having been born.»

Fernando Pessoa

The soft breeze stroking your face or the fresh smell of the sea invading your senses are just some of the unique sensations that you can experience while riding a bike along the waterfront. While riding a bike, enjoy the feeling of freedom and pure tranguillity that such activity inspires - a sensation very similar to what you can experience when breathing the fresh air of the woods or when rediscovering a city along a cycle track. Search for the lost stories on the old railway tracks or simply go around the riverside and listen to the sounds of nature: these are just some of the suggestions that Tourism of

Porto and Northern Portugal has to offer you and you can discover it all with this guide. There are plenty of ways to enjoy the several lanes reserved for cyclists, as well as the greenways embedded in the natural environment or the rail trails that were recovered from abandoned railways. The most difficult part will be to choose from the variety of activities available. So, get your bike ready, choose comfortable clothing and footwear and map out your destination. In this guide, you can find several city tips, suggestions that include strolls by the sea and the riverfront. cvcle routes in green parks with fitness circuits, swimming-pools, terraces, tennis courts, children's parks, but also long cycle tracks which connect two cities or several small towns and villages. The challenge is set! Enjoy the healthy and upbeat atmosphere while visiting the castles. churches, forts and museums... Embrace the sunny or cloudy mornings and afternoons and go for a stroll, take a ride by the beach or get on a forest trail and visit the typical villages and wineries. This guide will give you all the necessary information to fully enjoy your nature holidays. There are Nature

and International Parks to visit, viewpoints, picnic areas, thermal spas, birdwatching points, as well as information on fauna and flora and where to keep your bicycles or where to rent it. Enjoy the outdoor spaces, ideal for children, grown-ups in shape or people with reduced mobility to exercise. Don't miss the opportunity to dance at popular festivities and pilgrimages, buy handicrafts at fairs, go to concerts, street shows and the different festivals that are held in the Northern Region of the country. More than a thousand events to choose from and to make your weekend or holiday a memorable

Once you've worked up an appetite, take note of the gastronomic and wine suggestions in this guide. There is nothing better than to take a break and recharge your batteries. Discover the many tasty and irresistible dishes, starters and desserts presented in this guide. Choose the ones that will satisfy you the most and boost your energy level, so you can get back on your bike and start pedalling around. Explore the cycle tracks of Porto and Northern Portugal, the greenways and rail trails and just like the poet, feel the wind blow by... and embrace the extraordinary feeling of being alive!

Bikes are a non-polluting means of transport with great agility and versatility on the, thus allowing its users to discover and explore touristic routes in the city or in the countryside while exercising. Therefore, Porto and Northern Portugal Tourism Board considered it was important to produce a guide where people could easily find information concerning Cycle tracks, Greenways and Rail trails in the North of Portugal. For the most experienced or just curious visitors. we sum up the official definitions of the three types of possible lanes to be found in the many Northern municipalities. These municipalities are aware of the importance that these infrastructures have for tourism. especially concerning the exploration of territory and local services and product offer. which ultimately lead to the creation of jobs and a more favourable setting for the national economic development.

INTRODUCTION

Cycle Track

A cycle track or bike path is a space built specifically for the traffic of bicycles, that is, it is a terrestrial communication lane with a level ground built for cyclists.

Rail Trails

"Ecopista" or "Pista Verde" (Rail trail) is the Portuguese designation for the routes which were once railway branches. These can be found in several regions of the country, creating a national network of paths that people can use to go for a stroll while surrounded by nature. This network of roads can sometimes be found in urban areas.

Vias Verdes, Voies Vertes, Voies Douces or Greenways are some of the international designations of infrastructures designed for non-motorized traffic. Considering Portugal's Rail Trails, REFER (National Railway Network) intends to join the European Greenways Network, which gathers nowadays many European countries, so as to to eventually become a member of the European Greenways Association. Rail trails are designed as nature routes, since the old railway branches do cover rural or natural areas with landscape value. The pavement is permeable, usually made with dirt track or gravel in order to preserve that rural path feature. In the urban areas that may have developed along these routes, the pavement is impermeable (typically made of asphalt or concrete), thus maintaining the other features of the area.

Greenway

Infrastructure for walking and/or cycling. Its main feature derives from being the link and interface between areas with environmental value, both locally and regionally. The following signalling is used at the beginning of these tracks in order to identify them:



for Cycles and pedestrians [with separation]



à

The following signs mark the end of the paths:

Path for Cycles

nd of Path for Cycles and strians [with separation]

End of Path for Cycles and pedestrians







ALFÂNDEGA DA FÉ Cycle track Alfândega da fé



Location: Alfândega da Fé Beginning: Praça do Município (City hall square) End: Rua Eng.⁹ Duarte Carrilho Length: 250 metres Access: town centre; from N215 and N315 roads GPS coordinates: Beginning: N 41.341328 0 -6.962870 End: N 41.342253 0 -6.961117 The cycle track is located in the heart of Alfândega da Fé. It goes partly around the City Garden making it possible for its users to enjoy a full set of tourist, cultural and sport infrastructures in the area, such as the House of Culture, the Green Park with fitness equipment and the children's park.

Accessibility for People with Reduced Mobility

Water closets and access to people with reduced mobility can only be found at the Green Park and in the City Hall Square.

Bicycle Storage and Parking Locations Parque Verde (Green Park)

Closest Health Centre/Hospital

Centro de Saúde de Alfândega da Fé Avenida Nova 5350-009 Alfândega da fé tel.: 279 460 000

Fauna/Birdwatching

Game: partridge, turtledove, pigeon and blackbird

Flora

Almond trees in bloom, olive trees, cherry tree, chestnut tree, vines and cork oak.

Picnic Parks

Largo do Prado and Avenida Eng.º Camilo Lemos de Mendonça

Parks/Nature Reserves ZPI, Baixo Sabor

Tourist Attractions Master José Rodrigues House of Culture (Casa da Cultura) Territory Interpretation Centre City Garden/Green Park Clock Tower Tile Panels Santo Antão da Barca Chapel of Mercy (Capela da Misericórdia) Mother Church (Igreja Matriz) of Sambade Chapel of Santo Amaro, Legoinha

Gastronomy and Wines

Traditional "fumeiro" (typical Portuguese smoked sausages), "sopas da segada" (typical soup, prepared with a sliced bread, olive oil, shredded cod and egg slices), "sopas da matança" (pork soups and dishes), partridge and rabbit à la caçador, grilled veal steak, boar with chestnut, PDO kid from Trás-os-Montes, river fishes in vinegar sauce, "rochedos" and "barquinhos" (typical sweets).

Festivities and Events

Cherry Fest, June Mountain Fest, November "Sete Sóis Sete Luas" (Seven Suns Seven Moons) Festival, September Theatre Fest, March



TOWN PARK Greenway Alijó





Location: Next to the Public Swimming Pools of Alijó Beginning: Public Swimming Pools Complex End: Public Swimming Pools Complex Length: 500 meters Access: Public Swimming Pools entrance, entrance by the area where the local fair takes place GPS coordinates: Beginning: 41°16′29.41″N 7°28′27.18″W End: 41°16′24.03″N 7°28′24.53″W

The selected route allows visitors to enjoy a green space perfectly framed in the urban centre of Aliió. This route allows its users to explore the Town Park, see a few animal species in the artificial lake and many autochthonous trees which raise the environmental heritage of this place. The park also has fitness equipment for workout, a tennis court, a basketball court (3x3), a Skate Park and a sports complex, perfect for sport lovers.

Bike Rental and Repair Bikes and Motorbikes Repair Shop Rua Henrique Pereira 5070 Alijó

Closest Health Centre/Hospital

Centro de Saúde de Alijó Largo do Tapado 5070-020 Alijó / tel.: 259 959 210

Fauna/Birdwatching

Turtledove, blackbird, sparrow, starling, magpie, goldfinch and nightingale

Flora

Plane tree, oak, poplar, Judas tree, olive tree, cypress and birch

Picnic Parks Town Park

Parks/Nature Reserves Tua Valley Natural Regional Park

Tourist Attractions

Dr. Matos Cordeiro Garden Chapel of Mercy (Igreja da Misericórdia) Pousada Barão de Forrester (Inn) Mother Church (Igreja Matriz) of Alijó Centenary Plane tree Távora's House City hall Public Library State Houses

Gastronomy and Wines

Bread stuffed with meat, "Cozido à portuguesa" (boiled varieties of meat, potatoes, smoked sausages and kale), roast kid, smoked meat, "feijoada" (bean stew) à la Transmontana, corns, roasted codfish with baked potatoes and "enchidos" (typical Portuguese smoked sausages). Wheat from Favaios, rye bread from Vila Chã and wheat and rye bread from Sta. Eugénia. Sweet "sarrabulho" (fried pork meat and a sort of porridge with shredded pork meat and blood, cinnamon, sugar and honey), toasted almonds covered in

fondant, "cavacas de Sta. Eugénia" (traditional sweet), borrachão cake (baked with port wine) and fried pumpkin sweets. Port wine, muscatel wine and sparkling wine.

Festivities and Events

Alijó Festivities, 13th until the 16th of August Alijó Summer Fest, July Saint Martin's Fair (São Martinho), November 11th Muscatel Fest, October



Bike Rental

Casa da Juventude de Amarante, managed by Aventura Marão Clube Avenida General Silveira, nº193 -Cepelos 4600-017 Amarante tel.: 255 420 234 e-mail: info@cj-amarante.org

Closest Health Centre/Hospital

Centro de Saúde de Amarante Rua Nova - S. Gonçalo 4600-093 Amarante tel.: 255 431 374

Hospital de Amarante - Centro Hospitalar Tâmega e Sousa, EPE Quinta da Lama, Telões 4600-758 Amarante tel : 255 410 500

Fauna/Birdwatching

Amarante has a wide diversity of fauna. It is home to a high number of species which allow the ecological characterization of the mountain region, namely: Eurasian tree sparrow, red squirrel, common huzzard, wild rabbit. tropical house gecko, chaffinch, boar, serin; piscicolous species (bogue, eel, river trout, dragonflies, Iberian emerald lizard), dipper, green woodpecker, goshawk, tawny owl. little owl. roe deer. shorttoed snake eagle, golden eagle, peregrine falcon, red-billed chough, Therian wolf and fox

Flora

In Amarante, it is possible to find three main types of vegetal formations, according to the altitude: riparian vegetation (alder, birch, willow, royal fern) and agricultural cultures (rye, wheat, potato, corn, vine, olive trees and fruit trees); forest, in lower areas (chestnut tree, strawberry tree, laurel, black oak, cork oak, maritime pine) and bushes (English oak, heather, *baccharis trimera*, sargassum, gorse and broom), together with herbaceous vegetation (eveningprimrose, forget-me-nots, foxglove, sand spurrey), in the highest altitudes

Picnic Parks

Lameira Leisure Park

Parks/Nature Reserves Amarante Forest Park and Alvão/

Marão Natural Park

TÂMEGA LINE RAIL Trail Amarante



The Tâmega Line Rail Trail crosses the municipalities of Amarante. Celorico de Basto and Cabeceiras de Basto, connecting the city of Amarante to the small town of Arco de Baúlhe, in a total length of 39 km. In Amarante, it extends for 9 km along the Tâmega Valley, allowing direct contact with the natural. cultural and historical heritage. The lane has a constant width of 3.5 m of dirt colour bituminous pavement, particularly suitable for cyclists and pedestrians.



Location: Amarante Beginning: Amarante city - railway station End: Northern boundary of the municipality in the parish of Chapa (continues towards Celorico de Basto) Length: 9,385 metres Access: A4 (exit 17)/city centre/ Avenida 1º de Maio Avenue/Rua Paulino António Cabral (Station) GPS coordinates: Beginning: N 41.274297 0 -8.082542 End: N 41.320260 0 -8.039064

Tourist Attractions

Amarante Historic Centre Gatão Railway Station Gatão Church, NM, 13th century Teixeira de Pascoaes Tomb Tâmega Valley and Marão Mountain Panoramas Santa Natália's Bridge Chapa Railway Station

Gastronomy and Wines

Traditional "Fumeiro" (typical smoked sausages), conventual confectionary and Vinho verde wine.

Festivities and Events

June Festivities, first weekend of June Amadeo de Souza-Cardoso (Art Biannual Event) Award, from September until December Theatre Festival, July

15 LOYOLE TRACKS RATE TRATES AND GREENWAYS



ARCOS DE VALDEVEZ GREENWAY ARCOS DE VALDEVEZ



Location: Arcos de Valdevez Beginning: N202 Road in Carregadouro, Jolda S. Paio End: Sistelo, by the castle Length: 32,711 metres Access: N202 Road - Arcos de Valdevez /Jolda S. Paio, N101 - Arcos de Valdevez/Vilela, M505-1 - Link road between N101 and M202-2, M202-2 - Vilela/ Sistelo. The greenway's access signage is visible along the entire path. GPS coordinates: Beginning: 41°47'30,889"N 8°30'13.374"W End: 41°58'19.182"N 8°22'22.925"W

The greenway expands along the rivers Lima and Vez. for 32.5 kilometres. The Lima route follows the municipality's right riverbank boundary, from Jolda S. Paio until the small village of Gandara, parish of Santar; the Vez track goes along the right riverbank, from the village of Sistela until the small village of Prova, in the parish of Paço. The implementation of the greenway allows for the route to be used while still completely preserving the environment. The requalification of this route of unique character in Arcos de Valdevez favours the peripherical landscape. promoting the safeguard, recovery and protection of the existent cultural and architectural heritage, as well

as the recognition of the ecologic and landscape values. Thus, a mainly rural or natural route was chosen for its implementation, although some parts can be found in urban areas. This tourist offer increases the variety of people that use the greenway, ranging from the daily and weekend users to the tourists whose use of the greenway is a more seasonal one.

Bicycle Storage and Parking Locations

Porta do Mezio Mezio - Cabana Maior 4970-092 Arcos de Valdevez tel.: 258 510 100 e-mail: portadomezio@ardal.pt www.portadomezio.pt

Bike Rental and Repair

ell NATURE 4



of the scape values. al or natural for its lthough e found in tourist offer ety of people way, daily and the tourists

Avenida Recontro de Valdevez, Loja 1 4970-593 Arcos de Valdevez tel.: 258 523 336/924 454 680 e-mail: geral@nature4.pt www.nature4.pt

Porta do Mezio Mezio - Cabana Maior 4970-092 Arcos de Valdevez tel.: 258 510 100 e-mail: portadomezio@ardal.pt www.portadomezio.pt

Closest Health Centre/Hospital

Centro de Saúde de Arcos de Valdevez Rua Eng.º Adelino Amaro da Costa 4970 Arcos de Valdevez tel.: 258 520 120 e-mail: csavaldevez@csarcos. min-saude.pt

Hospital Conde de Bertiandos - Ponte de Lima Largo Conde de Bertiandos 4990-041 Ponte de Lima tel.: 258 909 500 e-mail: administracaopl@ulsam. min-saude.pt

Fauna/Birdwatching

The municipality is part of the World Biosphere Reserve. The rivers Lima and Vez are included on the list of Sites of Community Importance within the Natura 2000 Network. These areas are classified as protected areas for the importance and rarity of its fauna and flora, the garron horse habitat, the cachena cow, the barrosã cow, the Iberian wolf, the boar, the wild cat and the European roe deer.

Flora

Oak, pine tree, chestnut tree, *cupressus* and birch

Picnic Parks

Sá Picnic Park Portela de Alvite Picnic Park, Sistelo

Parks/Nature Reserves

Peneda Gerês National Park, Porta do Mezio - Biosphere Reserve, *Pan Parks*

Tourist Attractions

Banks of the Vez River Banks of the Lima River Vilela Bridge Estrica Viewpoint Parish of Sistelo Sistelo Terraced fields House of the Sistelo Castle (Casa do Sistelo) Arcos de Valdevez Urban Centre Paço de Giela (rural castle) Mezio Gate. Arcos de Valdevez

Gastronomy and Wines

Cachena meat with rice and beans, "Cozido à Minhota" (boiled varieties of meat, potatoes, smoked sausages and kale), codfish à la Lavrador, "pica no chão" (chicken stew with vinegary blood), "rojões" (fried pork meat), "papas de sarrabulho" (a sort of porridge with shredded pork meat and blood), mountain kid, "charutos d'ovos" (typical sweet with almonds) with oranges from Ermelo, honey cake and Vinho Verde wine from Arcos de Valdevez

Festivities and Events

Festivities in honour of Our Lady of Lapa (Nossa Senhora da Lapa), second weekend of August Historic Recreation of the Tournament of Valdevez, July Our Lady of Peneda (Nossa Senhora da Peneda) Pilgrimage, from the 1st until the 8th of September Our Lady of the Castle (Nossa

Senhora do Castelo) Pilgrimage, Street Carpets, 40 days after Easter

Bicycle Storage and Parking Locations

Porta do Mezio (Mezio Gate) Mezio - Cabana Maior 4970-092 Arcos de Valdevez tel.: 258 510 100 e-mail: portadomezio@ardal.pt www.portadomezio.pt

Bike Rental and Repair

Avenida Recontro de Valdevez, Loja 1 4970-593 Arcos de Valdevez tel.: 258 523 336/924 454 680 e-mail: geral@nature4.pt www.nature4.pt

Porta do Mezio Mezio - Arcos de Valdevez 4970-092 Arcos de Valdevez tel.: 258 510 100 e-mail: portadomezio@ardal.pt www.portadomezio.pt

Closest Health Centre/Hospital

Centro de Saúde de Arcos de Valdevez Rua Eng.º Adelino Amaro da Costa 4970 Arcos de Valdevez tel.: 258 520 120 e-mail: csavaldevez@csarcos. min-saude.pt

Hospital Conde de Bertiandos - Ponte de Lima Largo Conde de Bertiandos



4990-041 Ponte de Lima tel.: 258 909 500 e-mail: administracaopl@ulsam. min-saude.pt

Fauna/Birdwatching

Cachena cow, barrosã cow, boar, otter, European roe deer and grey heron

Flora

Oaks, pine trees and chestnut trees

Picnic Parks

Picnic Park of Vilarinho de Souto

Parks/Nature Reserves

Peneda Gerês National Park, Biosphere Reserve, *Pan Parks*

Tourist Attractions

Banks of the Lima River Village of Ermelo Oranges from Ermelo Cistercian Monastery of Santa



Maria de Ermelo Touvedo Reservoir

Gastronomy and Wines

Cachena meat with rice and beans, "Cozido à Minhota" (boiled varieties of meat, potatoes, smoked sausages and kale), codfish à la Lavrador, "pica no chão" (chicken stew with vinegary blood), "rojões" (fried pork meat), "papas de sarrabulho" (a sort of porridge with shredded pork meat and blood), mountain kid. "Charutos d'ovos" (typical sweet with almonds) with oranges from Ermelo, honey cake and Vinho verde wine from Arcos de Valdevez.

Festivities and Events Festivities in honour of Nossa Senhora da Lapa, second weekend

of August Historic Reenactment of the Tournament of Valdevez, July Nossa Senhora da Peneda Pilgrimage, from the 1st until the 8th of September Nossa Senhora do Castelo Pilgrimage, Street Carpets, 40 days after Easter The 5.2 km Greenway of Ermelo is a path designed for cyclists. The main section, right next to the Mezio Mountain, runs northwest through several creeks and canals with fast streams. which feed the Touvedo reservoir. When getting close to Ermelo, the first signs of cultivation, small terraces. vineyards and olive trees begin to appear. The orange trees mark the way and, already in Ermelo, you can see it everywhere. In the village of Ermelo (4.6 km) it is well worth climbing up to

Location: Arcos de Valdevez Beginning: Ermelo Church, between the roman bridge over the Lapa creek and the Village of Ermelo End: In Negreirô after the Leisure Area of Vilarinho de Souto Length: 52,000 metres Access: Road M 530, Arcos de Valdevez - Ermelo GPS coordinates: Beginning: 41°51'23.2"N 8°17'09.2"W End: 41°49'40.1"N 8°18'56.4"W

the church which was classified as a national monument. The church was built on the same place of a Cistercian monastery from the 13th century. The old route to Soajo can be found by following the greenway until the end (4.8 km).

Bike Rental and Repair

RegraPower Zona Industrial de Armamar tel.: 254 858 319

Closest Health Centre/ Hospital

Unidade de Cuidados de Saúde Permanentes de Armamar Av. Dr. Oliveira Salazar 5110 Armamar tel.: 254 855 260

Fauna/Birdwatching

Water birds such as the wild duck and the heron. Different species of fishes.

Flora

A great amount of pine trees and chestnut trees can be found in the southern area of the municipality. In the northern area, facing the Douro, apart from the fig tree and the orange tree, there are dense woods where thousands of species of bushes and weeds grow: giant and creeping broom, trisha, sumac, strawberry tree, juniper, yellow gorse and garden sorrel. Aromatic plants such as rosemary, gorse, thyme, herb robert, lavender, and others, can also be spotted across the entire municipality.



Picnic Parks

Along the greenway there are three places with tables. Folgosa Leisure Park São Domingos Picnic Park, Fontelo Nossa Senhora da Graça Picnic Park, Cimbres Nossa Senhora da Piedade Picnic Park, Gogim - S. Martinho das Chãs

Tourist Attractions

S. Miguel's Mother Church (Igreja Matriz), Armamar Chapel and Viewpoint of São Domingos, Fontelo Chapel and Viewpoint of N. Senhora da Graça, Cimbres Roman Bridge in Santo Adrião Chapel of Nossa Senhora das Neves, Marmelal Viewpoint and Waterfalls of Misarela, Armamar Cunho Giant Stones, S. Cosmado Lumiares Historic Centre and



Temilobos Dam Chapel of N. Senhora dos Milagres, Contim Village of Goujoim

Gastronomy and Wines

Kid from Armamar with baked potatoes and oven rice, corncobs with pork seasoned with wine and garlic, corncobs with "moira" (Portuguese blood sausage), "torresmos" (pork dish with pork skin and fat), roast codfish with rye bread, broad bean with chorizo, Douro river fishes, fried yeast dough balls, yellow cake, olive oil biscuits, "folar" (Easter cake), traditional milk pudding, rice pudding, sweets baked with chestnut, traditional apple sweets and goat cheese. Douro wine (white and red), Port wine and sparkling wine.

Festivities and Events

Municipality Festivities in honour of Saint John (S. João), 24th of June Apple Fair - Armamar, 21st, 22nd and 23rd of October S. Gregório's Annual Fair - Santa Cruz, 12th of March Festivity in honour of São Domingos - Fontelo, 3rd, 4th and 5th of August

DOURO RIVER Greenway Folgosa Armamar



Location: Folgosa do Douro Beginning: Folgosa do Douro End: Folgosa do Douro Length: 900 metres Access: Avenida Marginal, N222 Road GPS coordinates: Beginning: N 41.090771 0 -7.405253 End: N 41.092569 0 -7.402022

This greenway extends parallel to the Douro River along the N222 road, thus allowing its users to enjoy pleasant strolls. Along the track, the whole landscape around has a typical Douro touch, particularly the Douro vinevards terraces of some of the most emblematic wine-producing estates of the region. Depending on the time of the year, this greenway has a unique colour which reflects

River and that can be contemplated from one of the three balconies in the route.

on the waters of the Douro



RIVERSIDE FRONT GREENWAY BARCELOS





Bike Rental and Repair

Gallus Tours Travessa das Pontes, nº61 Tamel S. Veríssimo tel.: 934 581 248 e-mail: geral@gallustours.com

Closest Health Centre/Hospital

Hospital de Barcelos, located within 500m Centro de Saúde, located within 750m

Fauna/Birdwatching

It is possible to find many species, from the small sparrow to the grey heron.

Flora

Riparian trees, typically found by the river, and autochthonous trees.

Picnic Parks City Park

Tourist Attractions

Barcelos Historic Centre Medieval Tower Palace of the Counts of Barcelos Pillory Cruzeiro do Galo (Rooster Wayside Cross) Medieval Bridge Igreja Matriz (Mother Church) Bom Jesus da Cruz Church Pottery Museum Gil Vicente Theatre Public Art Gallery

Gastronomy and Wines

Roast rooster à la Barcelos, "rojões" (fried pork meat), "pica no chão" (chicken stew with vinegary blood), roast kid, "Cozido à portuguesa" (boiled varieties of meat, potatoes, smoked sausages and kale), codfish, lamprey, octopus, "papas de sarrabulho" à la Barcelos (a sort of porridge with shredded pork meat and blood). Sweets typically sold in religious festivities, "laranjinhas" (sweet orange balls), "queijadinhas" (traditional pastry) and "sonhos" (fried sweet dumplings coated with cinnamon and sugar). Loureiro Vinho Verde wine made in the municipality.

Festivities and Events

Popular Carnival of Barcelos, February Feast of the Crosses (Festa das Cruzes), May Handicraft Exhibition, August Weekly Fair, Thursdays The Cávado River is a key element in the landscape of this city, with a tremendous inherent potential. The riverside front offers its visitors exceptional conditions to enjoy nature and to practice sports surrounded by nature. Located on the Cávado riverbank, this place boasts an astonishingly beautiful natural landscape: located right in the heart of the city, this is the ideal place to enjoy the environmental landscape.

Location: Riverside Front, Rua Doutor José António Peixoto Pereira Machado Beginning: Rua Rosa Ramalho End: Rua Rosa Ramalho Length: 1,260 metres GPS coordinates: Beginning: N 41.537778 0 -8.618333 End: N 41.537778 0 -8.618333

Bicycle Storage and Parking Locations The City Park has proper

infrastructures to park and store bicycles



Bike Rental and Repair

Gallus Tours Travessa das Pontes, nº61 Tamel S. Veríssimo tel.: 934 581 248 e-mail: geral@gallustours.com

Closest Health Centre/Hospital Hospital de Barcelos, located within 500m Centro de Saúde, located within

Fauna/Birdwatching

The City Park is endowed with thousands of autochthonous trees and bird species.

Flora

750m

An artificial lake can also be found in the City Park and it is possible to watch several species of interest

Picnic Parks In the City Park

Tourist Attractions

Barcelos Historic Centre

Medieval Tower Palace of the Counts of Barcelos Pillory



Cruzeiro do Galo (Rooster Wayside Cross) Medieval Bridge Igreja Matriz (Mother Church) Bom Jesus da Cruz Church Pottery Museum Gil Vicente Theatre Public Art Gallery

Gastronomy and Wines

Roast rooster à la Barcelos, "rojões" (fried pork meat), "pica no chão" (chicken stew with vinegary blood), roast kid, "Cozido à portuguesa" (boiled varieties of meat, potatoes, smoked sausages and kale), codfish, lamprey, octopus, "papas de sarrabulho" à la Barcelos (a sort of porridge with shredded pork meat and blood). Sweets typically sold in religious festivities, "laranjinhas" (sweet orange balls), "queijadinhas" (traditional pastry) and "sonhos" (fried sweet dumplings coated with cinnamon and sugar). Loureiro Vinho Verde wine made in the municipality.

Festivities and Events

Popular Carnival of Barcelos, February Feast of the Crosses, May Handicraft Exhibition, August Weekly Fair, Thursdays

The selected route allows visitors to enjoy an extraordinary experience in a green space perfectly framed in the urban centre of Barcelos. This route allows its users to explore the Barcelos City Park, spot several animal species, mainly the ones living in the artificial lake, as well as many autochthonous trees that add value to the the park's environmental heritage. The park also has fitness

equipment for work out, perfect for those who wish

CITY PARK GREENWAY BARCELOS



Location: City Park, Avenida Cândido da Cunha Beginning: Campo da República (where the Fair takes place) End: Campo da República (where the Fair takes place) Length: 1,100 metres Access: Campo da Feira GPS coordinates: Beginning: N 41.532778 0 -8.615278 End: N 41.532778 0 -8.615278

to complement their physical activity, as well as a tennis court, ideal for tennis lovers. The Barcelos City Park also has a children's park, full of attractions for the young.





BRAGA GREENWAY Braga



Bicycle Storage and Parking Locations It has 12 bike parking areas

Closest Health Centre/Hospital

Hospital de Braga Lugar das Sete Fontes 4710-243 Braga tel.: 253 027 000 e-mail: hbraga@hospitaldebraga.com.pt

Tourist Attractions

Sé de Braga (Braga's Cathedral) Chapel of S. Frutuoso de Montélios Monastery of São Martinho de Tibães Old School of the Cathedral Domus Idol Fountain (Fonte do Ídolo) Alto da Cividade Roman Thermal Spas

Gastronomy and Wines

Codfish à la Braga, "rojões" (fried pork meat) with "papas de sarrabulho" (a sort of porridge with shredded pork meat and blood), kid, duck rice à la Braga, Abade de Priscos pudding, Braga's "frigideiras" (special meat puff pastry), "toucinho-do-céu" (egg yolks and sugar traditional dessert), scallops, Christmas cake, sweets typically sold in religious festivities, Braga's "fidalguinhos" (typical biscuits) and dried biscuit Festivities and Events

Holy Week, Easter Week Roman Braga, week of May Saint John's Festival (São João), 24th of June This route can be found along the East river banks. It has two crossroads, a medium width of 2.5 metres and streetlights every 15 metres. It has ten bridges along the path and five drinking fountains. There is also a fitness area for warm up and stretching in the beginning and in the end of the greenway, as well as a public car park in the beginning. Location: Riverbanks between the Parishes of S. Vítor and Maximinos Beginning: Parish of S. Vítor, Complexo Desportivo da Rodovia (Sports Complex) End: Parish of Maximinos, Rua 5 de Outubro Length: 3,080 metres Access: East river banks GPS coordinates: Beginning: N 41.551425 O -8.405014 End: N 41.537681 O -8.432330

FERVENÇA CYCLE TRACK Braganca





Location: Circular, around the Polytechnic Institute of Bragança - right bank of the Fervença River Beginning: Anywhere End: Anywhere Length: 3,710 metres Access: City centre - University Campus GPS coordinates: Beginning: N 41.799370 0 -6.769080

End: N 41 799370 0 -6 769080

Two-meter width cycle track with a green bituminous lane. Both ways are separated by a white dashed border line and identified through horizontal signalling which is also painted in white on the pavement. The cycle track surrounds the University Campus of Santa Apolónia (Polytechnic Institute of Braganca) continuing across the Green Lane on the right bank of the Fervenca River until the Casa da Seda (House of Silk) and the Centro Ciência Viva (Live Science Centre).

Bicycle Storage and Parking Locations Bike parking location

Bike parking location

Bike Rental and Repair

B Bike Avenida das Forças Armadas, Lote 32/33 Loja 9 5300-440 Bragança tel.: 273 327 249 e-mail: geral@bbike.pt

Bike Morais Urbanização do Plantório Alameda Sta. Apolónia, nº35 - r/c 5300-253 Bragança tel.: 273 098 329 e-mail: bikemorais@gmail.com Abílio Santos Reis Rua 5 de Outubro, nº70 5300-112 Bragança tel.: 273 322 452 e-mail: abilioreis1944@gmail.com

Moto Tomé Rua do Loreto, 112-B 5300-189 Bragança tel.: 273 324 862 e-mail: moto_tome@hotmail.com

Motomorais (electric bikes only) Av. Sá Carneiro, nº111 5300-252 Bragança tel.: 273 300 130 e-mail: bike@bikemorais.com

Closest Health Centre/Hospital

Centro de Saúde de Bragança -Unidade de Saúde da Sé Rua Eng.º Adelino Amaro da Costa 5300-146 Bragança tel.: 273 302 420 e-mail: geral@csbraganca.min-saude.pt

Hospital - Unidade Local Saúde Nordeste Av. Abade de Baçal 5301-852 Bragança tel.: 273 310 800

Picnic Parks

Picnic Park of the Castle

Parks/Nature Reserves

Montesinho Natural Park

Tourist Attractions

Bragança Castle Citadel Castle Keep with Military Museum Santa Maria's Church Domus Municipalis Pillory Iberian Mask and Costume Museum S. Vicente's Church Abade de Baçal Museum Georges Dussaud Photography Centre Graça Morais Contemporary Art Centre

Gastronomy and Wines

"Butelo" with dried green bean pods (special smoked sausage from Trásos-Montes wrapped with pork bladder), kid à la Montesinho, "feijoada" (bean stew) à la Transmontana, trout in vinegar sauce, game dishes (partridge, boar, deer) and "enchidos" (typical Portuguese smoked sausages).

Festivities and Events

Nossa Senhora das Graças, from the 12th until the 22nd of August Nossa Senhora da Serra, from the 30th of August until the 8th of September Senhora da Ribeira, last Sunday of May Winter Festivities, 25th of December until the 6th of January

Accessibility for People with Reduced Mobility

The access to the cycle track is set for people with reduced mobility

Bicycle Storage and Parking Locations

Bike parking locations on the public road

Bike Rental and Repair

B Bike Avenida das Forças Armadas, Lote 32/33 Loja 9 5300-440 Bragança tel.: 273 327 249 e-mail: geral@bbike.pt

Bike Morais Urbanização do Plantório Alameda Sta. Apolónia, nº35 - r/c 5300-253 Bragança tel.: 273 098 329 e-mail: bikemorais@gmail.com

Abílio Santos Reis Rua 5 de Outubro, nº70 5300-112 Bragança tel.: 273 322 452 e-mail: abilioreis1944@gmail.com

Moto Tomé Rua do Loreto, nº112-B 5300-189 Bragança tel.: 273 324 862 e-mail: moto_tome@hotmail.com Motomorais (electric bikes only) Av. Sá Carneiro, nº111 5300-252 Bragança tel.: 273 300 130 e-mail: bike@bikemorais.com

Closest Health Centre/Hospital

Centro de Saúde de Bragança -Unidade de Saúde da Sé Rua Eng.º Adelino Amaro da Costa 5300-146 Bragança tel.: 273 302 420 e-mail: geral@csbraganca.min-saude.pt

Hospital - Unidade Local Saúde Nordeste Av. Abade de Baçal 5301-852 Bragança tel.: 273 310 800

Picnic Parks

Picnic Park of the Castle

Parks/Nature Reserves

Montesinho Natural Park

Tourist Attractions

Bragança Castle Citadel Castle Keep with Military Museum Santa Maria's Church *Domus Municipalis* Pillory Iberian Mask and Costume Museum S. Vicente's Church



Abade de Baçal Museum Georges Dussaud Photography Centre Graça Morais Contemporary Art Centre

Gastronomy and Wines

"Butelo" with dried green bean pods (special smoked sausage from Trás-os-Montes wrapped with pork bladder), kid à la Montesinho, "feijoada" (bean stew) à la Transmontana, trout in vinegar sauce, game dishes (partridge, boar, deer) and "enchidos" (typical Portuguese smoked sausages)

BRAGANÇA

FERVENÇA POLIS

CYCLE TRACK



Festivities and Events

Nossa Senhora das Graças, from the 12th until the 22nd of August Nossa Senhora da Serra, from the 30th of August until the 8th of September Senhora do Ribeiro, last Sunday of May Winter Festivities, 25th of December until the 6th of January The Fervenca Polis Cycle track is two metres wide and has a green bituminous lane. Both ways are separated by a white dashed border line and identified through horizontal signalling which is also painted in white on the pavement. The cycle track follows a parallel line along the Fervenca river, through the riparian gallery and garden areas. Along the track visitors can also find a fitness park and playground equipment.



Location: Bragança Beginning: IPB Cycle track (Flor da Ponte) End: Escadaria do Senhor da Piedade Length: 680 metres Access: City Centre GPS coordinates: Beginning: N 41.801046 0 -6.760534 End: N 41.804242 0 -6.757000

Bicycle Storage and Parking Locations There is a place for bike parking

Bike Rental and Repair

B Bike Avenida das Forças Armadas, Lote 32/33 Loja 9 5300-440 Bragança tel.: 273 327 249 e-mail: geral@bbike.pt

Bike Morais Urbanização do Plantório Alameda Sta. Apolónia, nº35 - r/c 5300-253 Bragança tel.: 273 098 329 e-mail: bikemorais@gmail.com

Abílio Santos Reis Rua 5 de Outubro, nº70 5300-112 Bragança tel.: 273 322 452 e-mail: abilioreis1944@gmail.com

Moto Tomé

Rua do Loreto, nº112B 5300-189 Bragança tel.: 273 324 862 e-mail: moto_tome@hotmail.com

Motomorais (electric bikes only) Av. Sá Carneiro, nº111 5300-252 Bragança tel.: 273 300 130 e-mail: bike@bikemorais.com Closest Health Centre/Hospital Centro de Saúde de Bragança -Unidade de Saúde da Sé Rua Eng.º Adelino Amaro da Costa 5300-146 Bragança tel.: 273 302 420 e-mail: geral@csbraganca.minsaude.pt

Hospital - Unidade Local Saúde Nordeste Av. Abade de Baçal 5301-852 Bragança tel.: 273 310 800

Parks/Nature Reserves

Montesinho Natural Park

Tourist Attractions

Memory Centre of the S. João de Deus Fort Monastery of the Avelãs Hill Fort Castle of Bragança Iberian Mask and Costume Museum Graça Morais Contemporary Art Centre Village of Rio de Onor Minor Basilic of Santo Cristo de Outeiro Senhora da Serra S. Bartolomeu's Viewpoint Cathedral of Nossa Senhora da Rainha

Gastronomy and Wines

"Butelo" with dried green bean pods (special smoked sausage from



Trás-os-Montes wrapped with pork bladder), kid à la Montesinho, "feijoada" (bean stew) à la Transmontana, trout in vinegar sauce, game dishes (partridge, boar, deer) and "enchidos" (typical Portuguese smoked sausages).

Festivities and Events

Nossa Senhora das Graças, from the 12th until the 22nd of August Nossa Senhora da Serra, from the 30th of August until the 8th of September Senhora da Ribeira, last Sunday of May

Winter Festivities, from the 25th of December until the 6th of January

Location: Old railway of the city of Bragança Beginning: Rotunda do Caçador (Roundabout) End: Bus Station surroundings Length: 1,710 metres Access: City Centre, Inner Ring of Bragança (Circular Interior) GPS coordinates: Beginning: N 41.807748 O -6.775403 End: N 41.812115 O -6.762179 **MÃE D' ÁGUA RAIL Trail** Bragança

The Mãe d'Áqua Cycle Track

railway. This wide red

hituminous lane, which

stretches for almost two

white dashed border line. The two-way cycle track is

also identified by white

route follows along

Braganca Inner Ring

continues along the

(Circular Interior) and it

pedestrian lane, which is

connected to the old Train

is located on the old Tua Line

kilometres, is separated by a

horizontal signalling painted on the pavement. The initial





nowadays). Since this is a route that crosses the residential area, it highlights a beautiful landscape blended with urban features. Simultaneously, it gives the cyclist the opportunity to admire the stunning natural scenery of the Montesinho Natural Park and the Nogueira Mountain.

Station (a bus station,



TÂMEGA LINE RAIL TRAIL CABECEIRAS DE BASTO



Location: Arco de Baúlhe Beginning: At kilometre 51.733, Vila do Arco de Baúlhe, Cabeceiras de Basto End: At kilometre 46.355, Vila Nune, municipality boundary of Cabeceiras de Basto Length: 5,160 metres Access: A7 Motorway Vila do Conde-Vila Pouca de Aguiar, exit number 12, Arco de Baúlhe, N 210 Road, next to the Museum of Terras de Basto GPS coordinates:

Beginning: N 41.451770 0 -7.958040 End: N 41.481695 0 -7.952883 Nowadays, the five kilometres of the old Tâmega railway in Cabeceiras de Basto are an excellent route for the pedestrians and the cyclotourists who like admiring the surrounding landscapes, villages, manor houses, the vinevard and the forest, which are unique in the Lower Tâmega Valley (Mulher Morta, Vila Nune, Arco de Baúlhe). Start or finish this track by admiring the tile panels from 1940 of Arco de Baúlhe Station, the «house of the drivers»: the pier for loading and unloading of merchandise, which is nowadays a space for temporary exhibitions, and delight yourself with the carriages used by Queen D. Amélia of Orleães and King D. Carlos, in 1907, among others.



Accessibility for People with Reduced Mobility Access to the rail trail

Closest Health Centre/Hospital Centro de Saúde de Cabeceiras de Basto Praça Acipreste Francisco Xavier Almeida Barreto, Refojos

4860-445 Cabeceiras de Basto tel.: 253 669 190

Fauna/Birdwatching

In Cabeceiras de Bastos, namely in the Vinha de Mouros Environmental Education Centre, in Refojos. The following species can be found: roe deer, deer, boar, fox, hare, rabbit, japanese cedar tree; deciduous: common oak, cork oak, red oak, chestnut tree, cherry tree, rowan or mountain ash, sycamore, cherry laurel; shrubs: holly, strawberry tree, mimosa, Iberian pear; and herbaceous/bushes: eagle fern, broom, gorse, rubus and heather.

Picnic Parks

Picnic Park of the Vinha de Mouros Environmental Education Centre Leisure Area of Oural Picnic Park, Abadim Moinhos de Rei Picnic Park, Abadim Víbora Picnic Park, Abadim Leisure Area of Cavez Picnic Park and River Beach Picnic Park Picnic Park of the Terras de Basto Museum, Arco de Baúlhe

Parks/Nature Reserves

rock dove, pheasant, red partridge,

dove, turtledove, quail and mallard.

jay, common wood pigeon, stock

In Moinhos de Rei, Abadim, in the

A wide range of flora species can

be found in Cabeceiras de Basto.

among the splendour of the

Cabreira Mountain and on the

banks of the Tâmega River, namely

resinous species such as: cluster

pine, scots pine, chamaeciparis,

pseudotsuga, white cedar, blue

atlas cedar, weymouth pine,

Wild Life Centre and Partridge

Hunting Post, in the Cabreira

Mountain.

Flora

Vinha de Mouros Environmental Education Centre, Refojos de Basto Partridge Hunting Post, Moinhos de Rei, Abadim

Tourist Attractions

Terras de Basto Museum and Railway Centre Arco de Baúlhe Monastery of S. Miguel de Refojos and Sacred Art Centre, Refojos Casa do Tempo (House of Time) and Historic Centre, Refojos Cabeceiras de Basto Equestrian Centre and Vinha de Mouros Environmental Education Centre, Refojos

Cabreira Mountain, Moinhos de Rei and Wild Life Centre, traditional villages, Veiga (Meadow) Casa da Lã (House of Whool), Bucos Cavez Bridge and Sport Fishing Track of Cavez, Cavez

Gastronomy and Wines

Roasted veal, codfish with baked potatoes, kale with beans, "rojões" à la Minho (fried pork meat), rice with beans and "pataniscas" (fried rolls with codfish and parsley), fried potatoes with olive oil mixed with onions and traditional sausages, octopus, steaks à la Vilão Vinho verde wine

Festivities and Events

Orelheira and Fumeiro Festivities (typical Portuguese smoked sausages), "fat Sunday" of Carnival Festivities in honour of Nossa Senhora dos Remédios, first weekend of September S. Bartolomeu de Cavez, 24th of August S. Miguel's Fair, from the 20th until the 30th of September

34 | NORTHERN PORTUGAL

Bicycle Storage and Parking Locations Camboas, next to the greenway

benches/boats Surrounding area of the Lagarteira Fort

Bike Rental

MinhAventura Apartado 100/ 4910-909 Caminha www.minhaventura.com

AACC - Armando Cerqueira Largo Dr. Ramos Pereira 4910-547 Vila Praia de Âncora tel.: 964 020 070/258 911753

Anchor Point - Surf House Av. Dr. Ramos Pereira 4910-547 Vila Praia de Âncora tel.: 965 286 195/965 226 360

Closest Health Centre/Hospital

Unidade de Saúde Familiar do Vale do Âncora Rua Miguel Bombarda 4910-524 Vila Praia de Âncora tel.: 258 959 070

Unidade de Cuidados de Saúde Personalizados de Caminha Rua Eng.º Luís Agostinho Pereira de Castro 4910-102 Caminha tel.: 258 719 300 Unidade Local de Saúde do Alto Minho



Parks/Nature Reserves

Site of Community Importance of the North Coast, Natura 2000 Network

Tourist Attractions

Lagarteira Fort Portinho de Pesca (Fishing port) Vila Praia de Âncora Beach Chapel of Senhora da Bonança

Gastronomy and Wines

Butterflied sea bass, stew à la pescador à la Tio Feito, octopus à la Portinho, lamprey rice, lamprey à la Bordalesa, hot stone shrimp, "sardinha de rabito ao alto" (sardines dish), fried sardines with flour and bread crumbs or "sardinha espalmada" (sardines dish).

Festivities and Events

Vila Praia in Bloom, first weekend of May Sea & Sardine Fest, second half of June Viagens à Terra Nova, last weekend of July Festivities in honour of Nossa Senhora da Bonança, second weekend of September The Camboas' Path Cycle track extends along the Campo do Castelo Avenue, in Vila Praia de Âncora, alwavs by the sea, providing a pleasant lane to go for a stroll and enjoy the sea breeze at the same time. The place is called Camboas because it is located close to the sea and the fishermen, as the "camboa" is a fishing equipment, built on the coast. In addition to being properly signalized and illuminated throughout the entire path, the route also has leisure

Location: Vila Praia de Âncora Beginning: Cruz Velha, next to the Camboas junction End: Portinho, next to the Lagarteira Fort Length: 883 metres Access: With crossings connected to the greenway, road: N13; railway: CP Minho Line, exit in Vila Praia de Âncora GPS coordinates: Beginning: 41°49'26.72"N 8°52'24.59"W End: 41°48'57.03"N 8°52'1.68"W

Flora

Hospital Particular de Viana do

Castelo (Private Hospital)

(Private Hospital)

Dune vegetation

Picnic Parks

surroundinas

Fauna/Birdwatching

plover and oystercatcher

Clipóvoa - Clínica de Cerveira

Grey plover, sanderling, Kentish

Campo do Castelo Picnic Park. in

the Portinho (Fishing port)

areas, with bike parking.



(Fishing port)

Minho Line

Âncora

8°52'1.68"W

8°51'34.20"W

Length: 802 metres

GPS coordinates:

End: 41°48'35.99"N

Beginning: 41°48'57.03"N

next to the viaduct under the

ÂNCORA RIVER MOUTH CYCLE TRACK CAMINHA



Location: Vila Praia de Âncora This cycle track is made of two distinct and united Beginning: Avenida Dr. Ramos segments, one located in Pereira, next to Portinho de Pesca front of Vila Praia de Âncora Beach and the other on the End: Avenida Dr. Ramos Pereira. Âncora River Mouth, providing an open route between the Lagarteira Fort and the Âncora River. Access: Road: N13; railway: CP The first section of the cycle Minho Line, exit in Vila Praia de track is reserved for cyclists, while the second section. which is part of Dr. Ramos Pereira Park, next to the Âncora River Mouth, is also used by pedestrians. It is perfect for those who wish to enjoy a nice walk by

the beach, right next to an urban area, with good accessibility and services.

Bicycle Storage and Parking Locations

Dr. Luís Ramos Pereira Park

Bike Rental

MinhAventura Apartado 100 4910-909 Caminha www.minhaventura.com

AACC - Armando Cerqueira Largo Dr. Ramos Pereira 4910-547 Vila Praia de Âncora tel.: 964 020 070/258 911 753

Anchor Point - Surf House Av. Dr. Ramos Pereira 4910-547 Vila Praia de Âncora tel.: 965 286 195/965 226 360

Closest Health Centre/Hospital

Unidade de Saúde Familiar do Vale do Âncora Rua Miguel Bombarda 4910-524 Vila Praia de Âncora tel.: 258 959 070

Unidade de Cuidados de Saúde Personalizados de Caminha Rua Eng.º Luís Agostinho Pereira de Castro 4910-102 Caminha tel.: 258 719 300

Unidade Local de Saúde do Alto Minho Hospital Particular de Viana do Castelo (Private Hospital) Hospital da Luz Clínica de Cerveira (Private Hospital)

Fauna/Birdwatching

Grey plover, sanderling, Kentish plover, snowy egret and mallard

Flora

Dune vegetation

Picnic Parks

Picnic Park of the Âncora River Mouth, Vila Praia de Âncora

Parks/Nature Reserves

Gelfa National Forest Site of Community Importance of the North Coast, Natura 2000 Network

Tourist Attractions

Lagarteira Fort Portinho de Pesca (Fishing port) Vila Praia de Âncora Beach Dr. Ramos Pereira Park Estuary of the Âncora River

Gastronomy and Wines

Butterflied sea bass, "carro de sapateira" (stuffed crab), stew à la pescador à la Tio Feito, octopus à la Portinho, lamprey rice, lamprey à la Bordalesa

Festivities and Events

Vila Praia in Bloom, first weekend of Mav Sea & Sardine Fest, second half of June Viagens à Terra Nova (Journeys to the New Land), last weekend of July Festivities in honour of Nossa Senhora da Bonança, second weekend of September



Accessibility for People with Reduced Mobility Bar do rio (bar/café)

Bicycle Storage and Parking Locations

There are quite a few bicycle storage and parking locations along the track.

Bike Rental and Repair

MinhAventura Apartado 100 / 4910-909 Caminha www.minhaventura.com

Closest Health Centre/Hospital

Unidade de Cuidados de Saúde Personalizados de Caminha Rua Eng.º Luís Agostinho Pereira de Castro / 4910-102 Caminha tel.: 258 719 300

Unidade de Saúde Familiar do Vale do Âncora Rua Miquel Bombarda



4910-524 Vila Praia de Âncora Flora

Unidade Local de Saúde do Alto Minho Hospital Particular de Viana do Castelo (Private Hospital) Hospital da Luz Clínica de Cerveira (Private Hospital)

Fauna/Birdwatching

tel.: 258 959 070

Great cormorant, snowy egret, grev heron, ovstercatcher, Eurasian curlew, whimbrel, common sandpiper, ruddy turnstone, blackheaded gull, yellow-legged gull, sandwich tern, kingfisher and mallard.

Riparian vegetation

Picnic Parks Lanhelas Picnic Park

Parks/Nature Reserves

Special Protection Area of the Minho and Coura Estuaries, Natura 2000 Network / Site of Community Importance of the North Coast, Natura 2000 Network.

Tourist Attractions

Laje das Fogaças (Cave paintings) Independence Wayside Cross Parish Church Recreational River Areas of Lanhelas Fauna and Flora Birdwatching Areas

MINHO RIVER GREENWAY LANHELAS CAMINHA



Location: Lanhelas Beginning: Boundary of the municipality of Caminha with Vila Nova de Cerveira End: Next to the "Bar do Rio" har in Lanhelas Length: 1.200 metres approximately Access: N13 Road that will soon connect to the Vila Nova de Cerveira greenway, northwards GPS coordinates: Beginning: 41°54'56.8"N 8°46'55.4"W End: 41°54'38.6"N 8°47'35.7"W

Gastronomy and Wines

Fried sole à la Lanhelas, butterflied sea bass, "carro de sapateira" (stuffed crab), stew à la pescador à la Tio Feito, lamprey rice, lamprey à la Bordalesa, sea octopus, kid à la Arga Mountain.

Festivities and Events

Senhor da Saúde and Santa Rita de Cássia Festivity - Plaice Fest, first weekend of September Vilar de Mouros Festival, August Medieval Fair, second half of June Grand Trail of the Arga Mountain. end of September, beginning of October

Built for pedestrians and cyclists, this greenway connects the municipality of Caminha to Vila Nova de Cerveira. This greenway begins in the northern limit of the municipality of Caminha and continues along the Minho River, where visitors can observe a great diversity of local fauna and flora, in addition to the signs of human occupation, since this route crosses agricultural areas. The track ends on the river road, in Lanhelas. where visitors can admire

the traditional vessels of the Minho river, known as "carochos". Given its location, this route combines sport and leisure in a natural environment that complements the surrounding landscape. Here visitors can find a perfectly organized space, with a picnic park, chill-out areas and an astonishing natural setting. This is the ideal place to go for a nice stroll or to simply relax.



Accessibility for People with Reduced Mobility Support bars

Bicycle Storage and Parking Locations

There are quite a few bicycle storage and parking locations along the track.

Bike Rental and Repair

MinhAventura Apartado 100 4910-909 Caminha www.minhaventura.com

Closest Health Centre/Hospital

Unidade de Cuidados de Saúde Personalizados de Caminha Rua Eng.º Luís Agostinho Pereira de Castro 4910-102 Caminha tel : 258 719 300 Âncora Rua Miguel Bombarda 4910-524 Vila Praia de Âncora tel.: 258 959 070 Unidade Local de Saúde do Alto

Unidade de Saúde Familiar do Vale do

Minho Hospital Particular de Viana do Castelo (Private Hospital) Hospital da Luz Clínica de Cerveira (Private Hospital)

Fauna/Birdwatching

Great cormorant, snowy egret, grey heron, oystercatcher, Eurasian curlew, whimbrel, common sandpiper, ruddy turnstone, blackheaded gull, yellow-legged gull, sandwich tern, kingfisher and mallard.

Flora

Riparian Vegetation



Picnic Parks

Seixas Pier Picnic Park

Parks/Nature Reserves

Special Protection Area of the Minho and Coura Estuaries, Natura 2000 Network Site of Community Importance of the North Coast, Natura 2000 Network

Tourist Attractions

S. Bento's Chapel Parish Church House "Ventura Terra" Recreational River Area of Seixas Fauna and Flora Birdwatching Area

Gastronomy and Wines

Lamprey rice, lamprey à la Bordalesa, elvers, kid à la Arga Mountain, shad, small sea bass, dried "mujo" (white fish), fried sole and fish stew.

Festivities and Events

São Bento de Seixas Pilgrimage, 11th of July River Fest in Seixas, August Vilar de Mouros Music Festival, August

MINHO RIVER Greenway Seixas Caminha



Location: Seixas and Lanhelas Beginning: Lanhelas, next to the railway station End: Seixas, next to S. Bento pier Length: 2 km approximately Access: Road N13 GPS coordinates: Beginning: 41°54'25.25"N 8°47'45.41"W End: 41°53'50.91"N 8°49'9.66"W

The greenway for pedestrians and cyclists connects the parishes of Seixas and Lanhelas along the bank of the Minho river. It begins next to the railway station of Lanhelas, following the Minho river, where a huge diversity of riparian vegetation species can be found. It then enters the urban agglomeration of Seixas, where several buildings of high architectural value can be seen. Next to S. Bento pier, you can enjoy a spectacular view of the Minho river estuary.

Given its location, it's a route that allows visitors to be closer to nature and the local architectural heritage.





SARGACEIRO'S PATH Greenway Caminha



Beginning: Southern Part of the Moledo agglomerate End: Northern Part of Vila Praia de Áncora, by the Camboas junction Length: 1,700 metres Access: A28 Motorway, Moledo exit; road: N13; railway: CP Minho Line, Moledo stop GPS coordinates: Beginning: 41°50'21.46"N 8°52'19.99"W End: 41°49'30.07"N 8°52'20.80"W

Location: Moledo, Vila Praia de

Âncora

Bike Rental

MinhAventura Apartado 100 / 4910-909 Caminha www.minhaventura.com

Closest Health Centre/Hospital

Unidade de Cuidados de Saúde Personalizados de Caminha Rua Eng.º Luís Agostinho Pereira de Castro 4910-102 Caminha tel.: 258 719 300

Unidade de Saúde Familiar do Vale do Âncora Rua Miguel Bombarda 4910-524 Vila Praia de Âncora tel.: 258 959 070 Unidade Local de Saúde do Alto Minho Hospital Particular de Viana do Castelo (Private Hospital) Hospital da Luz Clínica de Cerveira (Private Hospital)

Parks/Nature Reserves

Site of Community Importance of the North Coast, Natura 2000 Network

Tourist Attractions

Santo Isidoro's Chapel Moledo Beach Moorish Bell Viewpoint

Gastronomy and Wines

Butterflied sea bass, "carro de sapateira" (stuffed crab), stew à la pescador à la Tio Feito, lamprey rice, lamprey à la Bordalesa, sea octopus, kid à la Arga Mountain and hot stone shrimp.

Festivities and Events

SonicBlast, second weekend of August Senhora de Ao Pé da Cruz Festivity, first weekend of August Medieval Fair, second half of June *Artbeerfest*, July The Sargaceiro's Path is part of the Atlantic's Greenway and it connects the parishes of Moledo and Vila Praia de Âncora. The name given to this route is a tribute to the "sargaceiro", a very traditional figure of the region, associated with the harvesting of the sargassum, which is used by the population to the make the animals' bed and fertilizing the agricultural fields. The route is used by pedestrians and bicycles and is identified with vertical signalling and enclosed by

the road. The route is completely illuminated by street lights. Day or night, the sea will follow you along the track and when the sun sets, you will have the opportunity to admire one of the most spectacular sunsets ever seen.



Bicycle Storage and Parking Locations Mouth of the Minho River

Bike Rental

MinhAventura Apartado 100 / 4910-909 Caminha www.minhaventura.com

Closest Health Centre/Hospital

Unidade de Cuidados de Saúde Personalizados de Caminha Rua Eng.º Luís Agostinho Pereira de Castro 4910-102 Caminha tel.: 258 719 300

Unidade de Saúde Familiar do Vale do Âncora Rua Miquel Bombarda 4910-524 Vila Praia de Âncora tel.: 258 959 070

Flora

Cluster pine, Portuguese crowberry and dune vegetation

Hospital Particular de Viana do

Otter, Pyrenean desman, shad,

salmon, sea lamprey, twaite shad,

common teal, mallard, tufted duck,

dunlin. red knot. Eurasian curlew.

whimbrel, purple heron, western

Kentish plover, grey heron, snowy

marsh harrier, western osprev.

egret and oystercatcher

Hospital da Luz Clínica de Cerveira

Castelo (Private Hospital)

(Private Hospital)

Fauna/Birdwatching



Unidade Local de Saúde do Alto Minho Picnic Parks Camarido National Forest Picnic Park

Parks/Nature Reserves

Camarido National Forest Special Protection Area of the Minho and Coura Estuaries, Natura 2000 Network Site of Community Importance of the North Coast, Natura 2000 Network Site of Community Importance of the Minho River, Natura 2000 Network

Tourist Attractions

Camarido National Forest Minho's Mouth Beach Ínsua Fort

Fraga Viewpoint Boa Vista Viewpoint Fortification of Vila de Caminha

Gastronomy and Wines

Butterflied sea bass, "carro de sapateira" (stuffed crab), stew à la pescador à la Tio Feito, lamprev rice, lamprey à la Bordalesa, sea octopus and kid à la Arga Mountain.

Festivities and Events

Vilar de Mouros Music Festival. Auaust Artbeerfest, July S. João D'Arga Pilgrimage, from the 28th until the 29th of August Arga Mountain Grand Trail, end of September, beginning of October

MINHO'S MOUTH **BEACH GREENWAY** CAMINHA



It is a small river path along the bank of the Minho river mouth and the edge of the Camarido National Forest. Strolling along a wooden walkway, you can observe the richness of the bird fauna in the estuary of the Minho river, feel the smell of fresh earth and admire rare species such as the Portuguese Crowberry in the Camarido National Forest. From there you can see the Santa Tecla Mountain in A Guarda, Spain. The beauty of the landscape full of contrast in colours and

Forest Beginning: next to the N13 road End: next to the river beach of the Minho estuary Length: 1,020 metres Access: Road: N13; railway: CP Minho line. Caminha stop (railroad stop of Senhora da Agonia. Caminha) GPS coordinates: Beginning: 41°51'57.05"N 8°51'1.28"W End: 41°52'2.32"N 8°51'39.19"W

Location: Camarido National

most wonderful sunset. This route is illuminated and complemented with benches and drinking fountains that vou can easily and safely use.

scents culminates in the

Location: Moledo Beginning: Moledo - Moledo Beach, next to the "Ribeira das Preces" End: Moledo, next to Santo Isidoro's Chapel, in the outskirts of Vila Praia de Âncora Length: 2.13 Km approximately Access: A28 Motorway, exit Moledo; road: Road N13; railway: CP Minho Line, Moledo stop GPS coordinates: Beginning: 41°50'47.3"N

End: 41°49'47.2"N 8°52'28.9"W

8°51'59.2"W



SANTO ISIDORO

GREENWAY

CAMINHA

The greenway for pedestrians and cyclists connects the parishes of Moledo and Vila Praia de Âncora along the coast. It begins south of the Moledo main urban cluster. where a great diversity of dune flora species can be found. It stretches across the rocky coast, widely exposed to the sea breeze and where particular types of vegetation grow sheltered by small cracks in the rocks. This greenway offers an excellent view to the Santa Tecla Mountain and the

Moledo Beach at your feet. This is also the perfect route for long walks by the sea in the late afternoon, with the sunset as background. Given its location, it's a route that offers visitors a close contact with nature.



Bike Rental

MinhAventura Apartado 100 4910-909 Caminha www.minhaventura.com

Closest Health Centre/Hospital Unidade de Cuidados de Saúde Personalizados de Caminha Rua Eng.º Luís Agostinho Pereira de Castro 4910-102 Caminha tel.: 258 719 300

Unidade de Saúde Familiar do Vale do Âncora Rua Miguel Bombarda 4910-524 Vila Praia de Âncora tel.: 258 959 070

Unidade Local de Saúde do Alto Minho Hospital Particular de Viana do Castelo (Private Hospital) Hospital da Luz Clínica de Cerveira (Private Hospital)

Parks/Nature Reserves

Site of Community Importance of the North Coast, Natura 2000 Network

Fauna/Birdwatching

Yellow-legged gull, great cormorant, Kentish plover and oystercatcher



Flora Dune vegetation

Tourist Attractions

Santo Isidoro's Chapel Moledo Beach Moorish's Bell Viewpoint Camarido National Forest

Gastronomy and Wines

Butterflied sea bass, "carro de sapateira" (stuffed crab), stew à la pescador à la Tio Feito, lamprey rice, lamprey à la Bordalesa, sea octopus, kid à la Arga Mountain and hot stone shrimp.

Festivities and Events

SonicBlast, second weekend of August Senhora de Ao Pé da Cruz Festivity, first weekend of August Medieval Fair, second half of June Artbeerfest, July

CRISTELO Greenway Caminha







Location: Cristelo Beginning: Northern part next to the level crossing of Cristelo End: Southern part of Cristelo until the "Alminhas" (shrine) Length: 1,500 metres Access: Road: N13; railway: CP Minho Line, Caminha stop GPS coordinates: Beginning: 41°51′46.89″N 8°50′58.73″W End: 41°51′14.32″N 8°51′29.83″W

Cristelo Greenway connects Caminha to Moledo and is an ideal place to enjoy peaceful walks next to the Camarido National Forest. Outside summer time, this greenway can also be the best choice when going for a stroll, since it is protected from the sea and the pine forest is the best shield against stronger winds. On sunny days, you can enjoy the picnic park and spend the day in complete harmony with nature.

Bike Rental

MinhAventura Apartado 100 / 4910-909 Caminha www.minhaventura.com

Closest Health Centre/Hospital

Unidade de Cuidados de Saúde Personalizados de Caminha Rua Eng.º Luís Agostinho Pereira de Castro 4910-102 Caminha tel.: 258 719 300

Unidade de Saúde Familiar do Vale do Âncora Rua Miguel Bombarda 4910-524 Vila Praia de Âncora tel.: 258 959 070

Unidade Local de Saúde do Alto Minho Hospital Particular de Viana do

Castelo (Private Hospital) Hospital da Luz Clínica de Cerveira (Private Hospital)

Flora

Pinus pinaster

Picnic Parks

Cristelo Picnic Park Camarido National Forest Picnic Park

Parks/Nature Reserves

Camarido National Forest Special Protection Area of the Minho and Coura Estuaries, Natura 2000 Network Site of Community Importance of the North Coast, Natura 2000 Network Site of Community Importance of the Minho River, Natura 2000 Network

Tourist Attractions

Camarido National Forest Viewpoint of Santo Antão Mountain Fraga Viewpoint Moledo Beach Minho's Mouth Beach

Gastronomy and Wines

Butterflied sea bass, "carro de sapateira" (stuffed crab), stew à la pescador à la Tio Feito, octopus à la Portinho, lamprey rice, lamprey à la Bordalesa, sea octopus, fried sole, kid à la Arga Mountain and hot stone shrimp.

Festivities and Events

Vilar de Mouros Music Festival, August Medieval Fair, second half of June *Artbeerfest*, July Arga Mountain Grand Trail, end of September, beginning of October



VILA DE SOBRADO CYCLE TRACK CASTELO DE PAIVA



Bike Rental and Repair Montenegro & Reis Rua da Boavista, nº39 4550-117 Castelo de Paiva tel.: 255 689 667

Closest Health Centre/Hospital Centro de Saúde de Castelo de Paiva tel.: 255 690 280

Fauna/Birdwatching

Blackbirds, cuckoos, sparrows, hedgehogs and butterflies

Flora

Cork oaks and small sized trees. Many bushes and garden plants Fragrant species: peppermint, melissa, rosemary and St. John's wart

Picnic Parks Quinta do Pinheiro Picnic Park

Parks/Nature Reserves Quinta do Pinheiro Urban Park

Tourist Attractions

Sobrado Funerary monument Sobrado Fountain Mother Church of Sobrado Castelo de Paiva Historic Centre

Gastronomy and Wines

Roasted veal, lamb and kid, "Cozido à portuguesa" (boiled varieties of meat, potatoes, smoked sausages and kale),

steaks with onion and onion sauce, "pataniscas" (fried rolls with codfish and parsley), lamprey, "sopa seca" (typical dessert), French toast, "melindres" (typical sweet) and sponge cake Vinho Verde wine from Castelo de Paiva.

Festivities and Events

St. John's Festivities (São João) and "People's Marches", 23rd and 24th of June Vinho Verde, Farmer, Gastronomy and Handicrafts Fair, first weekend of July 19th century Fair, October Gerações Festival, July You can take a short bike ride along Vila de Sobrado Cycle Track, passing through the Quinta do Pinheiro Urban Park where you can admire the green spaces, enjoy its leisure facilities and spend relaxing moments in perfect balance with nature. Location: Castelo de Paiva Beginning: Rua Emídio Navarro End: Rua D. José de Arrochela Length: 1,150 metres Access: Fair's car park GPS coordinates: Beginning: N 41.04 0 -8.274 End: N 41.045 0 -8.273

Bicycle Storage and Parking Locations

Celorico de Basto Station Rua Dr. Ernesto Faria Leal, nº64 4890-212 Celorico de Basto tel.: 255 323 340 e-mail: geral@qualidadebasto.pt www.qualidadebasto.pt

Bike Rental and Repair

Celorico de Basto Station Rua Dr. Ernesto Faria Leal, nº64 4890-212 Celorico de Basto tel.: 255 323 340 e-mail: geral@qualidadebasto.pt www.gualidadebasto.pt

Celobike

Edifício Galeria Nova, r/c - Loja l Rua Dr. Baltazar Rebelo de Sousa, nº377 4890-377 Celorico de Basto tel.: 255 322 080, 962 323 660 e-mail: celobike@hotmail.com www.celobike.pt

Closest Health Centre/Hospital

Centro de Saúde de Celorico de Basto (next to Celorico de Basto Station) Avenida João Pinto Ribeiro, nº252

4890-221 Celorico de Basto tel.: 255 320 220

Extensão de Saúde de Fermil -Centro Saúde de Celorico de Basto Lugar de Fermil, Veade 4890-568 Celorico de Basto tel.: 255 361 244

Hospital de Amarante Quinta da Lama 4600-758 Telões, Amarante tel.: 255 410 500

Fauna/Birdwatching

Hedgehog, bat, wild rabbit, fox, beech marten, otter, boar, Bird fauna: goshawk, round-winged eagle, Montagu's harrier, Bonelli's eagle, wren, serin, Eurasian blue tit, owl, lark, cuckoo, jay, grey heron, carrion crow, kingfisher, blackbird, little owl, sparrow, mallard, common magpie, European green woodpecker, great spotted woodpecker, linnet, goldfinch, European robin, wood pigeon, hoopoe, turtle dove. Eurasian collared dove, nightingale, chaffinch, mistle thrush, sardinian warbler, wood nuthatch, shorttoed treecreeper. European greenfinch, common waxbill, cirl bunting, starling and spotless starling, crow.

Flora

Deciduous Quercus robur (hydrophilic and thermophilic variant), quercus pyrenaica and quercus rubra, cork-oak forest, poplar forest, platanus hybrida, castana sativa (sweet chestnut trees and wild chestnut trees), pinus pinaster, eucalyptus globulus, arbutus trees, formations of acacia dealbata and acacia melanoxylon, gorse tree forests of pterospartum tridentatum and riparian habitats (alder tree forests, willow tree forests and ash tree forests).

Picnic Parks

Fiães (Codessoso) Picnic Park with swimming pool, locker rooms and sports complex Canedo de Basto Picnic Park, next to the Tâmega river Viso Picnic Park, next to the Viewpoint and the Chapel of Viso Ourilhe Picnic Park Rego Picnic Park, next to the river beach

Parks/Nature Reserves

Freixieiro Urban Park

Tourist Attractions

Celorico de Basto Campsite Freixieiro Urban Park, Windmills and traditional mills moderated by water Prof. Doutor Marcelo Rebelo de Sousa Public Library Celorico de Basto Station Matamá Bridge Veade Church and Ribas Church "Quinta do Prado" estate, Manor House and Camellia Gardens Windmill Circuit of Argontim, Rego Arnoia Castle, National Monument



Gastronomy and Wines

"Pica no chão" (chicken stew with vinegary blood), roast kid, "Cozido à portuguesa" (boiled varieties of meat, potatoes, smoked sausages and kale), codfish, roast veal, "feijoada" (bean stew), smoked ham and "salpicão" (typical Portuguese smoked sausages) Sponge cake and typical desserts (cavacas, rosquilhos and galhofas). Vinho Verde wine.

Festivities and Events

Municipality Festivities in honour of São Tiago, 25th and 26th of June Camellia Fest, March Handicraft Fair, August Santa Catarina's Fair, 25th and 26th of November

TÂMEGA LINE RAIL TRAIL CELORICO DE BASTO



Built in the deactivated railway, this rail trail can be used by pedestrians and cvclists. It is a smooth and accessible path for everyone. with a slight slope. Celorico de Basto Station is the central space of this Rail trail which is located right in the heart of the urban centre, where you can visit an interpretative centre and learn more about the history of the Tâmega line. Here vou can buy local products in sales booths and find accommodation in the building or in the hostel. You can also rent a bike and go for a ride along the route; afterwards, change out of vour clothes and eniov a relaxing bath at the end of the day. North of Celorico,

Location: Situated in the deactivated Tâmega Line, on the track between Amarante and Arco de Baúlhe, half way down the right riverbank of the Tâmega river Beginning: Amarante Station, municipality of Amarante End: Arco de Baúlhe Station, municipality of Cabeceiras de Basto Length: 39,100 metres in total, of which 24,200 metres are located in Celorico de Basto, 9,600 metres in Amarante and 5.300 metres in Celorico de Basto

Access: Through the A4 Motorway until the N210 road, heading toward Celorico de Basto. On A7 Motorway, exit in Fafe, take the N206 road or at the exit Arco de Baúlhe, take the N210 road, heading toward Celorico de Basto

GPS coordinates:

Beginning: 41°16'22.89"N 8°5'0.86"W End: 41°28'54.00"N 7°57'10.40"W

the Rail trail stretches across 17 km until Arco de Baúlhe Station. South of Celorico, the track is about 22 km long until Amarante Station.

54 | NORTHERN PORTUGAL

TÂMEGA Riverbanks cycle Track Chaves







Location: Chaves Beginning: Ponte da Galinheira End: Ponte da Galinheira Length: 7,000 metres Access: Banks of the Tâmega River GPS coordinates: Beginning: N 41.753706 0 -7.457973 End: N 41.753706 0 -7.457973

Having been requalified, the banks of the Tâmega River make up the City of Chaves Urban Park, a green space perfect for walking or riding a bike. It also includes several children's parks and sport parks (suitable for beach football, skateboard and trial) and other lively leisure spaces, where water and vegatation are everywhere.



Picnic Parks

Swimming pool and Leisure Complex of Rebentão.

Closest Health Centre/Hospital

Hospital Distrital de Chaves Av. Dr. Francisco Sá Carneiro 5400-249 Chaves tel.: 276 300 900 e-mail: hchaves@hchaves.min-saude.pt

Tourist Attractions

Chaves Thermal Spa Tabolado Public Garden Roman Stones Roman Bridge Green areas, Dams and Bridges

Gastronomy and Wines

Smoked ham, pastry of Chaves, "Folar de Carne" (typical Easter cake with smoked meat), kid, veal and bísaro pork.

Festivities and Events

Feira dos Santos (All Saints Fair), 30th and 31st of October, 1st of November Feira dos Sabores, 1st weekend of February, Easter, 1st weekend of August Mountain Bike Duathlon, May Dried Ham Route Marathon in Mountain Bike, September

Accessibility for People with Reduced Mobility

The Tâmega river Greenway has many accesses for people with reduced mobility.

Bike Rental and Repair

Barbike Rua do Valongo, nº32 / 5400 Chaves tel.: 934 387 129 e-mail: i.ribeiro10@hotmail.com

Run & Bike Rua D. Afonso III, nº 50 5400-027 Chaves tel.: 276 325 446 e-mail: runebike@gmail.com runnbike.net/bike

Street Bikes Avenida da Cocanha, nº38 - Loja 3 5400-674 Chaves tel.: 276 334 254 e-mail: ficabikecarlos@hotmail.com

Tourist Office of Verín (Rental) Rua Irmáns La Salle 32600 Verín – Ourense (Spain) tel.: +34 988 411 614 e-mail: turismo@verin.net

Closest Health Centre/Hospital

Unidade Hospital de Chaves Av. Dr. Francisco Sá Carneiro 5400-249 Chaves tel.: 276 300 900 e-mail: hchaves@hchaves.min-saude.pt Centro de Saúde de Chaves I Grupo ARS Norte, Administração Regional de Saúde do Norte Campo da Feira 5400-159 Chaves tel.: 276 332 152

Centro de Saúde de Chaves II Grupo ARS Norte, Administração Regional de Saúde do Norte Fonte do Leite, Apartado 209 5400-261 Chaves tel.: 276.301 920

Fauna/Birdwatching

This river landscape, which blends in with the agriculture fields, is definitely a haven for birds. The migratory birds, such as the grey heron and the cormorant arrive in winter. Some species remain during the entire year, which is the case of the black-winged kite, the ortolan bunting or the kingfisher. The Tâmega is also a sanctuary for the white stork and the montague's harrier. In its waters, we can find the otter, the Pyrenean desman and fishes such as the rainbow trout or the boque. Three tracks for birdwatching lovers were connected to Tâmega Greenway: the Tamaguelos-Mourazos, Raia and Lagoons of Chaves birdwatching routes.

Flora

The Tâmega's riparian ecosystem is the reason behind its enormously rich biodiversity. On its riverbanks we can find alders, ash trees, willows, oaks and chestnut trees. Between the trees visitors can find the daffodil and the cardoon; the *typha domingensis* and the reed can be found in the lake areas.

Picnic Parks

Picnic Parks along the Dam of Chaves Greenway (Chaves) Tamaguelos Park (Verín) Pazos (Verín) In the surroundings: Swimming pool and Leisure Complex of Rebentão Nossa Senhora da Aparecida - Calvão Nossa Senhora da Aparecida -Sanjurge

Parks/Nature Reserves

"Tâmega River" Special Protected Areas of Natural Values (SPANV) -Natura 2000 Network (Spain)

Tourist Attractions

Chaves Thermal Spa Area, Thermal Spas, Public Garden and Tabolado Garden; Roman Bridge, Roman Thermal Spa, Castle and other fortifications and classified buildings, Historic Centre Building Complex, Nadir Afonso Contemporary Art, Museum, Chaves Museum; Green areas, Dams and Bridges, Birdwatching Routes, Bosque do Prazer, River Deck of Pazos, Monterrei Castle

Gastronomy and Wines

The cuisine of Chaves and Verín (Eurocity) is characterized by excellent meats (veal, kid and bísaro pork), and exceptional potatoes and vegetables from the fertile lands.

The famous smoked ham from Chaves, widespread since 1910, is worth mentioning, as well as the "folar" (Easter cake) with or without meat, the tender and crispy puff pastry of Chaves stuffed with veal stew, which has been produced for more than 150 years, and the corncobs accompanied with the best "enchidos" (typical Portuguese smoked sausages) of the region. In Verín, we can enjoy some tapas, namely the octopus à la Gallaecian, accompanied by Monterrei wines.

Festivities and Events

Feira dos Santos (All Saints Fair), 30th and 31st of October, 1st of November Feira dos Sabores, 1st weekend of February, Easter, 1st weekend of August Roman Market - People's Fest, 3rd weekend of August Verín's Carnival, January-March TÂMEGA RIVER Greenway Chaves/Verín



The Tâmega river Greenway connects the municipalities of Chaves and Verín along the valley where the river flows. Cyclists and pedestrians can both use this smooth greenway, which covers approximately 30 km, without exerting themselves too much. Along this path. you can discover places with a high landscape value, observe the day-to-day local agricultural work, admire the biodiversity associated with the river's ecosystem, and visit a few small towns that have borne witness to the cross-border relation that has marked the lives of the people of this region.



Location: Between the cities of Chaves and Verín (Spain), along the Tâmega River Beginning: Chaves (Alameda do Tabolado) End: Verín (River Beach) Length: 30 km (Distance between the Chaves Roman Bridge and the Verín Wooden Bridge) Access: Alameda do Tabolado (Chaves); Galinheira (Chaves); Veiga de Chaves - N103-5 road (Chaves); Vila Verde da Raia (Chaves) Chaves Dam (Border Chaves-Verín) Tamaguelos (Verín); Pazos (Verín); River Beach (Verín) GPS coordinates: Beginning: N 41.736403 0 -7.471551

CITY PARK GREENWAY ESPINHO







Location: City Park Beginning: City Park End: City Park Length: A medium level track with 2,100 metres and two easy level tracks with 1 000 metres each Access: A29/A 41/A1 Motorways, Nave Polivalente GPS coordinates: Beginning: N 40.997789 0 -8.620942 End: N 40.997789 0 -8.620942 Nowadays, the Espinho City Park, designed by landscape architect Sidónio Pardal occupies 2.5 hectares of the 44 hectares of the existent forest The City Park Greenway is a pleasant leisure place for anyone to enjoy. Three paths, built in the forest area, are ready to be used: one of medium difficulty and two of low difficulty. **Bike Rental and Repair** Feel Bike Rua 21, nº236 4500-267 Espinho tel.: 960 450 881

José de Oliveira Guimarães Rua 19 4500-814 Espinho tel.: 227 341 239

Espinho Duas Rodas – E2R Rua 62, nº552 4500-365 Espinho Closest Health Centre/Hospital Centro de Saúde de Espinho Rua 37, nº700 4500-330 Espinho tel.: 227 334 020

Fauna/Birdwatching Paramos Lagoon

Picnic Parks

João de Deus Park, Espinho Lomba Grout, Guetim

Parks/Nature Reserves

City Park João de Deus Park Paramos Lagoon

Tourist Attractions

Multimedia Centre Marine Resort, Thalassotherapy Centre and Atlantic Solarium Swimming pool with sea water Casino Traditional trade, commercial area (between 19th street and 33th street) Local Museum Oporto Golf Club Equestrian Centre Aeroclub Paramos Lagoon

Gastronomy and Wines Fish and seafood; shrimp from Espinho

Festivities and Events

International Meeting of Live Statues, June Espinho Surf Destination, June Oito20e4 Festival – A Street Festival, July and August City Festivities - Nossa Senhora da Aiuda, September

Bike Rental and Repair

Feel Bike Rua 21, nº236 4500-267 Espinho tel.: 960 450 881

José de Oliveira Guimarães Rua 19 4500-814 Espinho tel.: 227 341 239

Espinho Duas Rodas - E2R Rua 62, nº552 4500-365 Espinho

Closest Health Centre/Hospital

Centro de Saúde de Espinho Rua 37, nº 700 4500-330 Espinho tel.: 227 334 020

Fauna/Birdwatching

Paramos Lagoon

Picnic Parks

João de Deus Park, Espinho Lomba Cave, Guetim

Parks/Nature Reserves

City Park João de Deus Park Paramos Lagoon

Tourist Attractions

Multimedia Centre Marine Resort, Thalassotherapy Centre and Atlantic Solarium



Seawater swimming pool Casino Traditional trade, commercial area (between 19th street and 33th street) Local Museum Oporto Golf Club Equestrian Centre Aeroclub Paramos Lagoon

Gastronomy and Wines Fish and seafood, shrimp from Espinho.

Festivities and Events International Meeting of Live Statues, June Espinho Surf Destination, June Oito20e4 Festival – A Street Festival, July and August City Festivities - Nossa Senhora da Ajuda, September



COASTAL GREENWAY ESPINHO



Location: By the sea Beginning: Avenida Maia Brenha Avenue/Esplanada (Promenade) End: Paramos Lagoon Length: 6,200 metres Access: City Centre, Train (Northern Line) Espinho Station, Silvalde and Paramos Railway Stations GPS coordinates: Beginning: N 41.014781 0 -8.644406

Surrounded by nature, the Coastal Greenway runs along the rails of the Paramos Lagoon Protected Landscape and offers visitors the opportunity to explore the municipality's extraordinary coastline. The Coastal Greenway has a set of walkways for pedestrians and cyclists stretching across 12 km and links the city to the main areas of environmental interest. For those who wish to take a break, the coastal greenway offers a beautiful scenery to

enjoy peaceful strolls by the sea and the opportunity to create unique and inspiring monuments that heal both body and soul.

End: N 40.972371 0 -8.641323

Location: Avenida Eng. Eduardo Arantes and Oliveira Beginning: Nautical activities centre, Esposende End: Passeio das Dunas Length: 2,800 metres Access: Through Esposende's Coastal Avenue (Avenida Marginal) or through N13 road Porto-Viana GPS coordinates:

Beginning: 41°31'35.56"N 8°46'42.84"W End: 41°32'51.75"N 8°47'26.42"W



ESPOSENDE RIVERINE GREENWAY ESPOSENDE



Esposende Riverine Greenway is a flat greenway that covers approximately 2.8 km. Here, the Cávado's River and its Estuary offer a unique view of Cávado's riverine area, with a panoramic view over the Natural Park and the Estuary of Cávado river.



Bike Rental and Repair Propedal Av. Dr. Henrique Barros Lima, nº4 4740-203 Esposende tel.: 253 966 831 e-mail: geral@propedal.net http://propedal.net/

Dunar Turismo e Lazer – BTT (Mountain Biking) Travessa N. Sra da Neves, nº9 Rio de Moinhos 4740-577 Marinhas tel.: 968 680 025 e-mail: dunarlazer@gmail.com http://dunar.pt Closest Health Centre/Hospital Hospital Valentim Ribeiro Santa Casa da Misericórdia de Esposende Av. Dr. Henrique Barros Lima 4740-203 Esposende tel.: 253 969 480/253 969 499 e-mail: scmesposende@telepac.pt

Fauna/Birdwatching

Estuary of the Cávado River

Flora

Great diversity of plants and flowers typical of dune and estuary areas: gorse, watercress, spurge flax, buckshorn plantain, *silene niceensis*, rockrose - a true delight for photographers - sea daffodil, sea-aster and the haughty bellardia. There is also common saltwort, tuberous hawk's beard, common andryala, black bryony, golden willow, capeweed, wormwood and the extensive curry plant which sprinkles the dunes with a charming yellow. In different shapes and colours, from pink to dark blue, visitors can also admire the sea bindweed, pericallis aurita. sea holly and skylover blue.

Picnic Parks

Bonança, Fão São Lourenço, Vila Chã Azevedo, Antas

Parks/Nature Reserves North Coast Natural Park

Tourist Attractions

Church of Mercy and Seafarers Chapel Esposende Municipal Museum Esposende Sea Museum Roman Castle and St. Lawrence's Interpretative Centre Barca do Lago (Historic Parish) Environmental Education Centre Casa de Viana de Lima Esposende River Front Apúlia and Fão/Ofir

Gastronomy and Wines

Fish and seafood; butter and cheese from Marinhas. Clarinhas de Fão (typical sweet) Local Vinho Verde wine.

Festivities and Events

São Bartolomeu de Mar Pilgrimage, 24th of August Holy Week, Galaicofolia, July Sounds of Summer (Sons de Verão), August



Accessibility for People with Reduced Mobility

Rilhadas Touristic Complex, Multipurpose Pavilion of Fafe and the City Park

Closest Health Centre/Hospital

Centro de Saúde de Fafe Rua José Ribeiro Vieira de Castro 4820-273 Fafe

Centro Hospital do Vale do Ave Delegação de Fafe Praça José Florêncio Soares 4820-270 Fafe

Fauna/Birdwatching

Trout, otter, weasel, fox, blackbird, jay, common buzzard, ranid or true frog, crow, harrier, European eyed lizard, quail and hoopoe

Flora

English oak, willow, alder, ash tree, poplar, musk, eagle fern, holly, broom, heather and gorse

Picnic Parks

Agrela, Docim, Marinhão, Queimadela, Travassós/Vinhós, Medelo, Calvelos, Passadouro, São Salvador, Santo Ovídio and Várzea Cova Picnic Parks

Parks/Nature Reserves

Queimadela Dam River beaches, Agrela, Docim, Marinhão, Travassós/Vinhós, Medelo, Calvelos Moreira do Rei Valley and Confurco High Lands of Fafe Oak Tree Forest, Aboim, Várzea, Cova, Pedraído, Felgueiras, Gontim, Monte, Queimadela, Revelhe, Estorãos, Ribeiros, Moreira de Rei S. Salvador Viewpoint, Santa Marinha

Tourist Attractions

Santa Rita's Hydroelectric Museum Fafe Press Museum Migrations and Communities Museum



Automobile Regional Museum Mill and People of Aboim Museum, Interpretative Centre, Aboim Oak Bark Museum 1st Thatch Museum in Portugal -Design and Ethnotechnology Centre of Golães Brazilians' Architecture, Cinema Theatre of Fafe, Calvário Garden Romanesque Church of Arões (NM) Barroco Bridge, Borralho Bridge Traditional Villages of Pontifo, Bastelo, Mós, Figueiró, Barbeita, Lagoa

Gastronomy and Wines

Roasted veal à la Fafe, kid and lamb roasted in wood-fired oven

FAFE-GUIMARÃES Rail trail Fafe



The municipality of Fafe used the railway track that was deactivated in 1986 with an aim towards connecting Fafe to Guimarães and building a bicycle touring lane that could meet the demands of the locals and the tourists. The greenway or bicycle touring lane, with 15.4 km, crosses part of the municipality of Fafe, on the southwest side and part of Guimarães, on the east side. In Fafe, the bicycle lane is 8.3 km long, while in Guimarães it stretches across 7.10 km.

Location: City Park, Fafe/Fareja, Fafe Beginning: Fafe, City Park End: Fareja, Fafe Length: 8,300 metres Access: Rua Cidade de Guimarães (Fafe); Rua Fieis de Deus; Cepães Footbal Field; Cepães Station; Rilhadas and Fareja GPS coordinates: Beginning: 41°26'30,654"N 8°11'48,75"W End: 41°26'30,654"N 8°11'48,780"W

Its lavout is based on the principle that the circulation on it takes precedence over all the other paths that cross it. This follows a norm defined by the municipality of Fafe and which is not seen in any other bicycle touring lane or greenway. Along the track visitors can find different spots to take a break and relax, as well as equipment that allows them to enjoy different activities and properly signalled drinking fountains located in key points on the lane.

Sponge cake, yolk based desserts and "rosquilhos"

Festivities and Events

Feiras Francas (Fair), May Municipality Festivities, 2nd weekend of July Terra Justa (International Meeting on Human Values and Causes), April Fafe Roast Veal Gastronomic Festival, September

67 | CYCLE TRACKS RATI TRATI S AND GREENWAYS

Location: Vila Cova da Lixa/Borba de Godim Beginning: Rua do Ladário (Largo da Casa do Povo) End: Rua do Ladário (Largo da Casa do Povo) Length: 1,600 metres Access: From the centre or south of Portugal through A1 Motorway (Porto) or through A29, (V. N. Gaia) take A41 CREP Motorway. Exit on A42 (Felgueiras) or A11 road (Felgueiras). In Felgueiras, head towards Lixa city centre through N101 road If you are coming from the north of Portugal: take one of the Motorways A28 (Porto), A3 (Porto), A7 (Póvoa de Varzim), A24 (Chaves/Viseu) or A4 (Bragança/Matosinhos) heading towards Felgueiras. Afterwards, take the A11 road (Esposende/ Marco de Canaveses) and exit in Felgueiras, taking the N101 road to Lixa From Porto take the A3 Motorway (Valença), then A41 CREP (Paços de Ferreira), A42

(Felgueiras) and, finally, A11 (Felgueiras), exit in Felgueiras and head towards Lixa city centre through the N101 road

GPS coordinates:

Beginning: 41°19'13''N 8°8'51''W End: N 41.320396 0 -8.147607





Ladário Hill has an interesting and beautiful landscape and it's the ideal place to admire the city of Lixa. Located in an urban area, this hill is part of a project that will ultimately transform it into the next city park. Here you can find the Ladário Cycle track specifically designed for cyclists of all age groups; actually, there is only one track that can present a greater difficulty for users. The cycle track starts in Rua do Ladário, near Largo Dr. Eduardo de Freitas, and goes all the way up to the top of Ladário, embracing it. The entire track is properly protected against the road traffic.



Bicycle Storage and Parking Locations

Vila Fria Campsite Rua da Raposeira, Vila Fria tel.: 255 346 403 www.felgueirascamping.pt

Closest Health Centre/Hospital

Hospital Agostinho Ribeiro Av. Dr. Magalhães Lemos, Margaride tel.: 255 310 820 www.hospitalagostinhoribeiro.com

Centro de Saúde de Felgueiras Av. Agostinho Ribeiro, Margaride tel.: 255 310 920 www.min-saude.pt

Fauna/Birdwatching

Here you can find the goldfinch, the linnet, the turtledove, the common blackbird, the jay, the crow and many other bird species.

Flora

Around the cycle track, there is a great variety plants, namely: the vine, the orange tree, the lemon tree, the olive tree and the kiwi tree. Regarding agricultural production, there are plantations of potatoes, corn, rye, beans, peas and legumes.

Parks/Nature Reserves

Area with landscape value



wine from Lixa are irresistible suggestions.

Festivities and Events

Sponge cake (Pão-de-ló) Festival - Pombeiro Monastery, weekend before Easter Traditional Desserts Annual Show and Gastronomic Weekend, weekend before Easter Saint Peter's (São Pedro) Feast and the Municipality Festivities -City of Felgueiras and Santa Quitéria, 29th of June

Tourist Attractions

Lixa Urban Centre

Embroidery

Ladário Hill Viewpoint

Leonardo Coimbra House of Culture

Palmirinha. Biodynamic Agriculture

In the unique cuisine of Felgueiras

you can find genuine products that

tastes. The roast kid, the codfish

(that can be cooked in a thousand

different ways), the Margaride

sponge cake and the Vinho Verde

embrace the traditional flavours and

S. Mamede Church of Vila Verde

Casa do Risco - Terra do Sousa

Quinta da Lixa - Quinta da

Gastronomy and Wines

Closest Health Centre/Hospital

Santo António Hospital Valongo Hospital Hospital Escola Fernando Pessoa (Private Hospital)

Flora Magnolia and oak

Tourist Attractions

Golden Carvings Altars of the São Cosme Church Tile Panels from 1936 in the Railway Station of Rio Tinto Saint Isidore's Chapel White House of Gramido (IIP), Valbom Júlio Resende Foundation

Gastronomy and Wines Shad, lamprey and walnuts.

Festivities and Events

Nossa Senhora do Rosário, São Cosme and São Damião Pilgrimage, Saturday preceding the first Sunday until the second Sunday of October Concerts and other events in the Multiuse Pavilion of Gondomar



AVENIDA DA Conduta cycle Track Gondomar



Avenida da Conduta Cycle Track is located on the sidewalks of Avenida da Conduta. Its name comes from the street layout that emerged from the disused stretch of land that was used to install water pipes. Nowadays, the avenue is known as Avenida Dr. Mário Soares and it is flanked by sidewalks that are 5.5 metres wide. It was precisely on these sidewalks that the urban cycle track was built.



Location: Between the Rotunda dos Rotário and the Rotunda do Metro Beginning: Rotunda dos Rotários, in the Parish Union of Gondomar, S. Cosme, Valbom and Jovim End: Rotunda do Metro, Parish Union of Fânzeres and S. Pedro da Cova Length: 5,000 metres Access: Avenida da Conduta GPS coordinates: Beginning: N 41.168411 0 -8.542661 End: N 41.142940 0 -8.525775



AVENIDA OLIVEIRA MARTINS CYCLE TRACK GONDOMAR





Closest Health Centre/Hospital

Santo António Hospital Valongo Hospital Hospital Escola Fernando Pessoa (Private Hospital)

Flora

Magnolia and oak

Tourist Attractions

Golden Carvings Altars of the S. Cosme Church Tile Panels from 1936 in the Railway Station of Rio Tinto Santo Isidoro's Chapel White House of Gramido (PPI), Valbom Júlio Resende Foundation

Gastronomy and Wines

Shad, lamprey and walnuts.

Festivities and Events

Nossa Senhora do Rosário, São Cosme and São Damião Pilgrimage, Saturday preceding the first Sunday until the second Sunday of October Concerts and other events in the Multiuse Pavilion of Gondomar Avenida Oliveira Martins Cycle Track is located on the sidewalks of Avenida Oliveira Martins and it's flanked by sidewalks that are 5 metres wide. It was precisely here, on these sidewalks, that the urban cycle track was built. Location: Between the Curva da Roleta Roundabout and the Rua Cosme Ferreira de Castro Beginning: Curva da Roleta Roundabout in the Parish Union of Gondomar, S. Cosme, Valbom and Jovim End: Rua Cosme Ferreira de Castro, Parish Union of Fânzeres and S. Pedro da Cova Length: 1,200 metres Access: Avenida Oliveira Martins GPS coordinates: Beginning: N 41.144389 0 -8.540007 End: N 41.139899 0 -8.540013

72 I NORTHERN PORTUGAL



Closest Health Centre/Hospital Santo António Hospital

Valongo Hospital Hospital Escola Fernando Pessoa

(Private Hospital)

Flora

Magnolia and oak

Tourist Attractions

Golden Carvings Altars of the S. Cosme Church Tile Panels from 1936 in the Railway Station of Rio Tinto Santo Isidoro's Chapel White House of Gramido (PPI), Valbom Júlio Resende Foundation Festivities and Events Nossa Senhora do Rosário, São Cosme and São Damião, Saturday preceding the first Sunday until the second Sunday of October Concerts and other events in the Multiuse Pavilion of Gondomar

Gastronomy and Wines

74 I NORTHERN PORTUGAL

Shad, lamprey and walnuts.



D. MIGUEL ROAD CYCLE TRACK GONDOMAR



Cycle track on the side of the road with urban features.

Location: Between R108 road and roundabout of Rua Vasco da Gama Beginning: R108 Road, in the Parish Union of Foz do Sousa and Covêlo End: Roundabout of Rua Vasco da Gama, Baguim do Monte Length: 4,950 metres Access: R108 Road and roundabout of Rua Vasco da Gama GPS coordinates: Beginning: N 41.096127 0 -8.521479 End: N 41.190753 0 -8.518649

Closest Health Centre/Hospital

Santo António Hospital Valongo Hospital Hospital Escola Fernando Pessoa (Private Hospital)

Flora

Magnolia and oak

Tourist Attractions

Golden Carvings Altars of São Cosme Church Tile Panels from 1936 in the Railway Station of Rio Tinto Santo Isidoro's Chapel White House of Gramido (PPI), Valbom Júlio Resende Foundation

Gastronomy and Wines Shad, lamprey and walnuts.

Festivities and Events

Nossa Senhora do Rosário, São Cosme and São Damião, Saturday preceding the first Sunday until the second Sunday of October Concerts and other events in the Multiuse Pavilion of Gondomar.



VILA VERDE CYCLE TRACK Gondomar



Vila Verde Cycle Track is a combination of unidirectional routes, located on both sides of the road. A section of the cycle track that follows alongside the road is approximately 500 metres long. This cycle track is made of

seven upward tracks that cover 3,599 metres and six downward tracks that stretch across 2,767 metres, crossing many streets of the Parish Union, from Freixo to D. Miguel Road (Estrada D. Miguel). Location: Between Freixo and the road Beginning: Rua Luís de Camões, in the Parish Union of Gondomar (S. Cosme), Valbom and Jovim End: D. Miguel Road, in the Parish Union of Gondomar (S. Cosme), Valbom and Jovim Length: 7,209 metres GPS coordinates: Beginning: N 41.143938 0 -8.572733 End: N 41.127732 0 -8.515152



GONDOMAR POLIS CYCLE TRACK GONDOMAR



Location: Between Ribeira de Abade and Gramido, in the Parish Union of Gondomar, S. Cosme, Valbom and Jovim Beginning: Ribeira de Abades End: Gramido Length: 2,600 metres Access: Gondomar Coastal Road GPS coordinates: Beginning: N 41.140743 0 -8.573236 End: N 41.125307 0 -8.556473 This cycle track can be found in the rehabilitated area of the Gondomar Polis, which was built along the river area, longitudinally delimited by the N108 road - usally called Gondomar Coastal Road - and by the Douro river, with limits between Freixo (Porto) and Gramido.



Closest Health Centre/Hospital Santo António Hospital

Hospital Escola Fernando Pessoa (Private Hospital)

Parks/Nature Reserves Ribeira de Abade Children's park

Flora

Maple, poplar, plane tree, cork oak, oak, willow, umbrella pine tree and *copressus*

Tourist Attractions

White House of Gramido Júlio Resende Foundation, Lugar do Desenho Infante D. Henrique Naval Club Environmental Education Centre of Quinta do Passal

Gastronomy and Wines Shad and lamprey.

Festivities and Events

Festivity in honour of S. Pedro de Ribeira de Abade, June



GUIMARÃES - FAFE RAIL TRAIL GUIMARÃES



Location: Guimarães - Fafe Beginning: Rua Padre João Oliveira, Mesão Frio, Guimarães End: Rua dos Aliados, Fareia, Fafe Length: 17,000 metres - 10,000 metres in Guimarães and 7.000 metres in Fafe Access: Beginning in Guimarães, in N101 road, take the exit towards Fafe; beginning in Fafe in Rua dos Aliados, take the exit towards Guimarães GPS coordinates: Beginning: 41°27'21.62"N 8°16'1.42"W

End: 41°27'11.62"N 8°10'55.70"W

To the mid 80s the old railway track which joined the cities of Guimarães and Fafe was deactivated and transformed into a rail trail. In 1996, the City Hall of Fafe built the bicycle touring lane of Fafe, covering approximately 7 km, joining Fareja to Foz, and stretching across predominantly rural areas. In 1999, the City Hall of Guimarães completed the track and opened the bicycle touring lane in Guimarães, joining Fareja and Devesa, in the parish of Mesão Frio, a

feature. city centre of Fafe. points.



track with a more suburban Therefore, the Guimarães-Fafe Rail trail goes from the Parish of Mesão Frio, in Guimarães, three kilometres away from the city centre until the village of Foz, about a kilometre away from the Throughout its extension the lane is crossed several times by main and secondary roads, offering its users many entrance and exit

Bike Rental and Repair Get Green

Art and Creativity Platform - Lab.11 Av. Conde Margaride, nº175 4810-535 Guimarães tel.: 937 417 499 e-mail: getgreen.pt@gmail.com www.getgreen.pt

Closest Health Centre/Hospital

Centro Hospitalar do Alto Ave -Guimarães - Unidade de Guimarães Rua dos Cutileiros, Creixomil 4835-044 Guimarães tel.: 253 540 330 e-mail: administracao@chaa.min-saude.pt

Unidade de Fafe

Praca José Florêncio Soares Apartado 120 4824-957 Fafe tel.: 253 540 330

Picnic Parks

Penha Mountain Picnic Park Dukes of Bragança Palace Picnic Park

Parks/Nature Reserves

Penha Mountain Park

Tourist Attractions

Guimarães Historic Centre Zona de Couros (UNESCO World Cultural Heritage registry) Dukes of Bragança Palace Castle and Palace Penha Mountain Guimarães Cable Car

Gastronomy and Wines

Conventual confectionery such as "tortas de Guimarães" (traditional sweet) and "toucinho-do-céu" (egg yolks and sugar traditional dessert) from Guimarães, from the extinct Santa Clara Monastery recipes. Wines from the Demarcated Region of the Vinhos Verdes.

Festivities and Events

City festivities and Gualterianas (festivities in honour of St. Gualter), first weekend of August Afonsina Fair, June Guimarães Jazz, November Nicolinas (festivities in honour of St. Nicholas), 29th of November until the 6th of December



LOUSADA

GREENWAY LOUSADA



Location: Vila de Lousada Beginning: Avenida Cidade de Errenteria End: Avenida Cidade de Errenteria Length: 4.080 metres Access: N207 Road, access road from A42 Motorway until Vila de Lousada GPS coordinates: Beginning: N 41.28025 0 -8.28077 End: N 41.28025 0 -8.28077

Closest Health Centre/Hospital

Hospital da Misericórdia de Lousada Avenida Maior Arrochela Lobo. Silvares 4620-697 Lousada tel: 255820700 www.scmlousada.pt

Fauna/Birdwatching

Common magpie, carrion crow, Eurasian collared dove, Montpellier snake, little owl, bocage's wall lizard, sparrow, blackbird, swallow and dove

Flora

Spurge flax and English oak

Parks/Nature Reserves Dr. Mário Fonseca Urban Park

Picnic Parks Casais Picnic Park Domingos Ferreira Leisure Park Leisure and Theme Park of Sousela

Tourist Attractions

Vilar Forest

Vilar Park

Romanesque Route Interpretation Centre Senhor dos Aflitos Mount and Church Lousada Sports complex Vila Tower Vilela Bridge Espindo Bridge

Salvador de Aveleda Church Santa Maria de Meinedo Church São Lourenço de Pias Church Nossa Senhora Aparecida Sanctuary

Gastronomy and Wines

"Cozido à portuguesa" (boiled varieties of meat, potatoes, smoked sausages and kale), kid or lamb roasted in the oven, oven rice. "bazulaque" (lamb entrails stew cooked with wine and garlic) and "rojões" (fried pork meat). Sweet "sarrabulho" (fried pork meat and a sort of porridge with shredded pork meat and blood, cinnamon, sugar and honey), "sopa seca" (typical

dessert), custard, sponge cake and "beijinhos de amor" (traditional sweet). The cheese production is also worth mentioning. The most distinguished wines are the Vinhos Verdes from Lousada and the sparkling Verde wine productions. You can also discover these wines through the Gourmet Routes.

Festivities and Events

Camelias International Festival of Lousada. February or March Portugal Rally in Lousada, May Noites Acústicas/Comédias D'Outono, January until June/ October Lousada Traditional Festival, July

The Lousada Greenway embraces the the eastern part of the urban perimeter of Lousada, stretching for more than 4 km. The route presents a certain visual subtlety, marked by the agricultural landscape, ranging from bush areas and woods where native or naturalized species such as the spurge flax, the English oak or the cork oak can be found. As for the fauna, the bird fauna is definitely the one which stands out the most. Resident species that adapt to environments with

a strong human influence are frequently found here, such as the common magpie, the carrion crow or the Eurasian collared dove. In the urban area, the Interpretation Centre and the Romanesque Route are worth mentioning. Next to the Church and Mount of the Senhor dos Aflitos, the Lousada Sports complex also stands out.



AZIBO RESERVOIR Greenway Macedo de cavaleiros







Location: Albufeira do Azibo (Reservoir) Beginning: Ribeira Beach End: The Azibo Reservoir Protected Landscape Main Centre Length: 15,600 metres Access: A4 Motorway GPS coordinates: Beginning: N 41.586597 0 -6.906291 End: N 41.559791 0 -6.882608 Azibo Reservoir Greenway is a nature track that follows along the south-eastern edge of the Azibo Reservoir, allowing cyclists to bike on a dirt track, between the Ribeira Beach and the Azibo Reservoir Protected Landscape Main Centre. This route is inserted in the Terras de Cavaleiros Geopark. Closest Health Centre/Hospital Centro de Saúde de Macedo de Cavaleiros Av. Dr. Urze Pires 5340-263 Macedo de Cavaleiros tel.: 278 420 140

Centro Hospitalar do Nordeste Rua Dr. Urze Pires 5340-263 Macedo de Cavaleiros tel.: 278 428 200

Fauna/Birdwatching Great crested grebe, mallard and otter

Flora

Cork oak and Portuguese oak forest. The holm oak and the chestnut tree are part of the Natura 2000 Network in the 12,878 hectares in Morais, site of geological and floristic interest

Picnic Parks

Santa Combinha Picnic Park Vale da Porca Picnic Park

Parks/Nature Reserves Azibo Reservoir Protected Landscape 2 km away from Macedo de Cavaleiros

Tourist Attractions

Ribeira Beach, Azibo Reservoir Fraga da Pegada Beach, Azibo Reservoir PPAA Central Nucleus, Azibo Reservoir Sacred Art Museum Balsemão Religious Museum Galselas Rural Museum Careto House Macedo de Cavaleiros Cultural Centre Bornes Mountain

Gastronomy and Wines

Meat and typical sausages, mushrooms, chestnut and olive oil.

Festivities and Events

Hunt and Tourism Fair, last week of January Entrudo Chocalheiro (Carnival Festival), February St. Peter (São Pedro), last week of June Beach Volley National Championship, August



VILAR DE LUZ Municipal Aerodrome cycle Track Maia





Location: Parish of Folgosa, Village of Vilar de Luz, Rua Vilar de Luz Beginning: Vilar de Luz Municipal Aerodrome Entrance End: Vilar de Luz Municipal Aerodrome Entrance Length: 4,200 metres Access: N105-2 Road GPS coordinates: Beginning: 41°17'09.61"N 8°30'55.90"W End: 41°17'09.61"N

8°30'55.90''W

Located in Folgosa, 10 km away from the city of Maia and 20 km from Porto, the cvcle track can be found in Vilar de Luz Municipal Aerodrome, which covers 100 hectares and is embraced by a remarkably beautiful landscape. The Vilar de Luz Municipal Aerodrome is an infrastructure created from an initiative designed by Maia City Hall. Its construction began in 1992 and the general air traffic aviation opened in 1995. Aside from the

aviation runway, here you can also find the closed-loop cycle track that is approximately 4,200 metres. an aeromodelling runway and another radio modelling runway. Moreover, it has a Road Safety School, a lake and a picnic park. This bituminous cycle track with vertical signalling is very well preserved and delimited. You can only use it during the aerodrome working hours (9 a.m. until 10 p.m.)

Closest Health Centre/Hospital Hospital de São João (18 km) Alameda Professor Hernâni Monteiro 4200-319 Porto tel.: 225 512 100 e-mail: geral@hsjoao.min-saude.pt www.hsjoao.min-saude.pt

Hospital de Dia da Maia (Private Hospital) R. Padre António, nº25 4470-136 Maia tel.: 229 980 940 www.hospitaldiamaia.pt

Centro de Saúde do Castêlo da Maia (10 km) Rua Professor Lafayete Rodrigues Vieira Castro 4475-646 Maia

Picnic Parks

Vilar de Luz Local Aerodrome

Tourist Attractions

São Miguel O Anjo Mount Senhora da Luz Chapel

Gastronomy and Wines

Codfish à la Lidador, sardine in vinegar sauce à la Maia, "rojões" (fried pork meat), roast kid à la Maiata, "Cozido à portuguesa" (boiled varieties of meat, potatoes, smoked sausages and kale) Fennel scones, sweet bread, "aletria" (sweet vermicelli and cinnamon), French toast and conventual sweets from the Vairão and S. Bento Monasteries. Vinho Verde wine.

Festivities and Events

Festivities in honour of Our Lady of the Light (Senhora da Luz), first Sunday of May Festivities in honour of Santo Ovídio, first Sunday of September Festivities in honour of São Frutuoso, second Sunday of September



Picnic Parks

There is a picnic area in the surroundings of Maia's old railway Station, next to the children's park.

Parks/Nature Reserves

São Pedro Park – Avioso


Tourist Attractions

Maia City Hall Lidador Tower Maia Forum Marian Sanctuary of Nossa Senhora do Bom Despacho "Quinta dos Cónegos" estate "Quinta da Barca" estate Maia Zoo Monument to the Community of Maia Lidador Statue

Gastronomy and Wines Codfish à la Lidador, sardine in vinegar sauce à la Maia, "rojões" (fried pork meat), roast kid à la Maiata, "Cozido à portuguesa" (boiled varieties of meat, potatoes, smoked sausages and kale). Fennel scones, sweet bread, "aletria" (sweet vermicelli and cinnamon), French toast and conventual sweets from the Vairão and S. Bento Monasteries. Vinho Verde wine.

Festivities and Events

Maia Music Festival - Maia Forum, May Pilgrimage in honour of Nossa Senhora do Bom Despacho, July Maia Handicraft Fair - Maia Central Park, July Comic Theatre International Festival of Maia - Maia Forum, September



Souto – **Brandinhães Rail Trail** Maia



The rail trail corresponds to a section of the old railway, which connected Porto to Guimarães. The entire rail trail is located in Maia. Three-metre wide track paved in bituminous, with public lightening, street furniture and vertical signalling. It also holds a space for the youngsters with a children's park, equipped with support infrastructures, namely a

drinkable water spot next to Maia's old railway station. Location: Maia, between João Paulo TT Avenue and Vias Paralelas (Brandinhães) Beginning: Outer ring road (Brandinhães), Souto (until João Paulo II Avenue) End: Outer ring road (Brandinhães), Souto (until João Paulo II Avenue) Length: 1,860 metres Access: Through João Paulo II Avenue and Vias Paralelas and along its track through local streets, such as Rua da Estação and Rua Conselheiro Costa Aroso (former N107 road). By public transportation close to the interface Maia Park and Industrial Area of Porto Underground C Line and Maia Forum. Public transportation buses: 600, 603 and 604 from STCP (Collective Transport Company of Porto). GPS coordinates: Beginning: 41°13'39.23"N 8°37'57.27"W End: 41°14'26.45"N 8°37'39.17"W



AVIOSO PARK GREENWAY MAIA



Location: N318 Road, Rua do Monte Grande, S. Pedro de Avioso Beginning: Entrance through gate A and/or gate B of Avioso Park, S. Pedro End: Exit through gate A and/or gate B of Avioso Park, S. Pedro Access: N105-2 Road GPS coordinates: Beginning: 41°17'24.96"N 8°36'34.87"W End: N 41°17'24.96"N 8°36'34.87"W

Avioso Park, São Pedro, is located in the Parish of Castêlo da Maia and occupies nearly 33 hectares. The spring of Avioso Creek, which together with other water lines form the Arquinho Creek, can be found in this park. As the biggest tributary of the Leça River, the Arquinho Creek carries guite a strategic importance for the Leca river metropolitan scale. roads, covering approximately 4.500 metres. This network is part of the structural basis of

the park, and here you can find a fitness area, a picnic area, a lake, a children's playground or secluded places where you can admire the beautiful surroundings and be in close contact with nature. Made of compact gravel, the greenway's layout is perfectly defined, very well preserved and can be used by pedestrians and cyclists. You can visit the basin and, consequently, at the Park during its opening hours: in the winter, from October to The park has a wide network of March: from 8 a.m. until 7 p.m. and in the summer, from April to September: from 8 a.m. until 9 p.m.



Bicycle Storage and Parking Locations

Avioso Park, São Pedro, close to Entrance Gate A

Bike Rental and Repair

In the summer there are free hikes available in the Park, close to Entrance Gate A.

Closest Health Centre/Hospital

Hospital de São João (18 km) Alameda Professor Hernâni Monteiro 4200-319 Porto tel: 225 512 100 e-mail: geral@hsjoao.min-saude.pt www.hsjoao.min-saude.pt

Centro de Saúde do Castêlo da Maia (10 km) Rua Professor Lafayete Rodrigues Vieira Castro 4475-646 Maia tel.: 229 867 030/1/8 e-mail: direccao@cscastelomaia min-saude.pt

Fauna/Birdwatching

In this park, there are two towers for birdwatching. Visitors can observe the following species: Northern wheatear (oenanthe oenanthe), Eurasian red squirrel (sciurus vulgaris), peacock butterfly (inachis io), keeled skimmer (orthetrum coerulescens/ cordulegaster boltonii), serin (serinus serinus), dartford warbler (sylvia undata), jay (garrulus alandarius), wood pigeon (columba palumbus), jewelled eyed lizard (lacerta lepida), Iberian emerald lizard or schreiber's green lizard (lacerta schreiberi), long-tailed tit (aegithalos caudatus), mistle thrush (turdus viscivorous). European bee-eater (merops apiaster), black redstart (phoenicurus ochruros), willow warbler (phulloscopus trochilus). Eurasian blue tit (parus caeruleus) and barn swallow (hirundo rustica).

Picnic Parks

Avioso Park, close to Entrance Gate B

Parks/Nature Reserves Forest Park

Tourist Attractions

Alvarelhos Roman Settlement (Castro) Campa do Preto Village "Ouinta da Gruta" estate Tecmaia

Gastronomy and Wines

Codfish à la Lidador, sardine in vinegar sauce à la Maia. "roiões" (fried pork meat), roast kid à la Maiata, "Cozido à portuguesa" (boiled varieties of meat, potatoes, smoked sausages and kale). Fennel scones, sweet bread, "aletria" (sweet vermicelli and cinnamon). French toast and conventual sweets from the Vairão and Santa Clara Monasteries, Vinho Verde wine.

Festivities and Events

Environment Day, Avioso Park Family Day, Avioso Park Autochthonous Forest Dav. Avioso Park Festivity in honour of the Campa do Preto Village







Bicycle Storage and Parking Locations Pedras do Corgo

Closest Health Centre/Hospital

Hospital Privado da Boa Nova, S.A. (Private Hospital) Rua Armando Vaz, nº225 4455-421 Perafita tel.: 229 980 900

Atendimento Permanente (24-hour Service) tel.: 229 980 912 e-mail: geral@hpbn.pt www.hpbn.pt

USF Dunas Rua da Cruz, nº603 / 4455-116 Lavra tel.: 229 982 060 e-mail: usf.dunas@ulsm.min-saude.pt

Parks/Nature Reserves

Praia da Memória (Memory Beach) Dune Park with interpretative visits

Tourist Attractions

Praia da Memória Obelisk: classified as a National Monument in 1880, this obelisk was built in honour of the landing episode of the squad under the command of D. Pedro IV on 8th of July 1832, and whose purpose was to put an end to the absolutist regime in Portugal.

Gastronomy and Wines

Matosinhos is the biggest European restaurant cluster per square meter with approximately 600 catering establishments. From the traditional grilled sardines to the most sophisticated international cuisine, the seafood and the fresh fish from the Matosinhos and Angeiras fish markets are also never forgotten.

Festivities and Events

São Mamede de Perafita Festivity, last week of June/first weekend of July Senhor da Lavra Festivity, second Sunday of August (biannual alternatively with Nossa Senhora de Fátima Festivity) This cycle track is another part of a very long cycle track which extends throughout the entire Matosinhos coastline. Some parts are already opened to the public, mainly the Ciclovia do Calcadão (boulevard/promenade) in Matosinhos and the Entre Quintas Cycle track in Leca da Palmeira. In addition to the vertical signalling, this red bituminous path is also signalled with the traditional white bike painted on the pavement.

Location: Perafita/Lavra Beginning: Rua de Almeiriga Norte End: Avenida Praia de Angeiras Length: 4,800 metres Access: A28 and 104 - Resende GPS coordinates: Beginning: N 41.220459 0 -8.712945 End: N 41.261115 0 -8.724479



Bike Rental and Repair

Ebike - Electrical Bicycle Av. da República, nº173 4450-241 Matosinhos tel.: 220 997 417 e-mail: info@e-bike.com.pt www.e-bike.com.pt

Bicycle Storage and Parking Locations

In front of the Tourism Interactive Shop of Matosinhos

Closest Health Centre/Hospital

Hospital Pedro Hispano - Unidade Local de Saúde de Matosinhos, EPE Rua Dr. Eduardo Torres, Senhora da Hora 4454-509 Matosinhos tel.: 229 391 000 e-mail: ca@hph.min-saude.pt www.ulsm.min-saude.pt

Tourist Attractions

"SheChanges" – Anemone: the 50-metre-high net sculpture designed by American artist Janet Echelman is a tribute to the fishing community of Matosinhos Coastal Road of Matosinhos: work by architect Souto Moura, opened in September 2002

Gastronomy and Wines Matosinhos is the biggest European

restaurant cluster per square

metre with approximately 600 catering establishments. From the traditional grilled sardine to the most sophisticated international cuisine, the seafood and the fresh fish from the Matosinhos and Angeiras fish markets are also never forgotten.

Festivities and Events

Senhor de Matosinhos Festivity, 51 days after Easter Mártir S. Sebastião Festivity, second weekend of July Dolphin Fair - Antiques Fair, fourth Sunday of each month Cayo Carpo Historic Reenactment, May/June in Matosinhos Beach

MATOSINHOS BEACH CYCLE TRACK Matosinhos



Matosinhos Beach Cvcle Track is part of Rua de Sousa Aroso. This is one of the main access points to the sea and beaches in the south of Matosinhos. It starts in Rua D. Nuno Álvares Pereira, next to the rears of the former Industrial School and ends in the Coastal Boulevard of Matosinhos, where it joins the Calcadão Cvcle track (boulevard/promenade). It is signalled with vertical and horizontal information. In addition to being painted in red, this 3-metre-wide

School) End: Matosinhos Beach Waterfront, Boulevard/Promenade (Calçadão) Length: 1,255 metres Access: A28 Motorway and Exterior Road of the Ring Road, next to João Gonçalves Zarco School (former Industrial School), "Parque de Real" Metro station or Matosinhos Beach Waterfront, Boardwalk/Promenade, "Matosinhos Sul" Metro station GPS coordinates: Beginning: N 41.177388 0 -8.677201 End: N 41.176443 0 -8.690736

Location: Matosinhos Beach

Beginning: Next to João Gonçalves

Zarco School (former Industrial

cycle track is also outlined by a large continued white strip and can be safely used both ways by cyclists.

Closest Health Centre/Hospital

Hospital Privado da Boa Nova SA (Private Hospital) Rua Armando Vaz. nº225 4455-421 Perafita tel: 229 980 900/229 980 912 (permanent service) e-mail: geral@hpbn.pt www.hpbn.pt

Centro de Saúde de Leça da Palmeira Rua Alberto Laura Moreira Júnior. nº 63 4450-586 Leca da Palmeira tel.: 229 980 000 e-mail: ucc.leca@ulsm.min-saude.pt

Picnic Parks

Quinta da Conceição

Tourist Attractions

Quinta da Conceição: the origins of the main public park can be traced back to this property, which dates back to 1481. The Manueline style portal and the improvements made in the 60s by Fernando Távora and Siza Vieira are worth mentioning. Quinta de Santiago Museum: designed by Italian artist Nicola Bigaglia, author of the Buçaco Hotel Project, the building dates back to the end of the 19th century. Nowadays, it houses the Art Museum of Matosinhos

Nossa Senhora das Neves Fort - dated from 1651, nowadays it's the captaincy headquarters -Property of Public Interest Boa Nova Lighthouse: second highest lighthouse on the Portuguese coast, it started operating in 1926, and until 1962 it housed the Lighthouse Keepers School

Gastronomy and Wines

Matosinhos is the biggest European restaurant cluster per square meter with approximately 600 catering establishments. From the traditional grilled sardines to the most sophisticated international cuisine, the seafood and the fresh fish from the Matosinhos and Angeiras fish markets are also never forgotten.

Festivities and Events

S. Miguel Arcanjo e Santana Festivities. last weekend of July Senhor dos Passos Procession. fifth Sunday of Lent "Festarte - Popular Art and Traditions International Festival of Matosinhos". July/August Historic Reenactment "The Pirates", next to the Nossa Senhora das Neves Fort. June



ENTRE QUINTAS CYCLE TRACK MATOSINHOS



Location: Leca da Palmeira Beginning: Southern Entrance of Quinta de Santiago End: Coastal Road Boulevard of Leca da Palmeira Beach Length: 2,129 metres Access: A28 Motorway, Bus STCP 507: 118 Resende GPS coordinates: Beginning: N 41.193599 0 -8.688872 End: N 41.189348 0 -8.704589

This cycle track, located in the parish of Leca da Palmeira, follows along the Northern Pier of Leixões Port. It starts at one of the oldest cycle tracks in the country - now recovered a wide bike lane, situated between the Quintas de Santiago and of Conceição and Dr. Antunes Guimarães Avenue, From here, it extends towards Leca Beach along the southern side of the avenue, crossing under the Movable Bridge, next to the Marine Station, the old

APDL (Port Administration) Radar, the Leca Castle and the Leixões Marina, and finishing at the Coastal Road Boulevard of Leca Beach.



Closest Health Centre/ Hospital Hospital Privado da Boa Nova SA (Private Hospital) Rua Armando Vaz, nº225 4455-421 Perafita tel.: 229 980 900/229 980 912 (permanent service) e-mail: geral@hpbn.pt www.hpbn.pt

USF Progresso Perafita Largo da Igreja 4455-469 Perafita tel.: 220 907 070 e-mail: usf.progresso@ulsm.min-saude.pt

Tourist Attractions

The Medieval Necropolis of Montedouro, in Pampelido, in the parish of Perafita, consisting of five non-anthropomorphic graves caved in the granite rock from the Early Middle Ages (9th-11th century)

Gastronomy and Wines

Matosinhos is the biggest European restaurant cluster per square meter with approximately 600 catering establishments. From the traditional grilled sardine until the most sophisticated international cuisine, the seafood and the fresh fish from the Matosinhos and Angeiras fish markets are also never forgotten.

Festivities and Events

São Mamede de Perafita Festivity, last week of June/first weekend of July



PAMPELIDO CYCLE Track Matosinhos



This cycle track is part of a project whose purpose is to build leisure infrastructures that will connect the beaches and the Atlantic coastal road to the Medieval Necropolis of Montedouro. Even though it is not finished yet, a part of it, nearly 300 metres long, can already be used. From here you can go on a bike ride along the dirt path, crossing the rural fields until vou reach Rua Ocidental. This is a wide and illuminated red slurry track, with a pedestrian lane on both sides. It is also properly signalled by horizontal signalling painted in white.

Location: Perafita Beginning: Rua Almeiriga Norte End: To be finished (the cycle track is to be prolonged until the Medieval Graves, located in Outeiro de Montedouro) Length: 234 metres Access: 104 Road, Resende GPS coordinates: Beginning: N 41.220289 0 -8.712914 End: N 41.224761 0 -8.716167

99 | CYCLE TRACKS, RAIL TRAILS AND GREENWAYS

MATOSINHOS **BOULEVARD**/ **PROMENADE CYCLE** TRACK MATOSINHOS





Location: Matosinhos Beach Beginning: Beginning of Matosinhos Coastal Road, next to the net sculpture roundabout (Giant Anemone) End: End of Matosinhos Coastal Road. next to the Seamen Monument and the Monitoring and Environmental Centre/Tourist Office of Matosinhos Length: 734 metres Access: Exterior road of the Ring Road (Circunvalação) and Metro (Matosinhos South Station) GPS coordinates:

Beginning: N: 41.179533 0 -8.693786 End: N: 41.173912 0 -8.689304

The Boulevard (Calçadão) Cycle track is part of Matosinhos Beach Coastal Road platform - on General Norton de Matos Avenue - and can be found alongside the sea Bike Rental and Repair and with Matosinhos Beach right next to it. This lane, on the pedestrian sidewalk, is outlined by two continuous parallel stripes, painted in white on the granite floor. This Tel.: 229 350 062 / 934 353 523 two-way lane is wide enough that people can use it both ways. It is also divided by a white dashed border line and signalled by a white bike painted on the floor.

Bicycle Storage and Parking Locations

In front of LIT Matosinhos and the Matosinhos City Market

Veloculture - Matosinhos Shop (repairing) Rua Álvaro Castelões - Matosinhos City Market, Loja Exterior, nº46A 4450-039 Matosinhos www.velocultureporto.com

Ebike - electrical bicycle Av. da República, nº173 4450-241 Matosinhos tel.: 220 997 417

e-mail: info@e-bike.com.pt www.e-bike.com.pt

Closest Health Centre/Hospital

Hospital Pedro Hispano - Unidade Local de Saúde de Matosinhos, EPE Rua Dr. Eduardo Torres - Senhora da Hora / 4454-509 Matosinhos tel.: 229 391 000 e-mail: ca@hph.min-saude.pt www.ulsm.min-saude.pt

Tourist Attractions

"She Changes" – Anemone: 50-metre-high net sculpture designed by American artist Janet Echelman, is a tribute to the fishing community of Matosinhos

Matosinhos Coastal Road: work by architect Souto Moura, opened in September 2002 Fisherman Monument: sculpture by José João Brito, inspired by a painting by Augusto Gomes as a tribute to the fishing community and to the 152 fishermen victims of the shipwreck on December 1st, in 1947 Senhor do Padrão: According to the legend, this 18th-century National Monument marks the place where the image of Senhor de Matosinhos appeared.

Gastronomy and Wines

Matosinhos is the biggest European restaurant cluster per square

meter with approximately 600 catering establishments. From the traditional grilled sardine until the most sophisticated international cuisine, the seafood and the fresh fish from the Matosinhos and Angeiras fish markets are also never forgotten.

Festivities and Events

Senhor de Matosinhos Festivity, 51 days after Easter Mártir S. Sebastião Festivity. second weekend of July Dolphin Fair - Antiques Fair, fourth Sunday of each month Cayo Carpo Historic Reenactment, May/June in Matosinhos Beach

Tourist Attractions

Praia da Memória Obelisk: classified as National Monument in 1880, this obelisk was built in honour of the landing episode of the squad under the command of D. Pedro IV, which took place on the 8th of July 1832, and whose purpose was to put an end to the absolutist regime in Portugal Roman Tanks: buried under the sands of Angeiras Beach and one of the most important archaeological stations of the Roman period in the north of Portugal.

Gastronomy and Wines

Closest Health Centre/Hospital Hospital Privado da Boa Nova SA (Private Hospital) Rua Armando Vaz, nº 225 4455-421 Perafita tel.: 229 980 900/229 980 912 (permanent service) e-mail: geral@hpbn.pt www.hpbn.pt

USF Dunas (Lavra) Rua da Cruz, nº 561 4455-116 Lavra / tel.: 229 982 060 e-mail: usf.dunas@ulsm.min-saude.pt

Parks/Nature Reserves

Dune Park of the Angeiras Beach with interpretative views

Matosinhos is the biggest European restaurant cluster per square meter with approximately 600 catering establishments. From the traditional grilled sardines to the most sophisticated international cuisine, the seafood and the fresh fish from the Matosinhos and Angeiras fish markets are also never forgotten.

Festivities and Events

Lavra Festivities – Senhora de Fátima - Divino Salvador, 13th and 14th of August Feast of the Lord, second Sunday of August - every two years (alternates with Nossa Senhora de Fátima Festivities)



NÓ DE LAVRA CYCLE Track Matosinhos



Nó de Lavra cycle track is made of two segments, one on the east and the other on the west, next to the new A28 Motorway's Nó de Lavra access to Angeiras. It is an urban cycle track which crosses an area of rural fields and the centre of Lavra. This red bituminous lane also has vertical signalling and follows along the north side of the road, occupying the roadside.

Location: Lavra

Beginning: Roundabout with Rua da Cruz End: Crossing with Praia de Angeiras Avenue, next to the Roman Tanks for Fish Salting Length: 970 metres Access: Nó de Lavra Access; Beach GPS coordinates: Beginning: N 41.261911 0 -8.707321 End: N 41.260227 0 -8.723672 Location: Miranda do Douro Beginning: Sendim End: Duas Igrejas Length: 15,000 metres approximately Access: Roads - IC5, N221, EM's GPS coordinates: Beginning: N 41.372498 0 -6.41838 End: N 41.473353 0 -6.35604

The deactivation of the Sabor (Pocinho-Duas Igrejas) railway line in 1988 intensified the degradation of a fabulous heritage which took vears to raise. At the end of 2011, REFER and the City Hall of Miranda do Douro signed a concession agreement to build a rail trail, between the Stations of Sendim and Duas Igrejas, in an extension of 15 kilometres, similar to the already active rail trail of the municipality of Torre de Moncorvo. At the same time. protocols were signed to recover the buildings at the stations (Sendim and Duas Igrejas) and the railroad stop (Fonte Aldeia), thus encouraging the will to make these places iconographic

SABOR RAIL TRAIL - SENDIM SECTION - DUAS IGREJAS MIRANDA DO DOURO



symbols of the northeast of the region once again. In the specific case of Miranda do Douro, it is intended that the rail trail and all the buildings associated with it actually enhance the rich cultural heritage, the gastronomy, the arts and crafts. the agriculture and the local language alike. The fact that the entire rail trail section is part of the Douro International Natural Park also promotes tourism in its various forms.



Bicycle Storage and Parking

Locations Casa de Turismo Rural "L Curral de Tiu Pino" Rua da Frágua tel.: 273 739 679

Casa de Turismo Rural "La Tenerie" Rua da Frágua tel.: 273 738 006 / 927 820 005 964 827 511

Bike Rental and Repair

Stand Irmão Ferreira Rua da Presa, Sendim tel.: 273 739 428

Casa Cristal Rua do Mercado, Miranda do Douro tel.: 273 431 225

Casa de Turismo Rural "L Curral de Tiu Pino" Rua da Frágua tel.: 273 739 679

Casa de Turismo Rural "La Tenerie"

Rua da Frágua tel.: 273 738 006 / 927 820 005 964 827 511

Fauna/Birdwatching

Wild cat, roe deer, vultures (griffon and Egyptian), European eyed lizard, common genet and black stork.

Flora

Oak, holm oak, cork oak, juniper, terebinth and rosemary

Parks/Nature Reserves

Natural Park of the International Douro

Tourist Attractions

"Castros" (hill forts) Viewpoints Solhapa Rock Shelter Church and wayside cross of Malhadas Carreirão das Arribas, Pisões Castle and Church of Miranda do Douro

Gastronomy and Wines

Steak à la Mirandesa, coal-roasted lamb, roast codfish and "enchidos" (typical Portuguese smoked sausages). Mirandesa sweet bread. Local wine.

Festivities and Events

Interceltic Festival of Sendim, first weekend of August Nossa Senhora do Naso Festivities-Póvoa, 6th until the 8th of September Santa Bárbara's Festivities -Sendim, first week of August Santa Bárbara's Festivities -Miranda do Douro, third week of August



Closest Health Centre/Hospital Unidade Hospitalar de Mirandela Centro Hospitalar do Nordeste, EPE 5370-210 Mirandela tel.: 278 260 500

Fauna/Birdwatching

Rabbit, hare, fox, song thrush and partridge.

Flora

Olive tree, cork oak, poplar, alder, willow, broom and common gum cistus.

Picnic Parks

Mirandela Picnic Park

Parks/Nature Reserves

Vale do Tua Natural Regional Park Natura 2000 Network - Site of Community Importance of Romeu Tourist Attractions Campsite Cultural Heritage of the city and municipality of Mirandela Green areas Pedestrian Route: PR2 - Entre Rios Track Public Outdoor Swimming Pool

Gastronomy and Wines

Alheira (typical sausage) from Mirandela, PDO Olive Oil from Trás-os-Montes and PDO wines.

Festivities and Events

Flavour Festival of the "Azeite Novo" (New Olive Oil), January Nomad Gardens, May Nossa Senhora do Amparo and City Festivities, 25th of July until the first weekend of August Santo Estevão's Festivity/Caretos Festivity, Vila de Torre de Dona Chama. 25th and 26th of December



MIRANDELA CYCLE Track Mirandela

The cycle track starts at the Maravilha Roundabout (northern sector of the city of Mirandela) and continues along Rua da Maravilha until the Três Rios Maravilha Campsite. Throughout this path you can admire the natural landscape, which includes cultivated fields and the confluence of the rivers Tuela and Rabaçal that give origin to the Tua river. Location: Mirandela Beginning: Rotunda da Maravilha (Roundabout) End: Três Rios Maravilha Campsite Length: 2,000 metres Access: A4 Motorway GPS coordinates: Beginning: N 41.496859 0 -7.182204 End: N 41.509242 0 -7.196418

Closest Health Centre/Hospital

Centro de Saúde ULSAM, Monção Unidade de Cuidados na Comunidade, Monção Hospital de Santa Luzia, Viana de Castelo (ULSAM, EPE)

Fauna/Birdwatching

Grey heron (arfes cinera), black kite (milvus migrans), black stork (ciconia nigra) and wild duck (anas platyrhynchos). On the riverside, you can see amphibians such as the midwife toad (alytes obstetricans), Iberian frog (rana iberica) and Perez's frog or green frog (rana perezi).

Flora

Alder (alnus glutinosa), box elder (acer negundo), sycamore (acer pseudoplatanus), common white birch (betula alba), European nettle tree(celtis australis), Monterey cypress (cupressus macrocarpa), Italian cypress tree (cupressus sempervirens, raywood (fraxinus angustifolia), common ash (fraxinus excelsior), honey locust (*gleditsia triacanthus*), bay laurel (laurus nobilis), oriental plane tree (platanus orientalis). grey poplar (populus canescens), Lombardy poplar (populus nigra "italica"), aspen (populus tremula), red oak (quercus rubra), wild cherry tree (prunus avium), white

willow (salix alba), grey willow (salix atrocinerea), willow (salix babylonica), rowan or mountain ash (sorbus aucuparia), swamp cypress tree (taxodium distichum), honeysuckle (lonicera japonica), common grape vine (vitis vinifera subsp. sylvestris).

Picnic Parks

Picnic Park, Lapela Nossa Senhora da Cabeça Picnic Park, Cortes Caldas Picnic Park, Vila - Monção

Parks/Nature Reserves Natura 2000 Network

Tourist Attractions

Castle Keep of Lapa Castle or Torre de Lapela Museum (NM) Fisheries of the Minho River. Cortes, Troporiz and Lapela: small constructions made with old stone International River Course of Minho, Cortes, Troporiz and Lapela Nossa Senhora da Cabeça Chapel and Railroad Stop, Cortes Customs office. Lodeira: nowadays headquarters of the ASPEA Nucleus of Moncão - Centre of Environmental Education. Observation and Interpretation of Riparian Nature Walls of Moncão and Historic Centre Alvarinho Wine Museum



City Archive Monção Thermal Spa

Gastronomy and Wines

Lamprey and lamb à la Monção Typical desserts: Barrigas de freira, roscas, rosquilhos and papudos. Alvarinho Vinho Verde wine.

Festivities and Events

Lamprey Rally, last weekend of February Coca (Dragon) and Corpus Christi Festivity, 60 days after Easter Alvarinho Wine Fair, 1st weekend of July Lamb à la Monção Festival, first and second weekend of October

The railway section that connected Monção to Valença was deactivated several years ago, suffering a progressive degradation due to the lack of use. The Municipalities of Monção and Valença signed protocols with REFER so that a rail trail would be built for bike rides and walks in the referred section. Along the track, the interpretation panels and all the signage provide the necessary elements so that its users, even without guides, can understand the existing cultural, natural and

landscape resources. The rail trail allows visitors to walk through vineyards, cultivated fields and a close view and contact with the Minho River. The morphology of the land enabled the construction of some viewpoints with panoramic views over the river and meadows. The fisheries, the beaches and the river islands, which are part of the Natura 2000 Network and all the built heritage are enriching complements for those who chose to go for a walk or a bike ride.

MINHO RIVER RAIL Trail Monção



(Valenca)

Location: Moncão - Valenca Beginning: Pedra Furada, Vila -Moncão End: Casa da Linha, in Ponte Seca, Valença Length: 17,000 metres Access: it begins in Monção, at Pedra Furada, in access to "Porta de Salvaterra" (one of the five gates of Monção's bastion fortress) and continues toward Valenca, coming across the Valencian route at the border of the two municipalities, between Lapela and Friestas. Other accesses associated with Monção: in Lodeira, in the old pier, next to Quinta da Barca and in Nossa Senhora da Cabeca railroad stop in Cortes GPS coordinates: Beginning: 42° 4'49.51"N 8°29'6.78"W (Moncão) End: 42°2'87.69"N 8°6'36 71"W

OLIVEIRA DE Azeméis cycle Track Oliveira de Azeméis



Location: Oliveira de Azeméis Educational and Sports Area Beginning: Largo Adília Alegria End: Oliveira de Azeméis Sports Area Length: 1,000 metres Access: Avenida Ferreira de Castro and Oliveira de Azeméis Sports Area GPS coordinates: Beginning: N 40.834793 0 -8.480890 End: N 40.832873 0-8.483838

This cycle track next to the school and sports area is the first of thirteen cycle tracks designed to favour the connection between the main city facilities, since Oliveira de Azeméis considers that the mobility policies are part of the solution that can fix the city's alternative transportation issues. To promote the cycle track network, there is a bicycle sharing system, made of 20 vehicles - the Biclaz (urban bicycles with electric



assistance) and three parking areas with automatic management and monitoring, located near the City Hall in Largo da República, next to the Interactive Tourist Shop, in the city square and next to the public swimming pools.

Largo do Riso Terra 3720-275 Oliveira de Azeméis tel.: 256 600 800 e-mail: cadmin@hdoazemeis.min-saude.pt

Centro Hospitalar Entre Douro e Vouga, EPE

Fauna/Birdwatching Banks of the Caima River

Flora Banks of the Caima River

Picnic Parks

Bicycle Storage and Parking

Oliveira de Azeméis City Hall

Interactive Tourist Shop of Oliveira

Public Swimming pools of Oliveira

Closest Health Centre/Hospital

Hospital São Miguel de Oliveira de

Centro de Saúde Oliveira de

R. Marquês de Abrantes

3720 Oliveira Azeméis

tel.: 256 664 070

Locations

de Azeméis

de Azeméis

Azeméis

Azeméis

La Salette Park Mill Theme Park Cercal Urban Park/Leisure area of Pedregulhal

Parks/Nature Reserves

La Salette Park Mill Theme Park

Tourist Attractions

La Salette Park Mill Theme Park Banks of the Caima River Regional Museum of Oliveira de Azeméis Historic Centre of Oliveira de Azeméis Historic Centre of Pinheiro da Bemposta Ferreira de Castro House Museum



Regional House Museum of Cucujães

Gastronomy and Wines

"Pão de UI" (traditional bread), "regueifa de UI" (traditional sweet bread), "canoco de UI" (traditional bread), "papas de São Miguel" (thick delicacy with pork, wine and garlic), "arroz de ossos d'assuã" (spinal vertebrae rice: pork loin and lean trimmings), pork rice. Typical sweets (beijinhos de Azeméis, zamacóis), cinnamon cake and cornbread, "rabanadas de pão de UI" (traditional French toast), custard.

Festivities and Events

Old Fashion Style Market, May White Night, September "Há Festa na Aldeia" Festival, September La Salette Festivities, first Sunday until the second Monday of August

110 I NORTHERN PORTLIGAL





FREAMUNDE CITY PARK GREENWAY PAÇOS DE FERREIRA



Bicycle Storage and Parking Locations Urban Park of Freamunde

Closest Health Centre/Hospital Unidade de Saúde de Freamunde Praca 19 de Abril

Praça 19 de Abril 4590-295 Freamunde tel.: 255 880 500

Centro de Saúde de Paços de Ferreira Rua Rainha D. Leonor, nº107 4580-612 Paços de Ferreira tel.: 255 962 506

Fauna/Birdwatching

Ducks, geese and other kinds of

birds and fishes in the Freamunde Leisure Park.

Picnic Parks

The Freamunde Leisure Park is equipped with stone tables and benches, barbecue structure, a support bar and a WC.

Parks/Nature Reserves

Freamunde Leisure Park

Tourist Attractions

Santo António's Chapel São Francisco's Chapel Freamunde Leisure Park Sport Fishing Track **Gastronomy and Wines** Capon à la Freamunde.

Festivities and Events

St. Anthony (Santo António), 13th of June Sebastianas, Festivities in honour of St. Sebastian, second weekend of July Festivity dedicated to the Immaculate Conception (Imaculada Conceição), 8th of December Santa Luzia (Capons Fair), 13th of December The Leisure Park, located in the heart of the city of Freamunde, has an area of 10 thousand square metres and several important structures, such as a greenway that covers almost two kilometres and surrounds a great area of the park. The natural environment attracts people who enjoy fishing on the river that runs through the park and all those looking for the perfect place to practice sports, rest or just have a

Location: Freamunde City Park Beginning: Rua do Parque da cidade de Freamunde End: Rua do Parque da cidade de Freamunde Length: 2,000 metres Access: City Centre GPS coordinates: Beginning: N 41.28625 0 -8.339191 End: N 41.282044 0 -8.337213

picnic.







CITY OF PAREDES CYCLE TRACK PAREDES



Bicycle Storage and Parking Locations

Five parking locations: José Guilherme Park/Square República Avenue City Park Largo da Feira (Fair Complex) School area of Paredes

Closest Health Centre/Hospital

Hospital Padre Américo Vale do Sousa Lugar do Tapadinho 4560-162 Guilhufe - Penafiel tel.: 255 714 000 Hospital da Misericórdia de Paredes Rua Elias Moreira Neto 4580-085 Paredes tel.: 255 780 310

Centro de Saúde de Paredes Avenida Comendador Abílio Seabra, nº 104 4580-029 Paredes tel.: 255 782 318

Picnic Parks Sobreira Picnic Park

Parks/Nature Reserves

Senhora do Salto Park, Aguiar de Sousa Rio Ferreira Park, Rebordosa and Lordelo Paredes City Park

Tourist Attractions

Art works of the Public Art Circuit Music Conservatory Public Library Mother Church of Paredes José Guilherme Park/Square House of Culture Paredes City Park

Gastronomy and Wines

Kid roasted in a wood-fired oven with oven rice, "sopa seca" (typical dessert). Cavaco (typical dessert). Local Vinho Verde wine

Festivities and Events

Paredes City's festivities in honour of Divino Salvador, third weekend of July Rebordosa City's festivities in honour of S. Miguel, first Sunday of July Lordelo City's festivities in honour of the Patron Saviour, last Sunday of July Nossa Senhora dos Chãos Festivity, 7th and 8th of September This route covers the whole area of the city of Paredes, allowing users to move through various locations in the city centre in a sustainable way. At the same time, users can also enjoy the visiting the main points of interest, such as the art works all over the city and the architectural heritage. Location: Paredes Beginning and End: Circular. The entire urban perimeter of the city Length: 22,000 metres Access: Anywhere in the city GPS coordinates: Beginning: 41°12'38,227"N 8°19'19,712"W End: 41°12'19,114"N 8°20'30,766"W



RIVERSIDE GREENWAY PESO DA RÉGUA

Location: Peso da Régua Beginning: Junqueira Pier End: Salgueiral Length: 2,233 metres Access: N108 Road or Avenida do Douro GPS coordinates: Beginning: N 41.155954 0 -7.782666 End: N 41.160063 0 -7.805023

Peso da Régua Riverside Greenway is the result of the urban regeneration operation known as Frente Douro. Tt offers a very pleasant route along the Douro River, which bathes the city, and is used by cyclists and pedestrians who want to enjoy nature or practice sports. The riverside area crossed by the greenway has an enormous environmental and landscape value, set in an area classified as a UNESCO World Heritage Site and from where it is possible to glimpse the Metallic Bridge and access the Douro Museum.





Bicycle Storage and Parking Locations

Bike parking area in both extremities of the greenway and in the railway station

Closest Health Centre/Hospital

Centro Hospitalar de Trás-os-Montes e Alto Douro Hospital D. Luiz I Praceta Delfim Ferreira 5054-001 Peso da Régua tel.: 254 320 430 e-mail: geral@chtmad.min-saude.pt

Unidade de Cuidados de Saúde Personalizados do Peso da Régua Rua Dr. José de Sousa Pereira 5050-275 Peso da Régua tel.: 254 312 050 e-mail: cspregua@srsvilareal. min-saude.pt

Fauna/Birdwatching

Grey heron (arfes cinera), black kite (milvus migrans), black stork (ciconia nigra) and mallard or wild duck (anas platyrhynchos). On the riverside, you can see amphibians such as the midwife toad (alytes obstetricans), Iberian frog (rana iberica) and Perez's frog or green frog (rana perezi).

Flora

Alder (alnus glutinosa), box elder (acer negundo), sycamore (acer pseudoplatanus), common white birch (betula alba), European nettle tree (celtis australis), Monterev cypress (cupressus *macrocarpa*), Italian cypress tree (cupressus sempervirens, raywood (fraxinus angustifolia), common ash (*fraxinus excelsior*), honey locust (gleditsia triacanthus), bay laurel (laurus nobilis), oriental plane tree (platanus orientalis), grey poplar (populus canescens), Lombardy poplar (populus nigra "italica"), aspen (populus tremula), red oak (auercus rubra), wild cherry tree (prunus avium), white willow (salix alba), grey willow (salix atrocinerea), willow (salix

babylonica), rowan or mountain ash (sorbus aucuparia), swamp cypress tree (taxodium distichum), honeysuckle (lonicera japonica), common grape vine (vitis vinifera subsp. sylvestris).

Picnic Parks

Junqueira Pier

Tourist Attractions

Douro Museum Riparian Area Casa do Douro (Port and Douro Wines Institute) Cruzeiro Chapel Railway Station Metallic Bridge Cais de Mercadorias (Pier) World Heritage Landscape

Gastronomy and Wines

Kid roasted in the oven with rice, rice with "moira" (typical Portuguese sausages) and turnip greens sauce, pork entrails, onion soup with "moira". Custard and "rebuçados da Régua" (sweets). PDO Douro wines (red, white and rosé) and Port wine.

Festivities and Events

Francesinhas Festival (Portuguese sandwich originally from Porto), first week of August; Festivities in honour of Nossa Senhora do Socorro, 14th, 15th and 16th of August; Douro Book Fair, May; Harvest Feast, September.



Location: Ponte da Barca Beginning: Public Swimming Pools Complex End: Vila Nova de Muía Length: 1,000 metres Access: N203 Road GPS coordinates: Beginning: N 41.808348 0 -8.415205 End: N 41.807180 0 -8.403313 A section connecting the small town and the roundabout with access to N203 road, following the course of the Lima River for cyclists and pedestrians, skates, scooters, among others.

Accessibility for People with Reduced Mobility

Access for people with reduced mobility

Bicycle Storage and Parking Locations Public Swimming Pools

Bike Rental and Repair Aktiva Natura

tel.: 916 336 628 www.aktivanatura.com

Planeta Lima tel.: 966 319 263 www.planetalima.com



Closest Health Centre/Hospital Centro de Saúde de Ponte da Barca Rua Francisco Sá Carneiro tel.: 258 452 134

Fauna/Birdwatching

Grey heron, kingfisher and otter

Flora Riparian

Picnic Parks Lima river Coastal Road, Santa Rita

Parks/Nature Reserves Peneda Gerês National Park

Tourist Attractions

Town of Ponte da Barca Public Swimming pools Lima river Coastal Road River Beach Vila Nova de Muía Monastery Lima river

Gastronomy and Wines

Grilled steak of "barrosā" veal, "sarrabulho" rice (a sort of porridge with shredded pork meat and blood), steak à la Terras da Nóbrega, "papas de sarrabulho" (a sort of porridge with shredded pork meat and blood), roast kid, lamprey, "Cozido à portuguesa" (boiled varieties of meat, potatoes, smoked sausages and kale). Honey French toasts, orange "queijadas" (traditional pastry), "magalhães" (typical sweet). Vinho Verde wine (white, red and rosé).

Festivities and Events

S. Bartolomeu Pilgrimage, from 19th until the 24th of August Celtic Folk Festival, July Christmas Market, December Honey Fair, 22nd of December











Bike Rental and Repair

Aktiva Natura tel.: 916 336 628 www.aktivanatura.com

Planeta Lima tel.: 966 319 263 www.planetalima.com

Closest Health Centre/Hospital

Centro de Saúde de Ponte da Barca Rua Francisco Sá Carneiro tel.: 258 452 134

Parks/Nature Reserves

Peneda Gerês National Park Picnic Parks Fonte Santa (Holy Fountain)

Fauna/Birdwatching Grey heron, kingfisher and otter

Flora Riparian

Tourist Attractions

Town of Ponte da Barca Bravães Monastery Fonte Santa (Holy Fountain) Banks of the Lima River Bemposta, Lavradas, Dams, Fishing

Gastronomy and Wines

Grilled steak of "barrosā" veal, "sarrabulho" rice (a sort of porridge with shredded pork meat and blood), steak à la Terras da Nóbrega, "papas de sarrabulho" (a sort of porridge with shredded pork meat and blood), roast kid, lamprey, "Cozido à portuguesa" (boiled varieties of meat, potatoes, smoked sausages and kale). Honey French toasts, orange "queijadas" (traditional pastry) and "magalhães" (typical sweet). Vinho Verde wine (white, red and rosé).

Festivities and Events

S. Bartolomeu Pilgrimage, from 19th until the 24th of August Celtic Folk Festival, July Christmas Market, December Honey Fair, 22nd of December



Following along the banks of the Lima River, the section comprising the Dams of the Lima River Greenway connects the towns of Ponte da Barca and Ponte de Lima, thus offering users the chance to admire an exceptional green setting by the river, where it's possible to see several specimens of wildlife almost everywhere. Location: Ponte da Barca Beginning: Campo da Feira End: Ponte de Lima Length: 16,700 metres Access: Lima river Coastal Road GPS coordinates: Beginning: N 41.806685 0 -8.424773 End: N 41.771871 0 -8.584513

120 | NORTHERN PORTUGAL

Bike Rental and/or Repair

A Benda Rua Beato Francisco Pacheco, nº53 4990-075 Ponte de Lima tel.: 963 746 015 e-mail: lojaabenda@gmail.com

Adrenalina Bikes Rua General Norton de Matos, nº547 4990-118 Ponte de Lima tel.: 969 086 153 e-mail: adrenalinaptl@gmail.com

In Mountain

Largo de S. João, nº87 e 89 4990-049 Ponte de Lima tel.: 965 693 021 e-mail: dugamcoelho@gmail.com

Lima Bike

Loteamento de São Gonçalo, lote 1 - Loja B 4990-150 Arcozelo Ponte de Lima tel.: 258 742 167/963168292 e-mail: filipemachadounipessoal@ gmail.com

Rocha e Soares Rua General Norton Matos, nº296 4990-118 Ponte de Lima tel.: 258 942 723 e-mail: geral@rocha-soares.com www.rocha-soares.com

Viv'Experiencia Mercado Municipal Rua 5 de Outubro 4990-028 Ponte de Lima tel.: 913 348 813 e-mail: geral@vivexperiencia.pt

Closest Health Centre/Hospital

Centro de Saúde de Ponte de Lima Urb. Olho Marinho 4990-145 Ponte de Lima tel.: 258 909 280 e-mail: csplima@csplima.min-saude.pt

Extensão de Saúde S. Martinho da Gandra, Ponte de Lima Terreiro, Gandra 4990-643 Ponte de Lima tel.: 258 948 623

Hospital Conde de Bertiandos -Ponte de Lima (Unidade Local de Saúde do Alto Minho, EPE) Largo Conde de Bertiandos 4990-041 Ponte de Lima tel.: 258 909 500 e-mail: administracaopl@ulsam. min-saude.pt www.ulsam.min-saude.pt

Fauna/Birdwatching

Birds: least grebe, mallard or wild duck, cormorant, grey heron, white egret, little bittern, kingfisher, snipe, seagull, jay, song thrush, blackbird, Eurasian blue tit, azure jay and common magpie. Mammals: otter, American bison, Pyrenean desman, fox, common genet and beech marten. Reptiles: grass snake, viperin snake, European eyed lizard and Iberian emerald lizard or Schreiber's green lizard. Amphibians: green frog, common toad, fire salamander, gold-striped salamander and marbled newt. Fishes: twaite shad, shad, salmon, barbel, European chub, bogue, bermejuela, brown trout, eel and sea lamprey.

Flora

Alder, willow, English oak, ash tree, alder buckthorn and vine. Water plants: ranunculus and water lilly.

Picnic Parks

Arnado Picnic Park Souto de Bertiandos's Picnic Park Veiga de Fontão (meadow) Fontão's Picnic Park

Parks/Nature Reserves

Protected Landscape Area of the Bertiandos and São Pedro de Arcos Lagoons

Tourist Attractions

Roman-gothic Bridge Santo António da Torre Velha's Church Guardian Angel Church Lima river International Garden Festival



Nautical Club Bertiandos Manor House Protected Area of the Bertiandos and São Pedro de Arcos Lagoons Veiga de Bertiandos and Fontão (meadows)

Gastronomy and Wines

"Sarrabulho" rice (a sort of porridge with shredded pork meat and blood), lamprey à la Bordalesa, onion stew codfish. Custard. Vinho Verde wine from Ponte de Lima (Loureiro and Vinhão's grape varieties).

Festivities and Events

"Feiras Novas", second weekend of September "Vaca das Cordas", on the day before the Corpus Christi Holiday Horse Fair, June or July Fortnightly Fair, Mondays

LAGOAS GREENWAY Ponte de Lima



The Lagoas' greenway section connects the town to Silvareira Creek, in Fontão, Tt starts on the right riverbank, next to the Roman-Gothic bridge, passes near the statue of Decius Brutus, the leading figure of the legend of the Lethes River and continues surrounded by the beautiful background of the historic centre and the plane tree avenue. Right before the Nossa Senhora da Guia Bridge, you will find the facilities of the Nautical Club and the International Garden Festival. The greenway continues towards Bertiandos, and as it reaches a small pier the Bertiandos Manor House and its vineyard come into view. Nearby you

Location: Ponte de Lima Beginning: Arcozelo, next to Santo António's Church and the Old Tower End: Fontão, where the Silvareira Creek drains Length: 9.01 km Access: By foot, on a bike and or on horseback along the riparian area GPS coordinates: Beginning: N 41.769419 0 -8.587592 End: N 41.734372 0 -8.664416

can find one of the entrance gates of the Protected Area and Wetlands of International Interest of Bertiandos and S. Pedro d'Arcos Lagoons, an important space for nature conservation and biodiversity. The greenway stretches until the leisure area of Souto de Bertiandos. where it slightly drifts from the bank towards the Estorãos River crossing. It then continues until the Silvareira Creek - where it crosses the municipality of Viana do Castelo - and is surrounded by the agricultural landscape where the corn is king in the spring and summer.

Bike Rental and/or Repair

A Benda Rua Beato Francisco Pacheco, nº53 4990-075 Ponte de Lima tel.: 963 746 015 e-mail: lojaabenda@gmail.com

Adrenalina Bikes Rua General Norton de Matos, nº547 4990-118 Ponte de Lima tel.: 969 086 153 e-mail: adrenalinaptl@gmail.com

In Mountain Largo de S. João, nº 87 e 89 4990-049 Ponte de Lima tel.: 965 693 021 e-mail: dugamcoelho@gmail.com

Lima Bike

Loteamento de São Gonçalo, lote 1 - Loja B 4990-150 Arcozelo Ponte de Lima tel.: 258 742 167/963 168 292 e-mail: filipemachadounipessoal@ gmail.com

Rocha e Soares Rua General Norton Matos, nº296 4990-118 Ponte de Lima tel.: 258 942 723 e-mail: geral@rocha-soares.com

Viv'Experiencia Mercado Municipal

www.rocha-soares.com

Rua 5 de Outubro 4990-028 Ponte de Lima tel.: 913 348 813 e-mail: geral@vivexperiencia.pt

Closest Health Centre/Hospital

Centro de Saúde de Ponte de Lima Urb. Olho Marinho 4990-145 Ponte de Lima tel.: 258 909 280 e-mail: csplima@csplima.min-saude.pt

Extensão de Saúde de Refóios do Lima, Ponte de Lima Lugar de Mosteiro 4990-706 Refoios do Lima tel.: 258 947 145

Hospital Conde de Bertiandos -Ponte de Lima (Unidade Local de Saúde do Alto Minho, EPE) Largo Conde de Bertiandos 4990-041 Ponte de Lima tel.: 258 909 500 e-mail: administracaopl@ulsam. min-saude.pt www.ulsam.min-saude.pt

Fauna/Birdwatching

Birds: least grebe, mallard or wild duck, cormorant, grey heron, white egret, little bittern, kingfisher, snipe, seagull, jay, song thrush, blackbird, tit, azure jay, common magpie. Mammals: otter, American bison, Pyrenean desman, fox, common genet and beech marten. Reptiles: grass snake, viperin snake, European eyed lizard and Iberian emerald lizard or schreiber's green lizard. Amphibians: green frog, common toad, fire salamander, gold-striped salamander and marbled newt. Fishes: twaite shad, shad, salmon, barbel, European chub, bogue, bermejuela, brown trout, eel and sea lamprey.

Flora

Ash tree, willow, alder, oak, chestnut tree, olive tree and laurel. Water plants: ranunculus and water lilly.

Picnic Parks

Arnado Picnic Park Garrida Pier Picnic Park

Parks/Nature Reserves

Protected Landscape Area of the Bertiandos and São Pedro de Arcos Lagoons

Tourist Attractions

Roman-gothic Bridge Santo António's Church Guardian Angel Church Arnado Park Labruja river Observation Post Lima river Garrida Pier



Gastronomy and Wines

"Sarrabulho" rice (a sort of porridge with shredded pork meat and blood), lamprey à la Bordalesa, onion stew codfish. Custard. Vinho Verde wine from Ponte de Lima (Loureiro and Vinhão's vine varieties).

Festivities and Events

"Feiras Novas", second weekend of September "Vaca das Cordas", on the day before the Corpus Christi Holiday Horse Fair, June or July Fortnightly Fair, Mondays LARANJAS GREENWAY PONTE DE LIMA



The section of Laranjas connects the village to the Garrida pier, in Refoios do Lima. It begins on the right riverbank. next to the Roman-Gothic bridge, passes near the 14th-century Guardian Angel Chapel and approaches the Arnado Park, located on the left and definitely worth visiting so as to admire the remarkable set of gardens of different artistic styles. The section stretches across the beautiful specimens of linden trees, towards the bridge that crosses the Labruja River. From there you can get a glimpse of the fauna observation post of the Lima river.

Beginning: Arcozelo, next to Santo António da Torre Velha's Church End: Refóios, Garrida Pier Length: 5,004 metres Access: By foot, by bike or on horseback along the riverside GPS coordinates: Beginning: N 41.769419 0 -8.587592 End: N 41.78171 0 -8.540039

Location: Ponte de Lima

The rest of the path, which is followed the Lima river's riparian gallery, continues until it reaches Refois do Lima, giving the route a pleasant freshness. It ends at the Garrida pier, where the beauty of the place is associated with the sound of artificial fishing water that seeks to limit the passage of the lamprey, in its route to the spawning, thus facilitating its capture. Nearby, the greenway continues and crosses into the territory of Arcos de Valdevez.



VEIGAS GREENWAY PONTE DE LIMA



Location: Ponte de Lima Beginning: Ponte de Lima -Sebastião Sanhudo Garden, close to Alameda de S. João End: Vitorino das Donas Pier Access: By foot, by bike or on horseback along the riparian area of the Lima river; town and meadows GPS coordinates: Beginning: N 41.768844

Beginning: N 41.768844 O -8.584684 End: N 41.729211 O -8.665028

The Veigas (meadows) section) connects the village and the Vitorino das Donas pier. It begins on the left riverbank, next to the Roman-Gothic bridge, not very far from "Largo de Camões" square. It continues along 25 de Abril sidewalk, passing by São Paulo's Tower and the Cadeia Velha Tower. Tt crosses the magnificent avenue of plane trees and stops next to Nossa Senhora da Guia Chapel, dating from the 17th century. Then, the section passes under the bridge and continues until it reaches the meadows of Correlhã, Seara and Vitorino das Donas. On the way, it crosses the Trovela river. In the meadows (veigas) - designation given to the fertile and flat lands

located in the area adjacent to the edges of the watercourses - agriculture is the main human activity. Here, it is common to see farmers carrying out their work and numerous fauna species can also be found. About a kilometre after the Vitorino das Donas pier, the greenway continues across the lands of the municipality of Viana do Castelo.

Bike Rental and/or Repair

A Benda Rua Beato Francisco Pacheco, nº53 4990-075 Ponte de Lima tel.: 963 746 015 e-mail: lojaabenda@gmail.com

Adrenalina Bikes Rua General Norton de Matos, nº547 4990-118 Ponte de Lima tel.: 969 086 153 e-mail: adrenalinaptl@gmail.com

In Mountain

Largo de S. João, nº 87 e 89 4990-049 Ponte de Lima tel.: 965 693 021 e-mail: dugamcoelho@gmail.com

Lima Bike

Loteamento de São Gonçalo, lote 1 - Loja B 4990-150 Arcozelo Ponte de Lima tel.: 258 742 167/963 168 292 e-mail: filipemachadounipessoal@

Rocha e Soares

gmail.com

Rua General Norton Matos, nº296 4990-118 Ponte de Lima tel.: 258 942 723 e-mail: geral@rocha-soares.com www.rocha-soares.com

Viv'Experiencia Mercado Municipal Rua 5 de Outubro 4990-028 Ponte de Lima tel.: 913 348 813 e-mail: geral@vivexperiencia.pt

Closest Health Centre/Hospital

Centro de Saúde de Ponte de Lima Urb. Olho Marinho 4990-145 Ponte de Lima tel.: 258 909 280 e-mail: csplima@csplima.min-saude.pt 'Hospital Conde de Bertiandos -Ponte de Lima (Unidade Local de Saúde do Alto Minho, EPE) Largo Conde de Bertiandos 4990-041 Ponte de Lima tel.: 258 909 500 e-mail: administracaopl@ulsam. min-saude.pt www.ulsam.min-saude.pt

Fauna/Birdwatching

Birds: least grebe, mallard or wild duck, cormorant, grey heron, white egret, little bittern, kingfisher, snipe, seagull, jay, song thrush, blackbird, tit, azure jay and common magpie.

Mammals: otter, American bison, Pyrenean desman, fox, common genet and beech marten. Reptiles: grass snake, viperin snake, European eyed lizard and Iberian emerald lizard or Schreiber's green lizard. Amphibians: green frog, common toad, fire salamander, gold-striped salamander and marbled newt. Fishes: twaite shad, shad, salmon, barbel, European chub, bogue, bermejuela, brown trout, eel and sea lamprev.

Flora

Ash tree, willow, alder, oak, chestnut tree, olive tree and laurel. Water plants: ranunculus and water lilly.

Parks/Nature Reserves

Protected Landscape Area of the Bertiandos and São Pedro de Arcos Lagoons

Picnic Parks

Correlhã Meadow Picnic Park Vitorino das Donas Pier Picnic Park

Tourist Attractions

Roman-Gothic Bridge Largo de Camões (Camões Square) S. Paulo's Tower and Cadeia Velha Tower Terceiros Museum Avenida dos Plátanos Nossa Senhora da Guia Chapel Lima river Agroforestry Mosaics Vitorino das Donas Pier

Gastronomy and Wines

"Sarrabulho" rice (a sort of porridge with shredded pork meat and blood), lamprey à la Bordalesa, onion stew codfish. Custard. Vinho Verde wine from Ponte de Lima (Loureiro and Vinhão's grape varieties).

Festivities and Events

"Feiras Novas", second weekend of September "Vaca das Cordas", on the day before the Corpus Christi Holiday Horse Fair, June or July Fortnightly Fair, Mondays

Bike Rental and/or Repair

A Benda Rua Beato Francisco Pacheco, nº53 4990-075 Ponte de Lima tel.: 963 746 015 e-mail: lojaabenda@gmail.com

Adrenalina Bikes Rua General Norton de Matos, nº547 4990-118 Ponte de Lima tel.: 969 086 153 e-mail: adrenalinaptl@gmail.com

In Mountain Largo de S. João, nº87 e 89 4990-049 Ponte de Lima tel.: 965 693 021 e-mail: dugamcoelho@gmail.com

Lima Bike Loteamento de São Goncalo, lote 1

Loja B 4990-150 Arcozelo Ponte de Lima tel.: 258 742 167/963 168 292 e-mail: filipemachadounipessoal@ gmail.com

Rocha e Soares

Rua General Norton Matos, nº296 4990-118 Ponte de Lima tel.: 258 942 723 e-mail: geral@rocha-soares.com www.rocha-soares.com

Viv'Experiencia Mercado Municipal Rua 5 de Outubro 4990-028 Ponte de Lima tel.: 913 348 813 e-mail: geral@vivexperiencia.pt

Closest Health Centre/Hospital

Centro de Saúde de Ponte de Lima Urb. Olho Marinho 4990-145 Ponte de Lima tel.: 258 909 280 e-mail: csplima@csplima.min-saude.pt

Extensão de Saúde S. Martinho da Gandra, Ponte de Lima Terreiro, Gandra 4990-643 Ponte de Lima tel.: 258 948 623

Hospital Conde de Bertiandos -Ponte de Lima (Unidade Local de Saúde do Alto Minho, EPE) Largo Conde de Bertiandos 4990-041 Ponte de Lima tel.: 258 909 500 e-mail: administracaopl@ulsam. min-saude.pt www.ulsam.min-saude.pt

Fauna/Birdwatching

Birds: least grebe, mallard or wild duck, cormorant, grey heron, white egret, little bittern, kingfisher, snipe, seagull, jay, song thrush, blackbird, tit, azure jay and common magpie. Mammals: otter, American bison, Pyrenean desman, fox, common genet and beech marten. Reptiles: grass snake, viperin snake, European eyed lizard and Iberian emerald lizard or Schreiber's green lizard. Amphibians: green frog, common toad, fire salamander, gold-striped salamander and marbled newt. Fishes: twaite shad, shad, salmon, barbel, European chub, bogue, bermejuela, brown trout, eel and sea lamprey.

Ash tree, willow, alder, oak, chestnut tree, olive tree and laurel. Water plants: ranunculus and water lilly.

Picnic Parks

Flora

Cucas Picnic Park Gemieira Picnic Park Gemieira Mills Picnic Park Cais de S. Martinho Picnic Park (S. Martinho's Pier)

Parks/Nature Reserves

Protected Landscape Area of the Bertiandos and São Pedro de Arcos Lagoons

Tourist Attractions

Roman-Gothic Bridge Alameda de S. João (Avenue) S. João's Chapel Expolima



Observation Post Lima river Ribeira Lime kiln Gemieira Mills River leisure area of São Martinho da Gandra

Gastronomy and Wines

"Sarrabulho" rice (a sort of porridge with shredded pork meat and blood), lamprey à la Bordalesa, onion stew codfish. Custard. Vinho Verde wine from Ponte de Lima (Loureiro and Vinhão's vine varieties)

Festivities and Events

"Feiras Novas", second weekend of September; "Vaca das Cordas", the day before the Corpus Christi Holiday; Horse Fair, June or July; Fortnightly Fair, Mondays

AÇUDES GREENWAY PONTE DE LIMA



The Dams (Acudes) section establishes the connection between the town and the limit of the municipality of Ponte de Lima with Ponte da Barca, in Santa Cruz do Lima, The greenway begins on the left riverbank, next to the Roman-Gothic bridge, not very far from the "Largo de Camões" square. It continues towards S. João's Chapel, and while following along you will see an observation post from where, after a short turning. vou can observe some fauna species, namely water birds. The section slightly deviates from the Lima riverbank to go back to the riverside. close to some ruins where,

Location: Ponte de Lima Beginning: Ponte de Lima - Sebastião Sanhudo Garden, close to Alameda de S. João End: Santa Cruz do Lima Length: 11,100 metres Access: By foot, by bike or on horseback along the bank of the Lima river GPS coordinates: Beginning: N 41.768844 0 -8.584684 End: N 41.794701 0 -8.477745

between 1894 and 1902, the Ribeira lime kiln used to work. Along the rest of the section, there are picnic parks and rest areas, of which the Gemieira mill's area is worth mentioning. Towards the end. it is very common to come across the artificial fisheries that limit the places used by the lamprey in the route for spawning, as well as the dams that divert the water to the mills. After arriving in Santa Cruz do Lima, the point where the greenway crosses into the lands of Ponte da Barca will not be far.

BOAVISTA AVENUE CYCLE TRACK PORTO



Location: Avenida da Boavista Beginning: Praça Gonçalves Zarco End: Boavista Roundabout Length: 5,200 metres Access: Beaches and city park GPS coordinates: Beginning: N 41.16774 0 -8.68765 End: N 41.16451 0 -8.66826 Two-direction running cycle track, which connects the Coastal Road Cycle track to the Granja Creek Mouth's Cycle Track. It is a cycle especially built for for leisure activities.

Accessibility for People with Reduced Mobility Access, public toilets, café/

restaurants, sport fields

Bicycle Storage and Parking Locations

City Park Urban Parks' Municipal Division Estrada Interior da Circunvalação (Interior Bypass Road)

Closest Health Centre/Hospital

Hospital CUF Estrada da Circunvalação, nº14341 4100-180 Porto tel.: 220 039 000 Centro Hospitalar do Porto Largo Prof. Abel Salazar 4099-001 Porto tel.: 222 077 500 e-mail: secretaria.geral@chporto. min-saude.pt

Fauna/Birdwatching

Bird fauna: Kingfisher (alcedo athis), mallard (anas platyrrhynchos), cattle egret (bubulcus íbis), snowy egret (egretta garzetta), grey heron (ardea cinerea), great cormorant (phalacrocorax carbo), blackheaded gull (larus ridibundos), little grebe (tachybaptus ruficollis), Eurasian coot (fulica atra), common moorhen (*gallinula chloropus*), common sandpiper (*actitis hypoleucos*), ruddy turnstone (*arenaria interpres*), goose (*anser anser*) and Egyptian goose (*alopochen aegyptiacus*).

Flora

Italian stone pine (*pinus pinea*), cluster pine (*pinus pinaster*), plane tree (*platanus spp.*), poplar (*populus spp.*), oak (*quercus spp.*), alder (*alnus glutinosa*), willow (*salix alba*), birch (*betula alba*), New Zealand fire tree (*metrosidero excelsa*) and Japanese mock orange (*pitosporum tobira*).

Picnic Parks City Park

Parks/Nature Reserves City Park

Tourist Attractions

Casa da Música Casa de Serrralves Castelo do Queijo Marine Zoology Station City Park, Environmental Education Centre and City Park's Rural Centre Kitchen Garden Water Pavilion *Sealife* Geological Route of the Douro estuary Heritage interest Arboretum of *Metrosideros excelsa Soland ex*



Gaert in Avenida Montevideu, with an estimated age of 90 years.

Gastronomy and Wines

"Tripas à moda do porto" (pork entrails stewed with white beans), codfish à la Gomes de Sá, golden codfish seasoned with port white wine, roast kid, "francesinha" (typical Portuguese sandwich covered with melted cheese and beer sauce). Custard, Port wine French toast, "trouxa-de-ovos" (traditional sweets) from the Avé Maria Convent and yolk pudding.

Festivities and Events

Organic Agriculture Products Weekly Fair (City Park's Rural Centre), Saturdays Permanent program in the Environmental Education Centre of the City Park Rural Centre "Family Environment" Program, last Saturday of each month "Seasonal workshops" Program, during school holidays





GRANJA CREEK MOUTH'S CYCLE TRACK PORTO



Accessibility for People with Reduced Mobility

Access, public toilets, café/ restaurants

Closest Health Centre/Hospital

Centro Hospitalar do Porto Largo Prof. Abel Salazar 4099-001 Porto tel.: 222 077 500 e-mail: secretaria.geral@chporto. min-saude.pt

Fauna/Birdwatching

In Largo António Cálem (beginning of the track): Grey heron (*Ardea cinerea*); great cormorant (*phalacrocorax carbo*); snowy egret (egretta garzetta); ruddy turnstone (arenaria interpres); black-headed gull (chroicocephalus ridibundus) and cattle egret (bubulcus ibis).

Flora

Italian stone pine (*pinus pinea*), cluster pine (*pinus pinaster*), plane tree (*platanus spp.*), New Zealand fire tree (*metrosidero excelsa*) and cork oak (*quercus suber*).

Picnic Parks

Pasteleira Park

Parks/Nature Reserves Serralves Park

Pasteleira Park

Tourist Attractions

Serralves Contemporary Art Museum Pasteleira Park Pasteleira Park Environmental Education Centre Jardim do Fluvial (Garden) Cálem Garden Douro Birdwatching

Gastronomy and Wines

"Tripas à moda do porto" (pork entrails stewed with white beans), codfish à la Gomes de Sá, golden codfish seasoned with port white wine, roast kid, "francesinha" (typical Portuguese sandwich covered with melted cheese and beer sauce). Custard, Port wine French toast, "trouxa-de-ovos" (traditional sweets) from the Avé Maria Convent and yolk pudding.

Festivities and Events

Permanent program in the Pasteleira Park Environmental Education Centre "Family Environment" Program, last Saturday of each month "Seasonal workshops" Program, during school holidays Granja Creek Mouth's Cycle Track is a two-direction running urban cycle track that connects some facilities for collective use, linking the coastal area to Boavista Avenue. Inside the Pasteleira Park there is a section of the cycle track designed for leisure activities. Location: Largo de António Calém; Rua de D. Pedro Meneses: Pasteleira Park: Rua de Gomes Eanes de Azurara: Rua de João de Barros: Avenida Marechal Gomes da Costa: Rua de António Galvão; Praça de D. Afonso V; Rua do Professor Luís de Pina; Rua de Pinho Leal; Praça Revista O Tripeiro Beginning: Largo de António Calém End: Avenida de Boavista Length: 4,500 metres Access: Piscina do Fluvial (Swimming pool), Pasteleira Park GPS coordinates: Beginning: N 41.14840 0 -8.65423 End: N 41.16451 0 -8.66826

132 | NORTHERN PORTUGAL

Accessibility for People with Reduced Mobility Accesses, public toilets, café/ restaurants, sport fields

Bicycle Storage and Parking Locations

City Park Urban Parks Municipal Division Estrada Interior da Circunvalação (Interior Bypass Road)

Closest Health Centre/Hospital Hospital CUF

Hospital CUF Estrada da Circunvalação, nº14341 4100-180 Porto tel.: 220 039 000

Centro Hospitalar do Porto Largo Prof. Abel Salazar 4099-001 Porto tel.: 222 077 500 e-mail: secretaria.geral@chporto. min-saude.pt

Fauna/Birdwatching

Yellow-legged gull (larus michahellis), lesser black-backed gull (larus fuscus), grey heron (ardea cinerea); great cormorant (phalacrocorax carbo); snowy egret (egretta garzetta); ruddy turnstone (arenaria interpres); black-headed gull (chroicephalus ridibundus) and cattle egret (bubulcus ibis).



Marine Zoology Station Cálem Garden Heritage interest Arboretum of the Canary Island date palms *Phenix canariensis* in the Passeio Alegre Garden Douro Birdwatching Jardim do Fluvial (Garden)

Gastronomy and Wines

"Tripas à moda do porto" (pork entrails stewed with white beans), codfish à la Gomes de Sá, golden codfish seasoned with port white wine, roast kid, "francesinha" (typical Portuguese sandwich covered with melted cheese and beer sauce). Custard, Port wine French toast, "trouxa-de-ovos" (traditional sweets) from the Avé Maria Convent and yolk pudding.

Festivities and Events St. John (São João), June

COASTAL ROAD CYCLE TRACK PORTO



This is a two-direction running cycle track for leisure activities, given the proximity to the beach and the Douro River. The existing connection to the cycle track on the Municipality of the Matosinhos coastal road is also worth mentioning.

Location: Via do Castelo do Queijo; Praça de Gonçalves Zarco, Avenida de Montevideu: Avenida do Brasil: Rua do Coronel Raúl Peres: Avenida de D. Carlos T: Rua do Passeio Alegre; Rua das Sobreiras; Largo de António Calém Beginning: Praca da Cidade do Salvador End: Largo de António Calém Length: 6,580 metres (4,860 metres across a segregated way and 1.720 metres in a shared lane) Access: Beaches, SeaLife, Castelo do Queijo, S. João Baptista Fort, Passeio Alegre Garden and Douro River

GPS coordinates: Beginning: N 41.17299 0 -8.68919 **End:** N 41.14840 0 -8.65423

Castelo do Queijo

Picnic Parks

Pasteleira Park

Pasteleira Park

Tourist Attractions City Park

Heritage interest Arboretum of 33

Gaert in Avenida Montevideu, with

Metrosideros excelsa Soland ex

an estimated age of 90 years.

Parks/Nature Reserves

City Park

City Park

Sealife

Beaches





Location: Avenida Cidade de Xangai; Avenida das Congostas Beginning: Rua de Teodoro Sousa Maldonado End: Estrada da Circunvalação (Bypass road) Length: 1.240 metres Access: Residential area of the city of Prelada cooperative and surroundings of the Prelada Hospital, connection to the municipality of Matosinhos (through the Bypass Road). GPS coordinates: Beginning: N 41.16962 0-8.6321 End: N 41.17976 0 -8.6338

This a two-direction running urban cycle track that enables the connection between the Estrada da Circunvalação (bypass road) and Carvalhido. It's an urban cycle track that can be used as a means of linking the suburbs to the city centre. Bike Rental and Repair Fold n'visit Rua Alferes Malheiro, nº139 4000-059 Porto tel.: 915 316 999 e-mail: info@foldnvisit.com www.foldnvisit.com

Easy Cicle/Urban Cicle Café Bom Sucesso Market Rua do Bom Sucesso, loja 18 (exterior) 4150-153 Porto tel.: 936 361 353 e-mail: sales@easy-cicle.pt www.easy-cicle.pt

Closest Health Centre/Hospital

Hospital de São João Alameda Prof. Hernâni Monteiro 4200-319 Porto tel.: 225 512 100 e-mail: geral@chsj.min-saude.pt

Hospital da Prelada Rua Sarmento Beires, nº153 4250-449 Porto (Ramalde) tel.: 228 330 600 http://portaldasaude.scmp.pt/

Fauna/Birdwatching

Cattle egret (Bubulcos ibis), jay (Garrulus glandarius), common magpie (Pica pica) and wood pigeon (Columba palumbus).

al Flora

Plane tree (*Platanus spp.*) and poplar (*Populus spp.*).

Parks/Nature Reserves

Quinta da Prelada Park

Tourist Attractions

"Quinta da Prelada" estate

Gastronomy and Wines

"Tripas à moda do porto" (pork entrails stewed with white beans), codfish à la Gomes de Sá, golden codfish seasoned with port white wine, roast kid, "francesinha" (typical Portuguese sandwich covered with melted cheese and beer sauce). Custard, Port wine French toast, "trouxa-de-ovos" (traditional sweets) from the Avé Maria Convent and yolk pudding.

Festivities and Events

St. John (São João), June

state

Location: Viso

Beginning: Rua de Requezende End: Rua de José Fontes da Rocha Length: 470 metres Access: Escola Básica do 2º e 3º Ciclo do Viso (Elementary School) GPS coordinates: Beginning: N 41.17480 0 -8.6395 End: N 41.17732 0 -8.6405

Bicycle Storage and Parking Locations Rua de D. João Coutinho

Rua de D. Juao Coutinno

Bike Rental and Repair

Fold n'visit Rua Alferes Malheiro, nº139 4000-059 Porto tel.: 915 316 999 e-mail: info@foldnvisit.com www.foldnvisit.com

Easy Cicle / Urban Cicle Café Bom Sucesso Market Rua do Bom Sucesso, loja 18 (exterior) 4150-153 Porto tel.: 936 361 353 e-mail: sales@easy-cicle.pt www.easy-cicle.pt

Closest Health Centre/Hospital

Hospital de São João Alameda Prof. Hernâni Monteiro

4200-319 Porto tel.: 225 512 100

Fauna/Birdwatching

Cattle egret (*Bubulcos ibis*), jay (*Garrulus glandarius*), common magpie (*Pica pica*) and wood pigeon (*Columba palumbus*).

Flora

Plane tree (*Platanus spp.*) and poplar (*Populus spp.*).

Tourist Attractions

Skate Park Ribeira da Granja (Granja Creek)

Gastronomy and Wines

"Tripas à moda do porto" (pork entrails stewed with white beans), codfish à la Gomes de Sá, golden codfish seasoned with port white wine, roast kid, "francesinha" (typical Portuguese sandwich covered with melted cheese and beer sauce). Custard, Port wine French toast, "trouxa-de-ovos" (traditional sweets) from the Avé Maria Convent and yolk pudding.

Festivities and Events St. John (São João), June



ASPRELA - GRANJA Route Cycle Track Porto



This is a two-direction running cycle track for leisure activities and shared by cyclists and pedestrians alike.





COASTAL ROAD CYCLE TRACK PÓVOA DE VARZIM





Bicycle Storage and Parking Locations next to the beach entrances

.....

Closest Health Centre/Hospital

Centro de Saúde da Póvoa de Varzim Rua Dr. Alberto Pimentel, nº1 - r/c 4490-441 Póvoa de Varzim tel.: 252 299 620 e-mail: acespovoa-vconde@ csvconde.min-saude.pt

Hospital da Póvoa de Varzim Largo da Misericórdia 4490-421 Póvoa de Varzim tel.: 252 690 600 e-mail: geral@chpvvc.min-saude.pt

Fauna/Birdwatching

About a dozen species of seagulls; waders such as sanderlings, sandpipers, plovers, ruddy turnstones, large cormorants and herons.

Flora

Crithmum maritimum known by rock samphire. It can be observed in the dry rocks in the walls of the Castle.

Tourist Attractions

Póvoa Beach Póvoa Casino Fishermen district Nossa Senhora da Conceição Fort Fishing port Póvoa Marina Tile panel in the entrance of the Fishing Port Fishmonger Monument S. Pedro Monument

Gastronomy and Wines Fishes and seafood à la Poveira, French toast.

Festivities and Events

Saint Peter's (S. Pedro) Festivities, 29th of June International Music Festival of Póvoa de Varzim, July Nossa Senhora da Assunção Festivities, 15th of August Sardine Fest and Seafood Festival, August Beautiful cycle track that crosses the entire urban front of Póvoa de Varzim (1,900 metres) with a rather low degree of difficulty, since it is practically flat. Parallel to the Atlantic Ocean, it stretches until the neighbouring town of Vila do Conde, making for an interesting route of 5,400 metres.

Location: Póvoa de Varzim Coastal Road Beginning: Largo Alto de Martim Vaz (Square) End: Rua da Caverneira Length: 1,900 metres Access: Póvoa de Varzim Coastal Road GPS coordinates: Beginning: 41°23'8.96"N 8°46'21.24"W End: 41°22'20.65"N 8°45'42.49"W



Bicycle Storage and Parking Locations

Pena Park Hotel Rua do Complexo Turístico de Lamelas, nº1 Portela de Santa Eulália 4870-129 Ribeira de Pena tel.: 259 100 880 e-mail: info@penaparkhotel.pt www.penaparkhotel.pt

Bike Rental and Repair

Pena Hotel Park Rua do Complexo Turístico de Lamelas, nº1 Portela de Santa Eulália 4870-129 Ribeira De Pena tel.: 259 100 880 e-mail: info@penaparkhotel.pt www.penaparkhotel.pt

Closest Health Centre/Hospital

Centro de Saúde de Ribeira de Pena Rua Manuel José de Carvalho



Levada de Santo Aleixo and Póio Valley.

Parks/Nature Reserves Lamelas Natural Park

Environmental Park and in the Abade Pedestrian Routes, Levada de Santo Aleixo and Póio Valley

Flora

Autochthonous species: cluster pine, oak, birch, poplar, ash tree and chestnut tree. You can find aromatic and medicinal plants in the Ribeira de Pena Environmental Park and in the Abade Pedestrian Routes.

4870-162 Ribeira de Pena

Fauna/Birdwatching

In the Ribeira de Pena

tel.: 259493315

Picnic Parks Lamelas Leisure and Picnic Park

Tourist Attractions

Pena Aventura Park, Leisure and Adventure Sports Park Lamelas Rock engravings from the Neolithic Period (PPI) Lamelas Leisure Park Ribeira de Pena Environmental Park

LAMELAS NATURAL **PARK GREENWAY RIBFIRA DF PFNA**



Gastronomy and Wines

Corncobs with chicken, pork and cow meat, fried river fishes with "vessadas" rice, trout from the Beca river, roast kid from the high lands, "maronesa" yeal, corn and kale with heans.

Festivities and Events

Linen Fair and Local Products Exhibit, first weekend of August Nossa Senhora da Guia Festivity, 15th of August

Riheira de Pena Beginning: Lamelas Tourist Complex End: Lamelas Tourist Complex Length: 3.500 metres (circular) Access: If you arrive from the A7 Motorway, exit in the Ribeira de Pena bypass road. Find the first Roundabout (Rotunda) and head towards Pena Aventura Park. If you are coming from Vila Pouca de Aguiar, take the N206 road until Portela de Santa Eulália and keep driving in the direction of Pena Aventura Park. GPS coordinates: Beginning: N 41.507055 0 -7.799638 End: N 41.507055 0 -7.799638

Location: Portela de Santa Eulália,

The most adventurous visitors should definitely pay a visit to the Pena Aventura Park.

located in the Lamelas Natural Park, with an extension of 3,500 metres. This greenway can be used on foot or by bike and it's entirely paved. To find some sites of interest, we suggest visiting the Lamelas Rock Engravings, which are 300 metres away. About 800 metres downwards you can find the Lamelas Picnic Park and, a bit further away, you'll reach the Ribeira de Pena Environmental Park.

The Lamelas Natural Park

Greenway is a circular route

Closest Health Centre/Hospital

Hospital S. Sebastião Rua Dr. Cândido de Pinho 4520-211 Santa Maria da Feira tel.: 256 397 700 e-mail: hss@hospitalfeira.minsaude.pt

Tourist Attractions

Santa Maria da Feira Castle Lóios Convent Museum Terras de Santa Maria Paper Museum Lourosa Zoo, Ornithological Park S. Jorge Thermal Spa


Gastronomy and Wines

Roast mix of diverse types of meat,

Christmas stew, "fogaça" (traditional sweet bread), "caldinhos" (traditional dishes of the Indo-Portuguese cuisine from Goa), "doces dos coimbra e chamoa" (traditional dessert).

Festivities and Events

Fogaceiras Fest, 20th of January (local holiday) Holy Week, April Imaginarius - Street Theatre International Festival of Santa Maria da Feira, May Medieval Journey in Terra de Santa Maria, July/August Perlim - A Dream Theme Park, December



SILVEIRINHA INDUSTRIAL AREA'S CYCLE TRACK SANTA MARIA DA FEIRA



Silveirinha Industrial Area's Cycle Track is a short and straight track. Location: São João de Ver Beginning: Rotunda do Ciclista (Roundabout) direction Lourosa End: Rotunda of the Silveirinha Industrial Area (Roundabout) Length: 1,000 metres approximately Access: Route between roundabouts GPS coordinates: Beginning: 40°57'14.791"N 8°33'19.779"W End: 40°57'33.661"N 8°33'28.263"W



Bicycle Storage and Parking Locations Rua do Rio Park N326 Road Park

Closest Health Centre/Hospital

Hospital S. Sebastião Rua Dr. Cândido de Pinho 4520-211 Santa Maria da Feira tel.: 256 397 700 e-mail: hss@hospitalfeira.minsaude.pt

Fauna/Birdwatching

Grey heron (Ardea cinerea); common buzzard (Buteo buteo); grey wagtail (Motacilla cinerea); cetti's warbler (Cettia cettia); otter (Lutra lutra); common pipistrelle (Pipistrellus pipistrellus); northern straight-mouth nase (Chondrostoma duriense); eel (Anguilla anguilla); gold-striped salamander (Chioglossa lusitanica); common fire salamander



Picnic Park

Ribeiras do Uíma Park, where it's possible to find a willow tree forest, a wide riparian gallery, a bulrush area and many temporary ponds.

Park/Nature Reserves

Ribeiras do Uíma Park

Tourist Attractions

Santa Maria da Feira Castle Lóios Convent Museum Terras de Santa Maria Paper Museum Santa Maria de Lamas Museum S. Jorge Thermal Spa

Gastronomy and Wines

Roast mix of different types of meat, Christmas stew, "fogaça" (traditional sweet bread), "caldinhos" (traditional dishes of the Indo-Portuguese cuisine from Goa), "doces dos coimbra e chamoa" (traditional dessert).

Festivities and Events

Fogaceiras Fest (religious festival), 20th of January (local holiday); Imaginarius - Street Theatre International Festival of Santa Maria da Feira, May; Medieval Journey in Terra de Santa Maria, July/August; Perlim - A Dream Theme Park, December.

RIBEIRAS DO UÍMA Park Greenway Santa Maria da Feira



Location: Fiães/Lobão Beginning: Rio Street, Fiães End: Tabuaço, Lobão Length: 2,000 metres approximately Access: Ribeiras do Rio Uíma Park GPS coordinates: Beginning: N 40°59'09.701"N 8°30'31.211"W End: N 40°59'52.576"N 8°30'30.953"W

The Ribeiras do Rio Uíma Park is located in a riverine area, set in the parishes of Fiães and Lobão, municipality of Santa Maria da Feira. This place aims to stimulate and engage people towards the importance of using the natural heritage. Thus, you can go for walks and bike rides and have access to support infrastructures for the interpretation of riparian ecosystems with natural protection status. Along the greenway you can also observe the cycles of annual transformation within the

scope of a harmonious balance between natural conditions and humanized systems.

Flora

(Salamandra salamandra): Iberian

frog (Rana iberica); natterjack toad

(Epidalea calamita); grass snake

(Natrix natrix): Iberian emerald

lizard or schreiber's green lizard

(Lacerda schreiberi); dragonfly

(Odonata anisoptera); damselfly

(Odonata zygoptera); Portuguese

firefly(Luciola lusitânica) and

peacock butterfly (Inachis io).

Alder (Almus glutionosa); alder

elderberry (Sambucus nigra); yellow

flag iris (Iris pseudacorus); willow

(Salix sp); bulrush (Typha latifólia)

and English oak (Quercus robur).

buckthorn (Frângula alnus);

RIBEIRO DO Matadouro Urban Park cycle track Santo tirso



Location: Ribeiro do Matadouro Urban Park Beginning: Close to the Portugal Telecom Building and the Local Sports Complex End: Close to Frádegas Bridge and Quelha da Pêssega Length: 397 metres Access: N105 Road Porto-Santo Tirso: N204 V. N. Famalicão-Santo Tirso; R319 Road Guimarães-Santo Tirso GPS coordinates: Beginning: N 41.338262 0 -8 472108 End: N 41.340753 0 -8.469812

Easy route with very accessible layout and excellent pavement, flanked by lush vegetation. Integrated lane in the space with a unique landscape design. The perfect place to rest from pedalling and to admire "dinosaur structures" or listen to the musical chords that flow from them. The water course at the

The water course at the opposite end of the lane gave its name to the park "Ribeiro do Matadouro" (Matadouro Creek). Here, you can find privileged areas for reading, studying or simply laying on a towel and absorb the majestic silence. The park integrated the "Slow Fast Landscape" project, whose programme privileges the ecological sustainability and cohesion of the urban fabric in the Ribeiro do Matadouro extremity. This project was a winning proposal of "Europan 9" Competition, dedicated to the "European Urbanity -Sustainable City and New Public Spaces". Accessibility for People with Reduced Mobility Toilets and access ramps

Bicycle Storage and Parking Locations

Cycle track (beginning and end)

Bike Rental

Bicicletas Abrigo "Toupeira" Project Headquarters Building of the Parish Union of Santo Tirso, Couto (Santa Cristina, São Miguel) and Burgães tel.: 252 860 970/961 684 047

Motocar (bike repair)

Manuel Pinheiro de Carvalho, Unip. Lda. tel.: 252 856 286

Closest Health Centre/Hospital

Centro de Saúde, Unidade de Saúde Familiar Vil'Alva Rua Jornal de Santo Tirso, r/c 4780-484 Santo Tirso tel.: 252 809 753 e-mail: usfvilalva@csstirso-min-saude.pt http://usfvilalva.pt

Centro Hospitalar do Médio Ave, E.P.E. Unidade de Santo Tirso Largo Domingos Moreira 4780-371 Santo Tirso tel.: 252 830 700 / 252 858 986 e-mail: administracao@chma.min-saude.pt www.chma.pt

Fauna/Birdwatching

Pigeon, turtledove, cuckoo, little owl, owl, swift, hoopoe and woodpecker. Passerine family: swallow, pipit and wagtail, wren, small European locust lobster, warbler, tit, wheatear and similar, barn swallow, common chaffinch and similar, jay, azure-winged magpie, sparrow, goldfinch, European robin, butterfly, beetle, amphibians, mammals and reptiles.

Flora

Alder, willow, birch, plane tree, oak, cork oak, ash tree and poplar.

Picnic Parks

Picnic Park of the Rabada Urban Park Picnic Park of Nossa Senhora da Assunção Mount Carvalhal de Valinhas Picnic Park Pereiras Picnic Park Quinta do Olival Picnic Park

Parks/Nature Reserves

Rabada Urban Park Ribeiro do Matadouro Park Dona Maria Li Park Park of Nossa Senhora da Assunção Mount Praça dos Carvalhais Park Parks of Carvalhal de Nossa Senhora de Valinhas, Pereiras and Quedas de Fervença Geão Park Quinta do Olival Park Novo Amieiro Galego Park Park of the Ave Riverbank Island Promenade (Passeio da Ilha das Margens do Rio Ave) Senhora do Parto da Torre Park

Tourist Attractions

Contemporary Sculpture International Museum Abade Pedrosa City Museum S. Bento's Monastery Padrão Mount Hill Fort Padrão Mount Interpretative Centre Nossa Senhora da Assunção Mount Promenade of the Ave Riverbanks Caldas da Saúde Thermal Spa Quinta do Pisão Golf Ribeiro do Matadouro Urban Park

Gastronomy and Wines

"Jesuíta" (traditional sweet), lemon cake, São Bento pie, conventual biscuits and crackers and homemade biscuits. Liquors (Singeverga and Rosas) and Vinho Verde wine.

Festivities and Events

Festivities in honour of S. Bento (Patron Saint), July Guitar International Festival, May and June Nazarene Market, Easter Christmas in the Square, December and January Accessibility for People with Reduced Mobility Toilets and access ramps

Bicycle Storage and Parking Locations

Cycle track (beginning and end)

Bike Rental

Bicicletas Abrigo "Toupeira" Project Head office of the Parish Union of Santo Tirso. Couto (Santa Cristina, São Miguel) and Burgães tel.: 252 860 970/961 684 047

Motocar (bike repair)

Manuel Pinheiro de Carvalho, Unip. Lda. tel.: 252 856 286

Closest Health Centre/Hospital

Centro de Saúde, Unidade de Saúde Familiar Vil'Alva Rua Jornal de Santo Tirso, r/c 4780-484 Santo Tirso tel.: 252 809 753 e-mail: usfvilalva@csstirso-minsaude.pt / http://usfvilalva.pt

Centro Hospitalar do Médio Ave. E.P.E. Unidade de Santo Tirso Largo Domingos Moreira 4780-371 Santo Tirso tel.: 252 830 700 / 252 858 986 e-mail: administracao@chma.minsaude.pt / www.chma.pt

Fauna/Birdwatching

Cormorant, cattle egret, mallard or wild duck, common buzzard, pigeon, turtledove, cuckoo, little owl, owl, swift, kingfisher, hoopoe and woodpecker.

Passerine family: swallow, pipit and wagtail, wren, small European locust lobster, warbler, tit. wheatear and similar, barn swallow. common chaffinch and similar, jay, azure-winged magpie, sparrow, goldfinch and European robin. Butterfly, beetle, amphibians, mammals and reptiles.

Flora

Alder, cluster pine, umbrella pine, willow, birch, plane tree, oak, cork oak, ash tree and poplar.

Picnic Parks

Rahada Urban Picnic Park Picnic Park of Nossa Senhora da Assunção Mount Carvalhal de Valinhas Picnic Park Pereiras Picnic Park Quinta do Olival Picnic Park

Parks/Nature Reserves

Rahada Urhan Park Ribeiro do Matadouro Park Dona Maria Li Park Park of Nossa Senhora da Assunção Praça dos Carvalhais Park Parks of Carvalhal de Nossa Senhora de Valinhas. Pereiras and



Quedas de Fervença Quinta do Olival Park Novo Amieiro Galego Park Park of the Ave Riverbank Island Promenade (Passeio da Ilha das Margens do Rio Ave) Senhora do Parto da Torre Park

Tourist Attractions

Geão Park

Contemporary Sculpture International Museum Abade Pedrosa Local Museum São Bento's Monasterv Padrão Mount Hill Fort Padrão Mount Interpretative Centre Nossa Senhora da Assunção Mount Promenade of the Ave Riverbanks Caldas da Saúde Thermal Spa

Quinta do Pisão Golf Ribeiro do Matadouro Urban Park

Gastronomy and Wines

"Jesuíta" (traditional sweet). lemon cake, São Bento pie, conventual biscuits and crackers and home-made hiscuits. Liquors (Singeverga and Rosas) and Vinho Verde wine.

Festivities and Events

Festivities in honour of São Bento (Patron Saint), July Guitar International Festival, May and June Nazarene Market, Faster Christmas in the Square, December and January

Easy route with flat layout and good pavement, running parallel to the Ave River. It provides resting areas and fauna and flora observation spots. Medium to low speed is recommended as the lane is flanked by a pedestrian walk. Choosing an appropriate time, company or a good book for a break are some of the suggestions from our daily visitors. There's also a strong chance you could come across families of wild ducks. You can also make a stop to admire a stunning kingfisher.

Location: Passeio das margens do Ave (Promenade of the Ave Riverbank) Beginning: Surroundings of Solar São Bento (Manor House) End: Rabada Urban Park (future Sara Moreira Park) Length: 1.400 metres Access: N105 Road Santo Tirso-Guimarães and N204 Santo Tirso-V.N. Famalicão GPS coordinates: Beginning: N 41.347314 0 -8.470116 End: N 41.354058 0 -8.462645

AVE RIVERBANK PROMENADE CYCLE TRACK SANTO TIRSO



Closest Health Centre/Hospital

Centro de Saúde de S. João da Madeira R. Vale do Vouga, nº1332 3700-298 São João da Madeira tel.: 256 816 000

Hospital de S. João da Madeira Avenida da Misericórdia 3700 São João da Madeira tel.: 256 837 500

Fauna/Birdwatching

The ictus-fauna of the Antuã River includes the trout and the Iberian sub-species, such as the Iberian Barbus Bocagei, the European chub and the northern straight-mouth nase, as well as the eel, a threatened migratory species.

Flora

The Ul River, branch of the Antuā, is the main water course in S. João da Madeira. At the foot of the slopes and in the area surrounding the valleys and the waterline edges, there is a wide growing of autochthonous vegetation like the English oak, the cork oak and the common rhododendron or pontic rhododendron (*rhododendron ponticum baeticum*), and also riparian vegetation such as alders, black willows and poplars.

Picnic Parks

City Garden, close to the City Hall

Parks/Nature Reserves

River Ul Park: Urban park with green areas and infrastructures such as the House of Nature, a bar, reception room, an Environmental Interpretation Centre and a bathing area Nossa Senhora dos Milagres Park Ferreira de Castro Park

Tourist Attractions

S. João da Madeira Industrial Tourism Welcome Centre Casa da Criatividade, Showroom Paços da Cultura, Historic Archive Oliva Creative Factory, Creative Industries Incubator Museu da Chapelaria (Headgear Museum) 8ª Avenida, Shopping Centre Sanjotec, S. João da Madeira Business and Technological Centre Oliva Creative Factory Art Centre Music Academy Public Library

Gastronomy and Wines

Rabbit dishes and carrot flavoured sweet desserts.

Festivities and Events

City in the Garden and City Festivities Municipality Day and Local Holiday, 11th of October



SÃO JOÃO DA Madeira cycle Track Network S. João da Madeira



Given the size that was set for the cycle track network - about 19 km - its construction was divided into different phases: the first phase consisted of fundamental structuring axes while the second phase was meant for the complementation of these axes. The cycle paths of Avenida Dr. Renato Araújo, Rua Visconde and Rua da Fonte Cova were completed in the first phase. The cycle track network favours different ways of using the bicycle as an alternative means of transport. In operational terms, it consisted of creating unidirectional channels in this lane made of stable and continuous material and with 1.20

Location: S. João da Madeira Beginning: Rua Visconde End: Avenida Dr. Renato Araújo Length: 5,000 metres Access: Anywhere in the city GPS coordinates: Beginning: 40°52'56,88"N 8°29'15,73"W End: 40°53'14,66"N 8°29'26,28"W

metres width. São João da Madeira Cvcle Track Network has five profiles: type P1 in Shared Channel, P2 in Shared Channel with a central separator, P3 in circulation lanes. P4 in circulation lanes with a central separator and P5 in circulation lanes with a central separator and parking (two lanes). The network's design included a coloured slurry pavement, made of a wearing surface with an emulsion of 0.004 m thick synthetic resins.







Bike Rental and Repair Chavibike Largo do Mercado

Largo do Mercado 3640-218 Sernancelhe tel.: 254 594 043

Gabriel Rocha Vaz Rua do Polidesportivo 3640-307 Vila da Ponte tel.: 962 683 758

Closest Health Centre/Hospital

Centro de Saúde de Sernancelhe Rua da Tapada 3640-280 Sernancelhe tel.: 254 550 000

Flora

Chestnut tree, oak, olive tree, cluster pine and umbrella pine tree.

Picnic Parks

Picnic Park of the Historic Centre, Sernancelhe; Picnic Park of Nossa Senhora de Ao Pé da Cruz; Picnic Park of the Historic Centre, Lapa; Lugar da Feira Picnic Park, Lapa.

Tourist Attractions

Nossa Senhora da Lapa Sanctuary Source of the Vouga and Paiva rivers Guesthouse of the Sanctuary, Old Private School of Lapa which the famous writer Aquilino Ribeiro attended.

Gastronomy and Wines

"Fálaros de Tabosa do Carregal" (typical sweet), Lapa cheese, "cavas de Freixinho" (typical sweet), boiled or baked chestnuts.

Festivities and Events

Soup Festival and Folk dance (group) Meeting, 20th, 21st and 22nd of February; Sernancelhe Mais Cultura (Cultural Festivity), 26th, 27th and 28th of June; Friendship Festival (Festival da Amizade) and Earth Seeds Fair (Feira Sementes da Terra), from the 1st of August until the 8th of August; Chestnut Fest, 23rd, 24th and 25th of October

The Lapa Cycle track has three distinct sections along the N584-2 road, covering almost 7 km. The first s. section stretches from N226 road to Granjal, the second goes from Granjal to Lapa and the last one from Lapa to N581 road. Its path is separated by two

continuous parallel lines,

reflectors. It has horizontal

This cycle track is associated

cultural aspects of Lapa, a

which are divided by

and vertical signalling

with the religious and

painted in white.

LAPA CYCLE TRACK

SFRNANCFI HF

Location: Parishes of Granja and Quintela da Lapa Beginning: N226 Road Granjal Crossing End: N226 Road Lamosa Crossing, Lapa Length: 6,800 metres Access: N226 Road; M581 GPS coordinates: Beginning: 40°53'45.46"N 7°31'0.94"W End: 40°53' 50.36"N 7°36'2.78"W

village surrounding the parish of Quintela da Lapa, a "postcard" of the municipality that attracts visitors and pilgrims to the Sanctuary of Nossa Senhora da Lapa throughout the year.

Accessibility for People with Reduced Mobility There is access for people with reduced mobility.

Bike Rental and Repair

Maquimotor Castanheiro do Ouro 3610 Tarouca tel.: 254 678 540

Moto Fonseca Avenida Alberto Pereira Martins 3610-001 Tarouca tel.: 254 678 909

Rolomotor Quinta do Alvarinho Mondim da Beira 3610-055 Tarouca tel.: 254 679 561

Closest Health Centre/Hospital

Unidade de Cuidados de Saúde Personalizados de Tarouca tel.: 254 679 200/301/474

Hospital de Proximidade de Lamego tel.: 254 609 980

Fauna/Birdwatching

In the banks of the Varosa river and Santa Helena Mountain (Cristo-Rei): trout and turtledove.

Flora

Olive tree, apple tree, vine tree,

chestnut tree, cherry tree, quince, alder, heather, gorse, broom, rosemary and elderberry used in the pharmaceutical and cosmetics industry.

Picnic Parks

Mondim da Beira Park Santa Helena Mountain, Tarouca Senhora de Fátima de Vilarinho Viewpoint, São João de Tarouca Cristo-Rei Picnic Park Toquinho Leisure Park Santa Catarina Picnic Park, Granja Nova Nossa Senhora do Calvário Picnic Park, Vila Chã da Beira Santa Bárbara Picnic Park. Dalvares Nosso Senhor dos Monte, Tarouca Alcácima Picnic Park, Tarouca Vale de Ovelha, Vilarinho, São João de Tarouca Santa Bárbara Viewpoint, Meixedo

Parks/Nature Reserves

Mondim River Beach Park Várzea da Serra River Beach Park Ucanha River Beach Park

Tourist Attractions

House of the Dalvares Palace Santa Maria de Salzedas Monastery São João de Tarouca Monastery Bridge and Tower of Ucanha São Pedro de Tarouca Church



Alcácima Viewpoint, Tarouca Várzea da Serra Historic Village Santa Helena Mountain Cristo-Rei of Gondomar, Tarouca

Gastronomy and Wines

Bread stuffed with meat, smoked ham, goat cheese, "marrā" (traditional pork dish), corn, "chanfana" (meat stew seasoned with wine), roast kid with rice, trout from the Varosa river, "rojões" (fried pork meat) with boiled potatoes, "bazulaque" (lamb entrails stew cooked with wine and garlic) at the São Miguel Festivity. Custard, honey or olive oil scones, sponge cake, "falachas" (sweets baked with chestnut), sweet cornbread. Liqueurs and spirits from the Monastery recipe. Wines and sparkling wines of the Távora-Varosa Demarcated Region.

Festivities and Events

São Miguel's Festivities, 29th of September Saint Peter's (São Pedro) Festivities, 29th of June Elderberry Flower, May São Martinho dos Esporões, November 11th

CITY OF TAROUCA CYCLE TRACK TAROUCA

City of Tarouca Cycle Track

stretches for nearly 2,000

metres, next to the eastern

connects the historic centre to the riparian area of the

Varosa River, in the meadow (Veiga) in Dalvares. It's the

perfect place for leisure and

variant of Tarouca. It

for practicing physical

environment with great

accessibility and mobility

conditions. This cycle track

enables the articulation and

activity. It is a route

embedded in a rural

connection with the surrounding area of the



Location: Eastern variant of the city of Tarouca Beginning: Tarouca /Mártir S. Sebastião End: Dalvares / Riparian / Riverside Area Length: 2,000 metres Access: Direct connection between the main cluster of the municipality and the N226 road GPS coordinates: Beginning: N 41.019275 0 -7.773566 End: N 41.027042 0 -7.764098

Varosa River, benefitting from the contact of the population with the natural and environmental space.

Bicycle Storage and Parking Locations

Along the rail trail there are several parking locations for bikes.

Bike Rental

Sabor Douro e Aventura, Lda. tel.: 279 258 270/964 801 332 e-mail: info@sabordouro.com

Closest Health Centre/Hospital

Centro de Saúde de Torre de Moncorvo Av. das Amendoeiras 5160-304 Torre de Moncorvo tel.: 279 200 770

Fauna/Birdwatching

In several areas of the municipality, namely in the rail of the lower limit of Reboredo National Forest and in the route towards Quinta do Mendes. Also, around Quinta Diogo Vaz, near the Convent, in Larinho and next to the rail trail in Quinta da Água. Here you can find the Brazilian merganser in the Marmeleiro Pond. There are specific activities mainly developed within the scope of the Ornithological Sessions.

Flora

Cork oak, olive tree, chestnut tree, pine tree, almond tree and vineyards.

Picnic Parks

In the beginning of the rail trail in Torre de Moncorvo (Station) there is a Picnic Park. You can also find a cafeteria in the old Larinho station.

Parks/Nature Reserves

In Reboredo Mountain, where the largest iron ore reservoir in Europe is situated there is a wide variety of species and forests of pine trees, strawberry trees, cedar trees, chestnut trees, corks, oaks, almond trees and vinevards. The patch of the primitive oak is one of the largest black oak forests in Europe. In the oak forest, you can also see wild orchids and several species of birds and mammals, such as woodpeckers, tits, cuckoos, boars and wolfs. Also, species of cave bats can be seen, given the extent of the mining tunnels that run through the mountains and surrounding areas like Cabeço da Mua.

Tourist Attractions

Mother Church of Torre de Moncorvo Sacred Art Museum Iron and Moncorvo Region Museum Wine Workshop Wax Mill in Felgueiras Landscapes of Sabor Valley and Reboredo Mountain Villages of Larinho, Carvalhal and



Carviçais (crossed by the rail trail) Carmelite Convent of the Holy Family (Sagrada Família) Iron ore mines, Carvalhal Vale de Ferreiros Reservoir

Gastronomy and Wines

Toasted almonds covered in fondant, peeled almonds, almond scones, traditional almond sweets. Typical desserts: "cavacas de Moncorvo", "súplicas da nossa terra", "económicos" and biscuits. "Migas de fumeiro" (sort of smoked sausage bread-soup), broad bean stew with chorizo, "terrincho" lamb (typical from Bragança), "cozido à transmontana" (boiled varieties of meat, potatoes, smoked sausages and kale), black-eyed bean stew and grilled steak. Partridge, rabbit, hare and boar. Fish from the mouth of Sabor (grilled or fried); fish with potatoes or kneaded bread seasoned with water spearmint. "Alheira" (bread and game meat sausage), "salpicão" and "morcela" (typical Portuguese sausage), meat chorizo, honey chorizo, pure sheep cheese, young and adult "terrincho" lamb (typical from Bragança, "churra" autochthonous meat).

PDO Douro wines, Port wine, brandies (jeropiga and aguardante).

SABOR RAIL TRAIL TORRE DE MONCORVO



Location: Torre de Moncorvo Beginning: Torre de Moncorvo End: Carviçais, Torre de Moncorvo Length: 24,700 metres Access: Torre de Moncorvo, Larinho, Carvalhal and Carviçais GPS coordinates: Beginning: 41°10'12.468"N 7°3'28.963"W End: 41°11'4.200"N 6°51'35.504"W

The Sabor Line platform starts on km. 0600 and km. 40.150. Its rehabilitation gives citizens the opportunity to enjoy a secular heritage and, at the same time, to become closer to nature. At the foot (North/ East) of the Reboredo Mountain for 24,700 metres. this track has an adequate pavement perfect for the activities mentioned, as well as public lightening from the urban sections (Moncorvo, Larinho, Carvalhal and Carvicais), signalling and urban furniture. The

rehabilitation of the built heritage has turned it into support and shelter infrastructures. On this rail trail, pedestrians and bike rides are allowed, although motor vehicles are forbidden.

Location: Trofa, left bank of the Ave river Beginning: Esprela, Parish Union of Bougado (São Martinho and Santiago) End: Bairros. Parish Union of Bougado (São Martinho and Santiago) Lenath: 4.037 metres Access: A3 Motorway, N104 road and N14 GPS coordinates: Beginning: 41°20'45.23"N 41°20'45.22"N End: 8°32'33.15"W 8°35'23.81"W



AZENHAS PARK

GREENWAY

TROFA

Close to being concluded, the Azenhas Park Greenway is a pedestrian and cycle route which is part of the Ave **Riverbanks Regualification** Project and the Azenhas Park Project. This greenway is an interpretive and informative circuit that runs through the several "environments" of the park, on a permeable pavement. The route covers 4.04 km (1st phase), approximately. The area of the Park is rich in cultural and scenic heritage - watermills, dams, pontoons, steles and old foliage have a strong presence in the park. The

Park will have three sanitary facilities, for people with reduced mobility and two Visit Support Centres, with a reception area for visitors and a bar with terrace, a laboratory and a multimedia space. Bike rental will also be available from the respective rental support structures.

Accessibility for People with Reduced Mobility

Accesses to the Park and sanitary facilities near the greenway.

Bicycle Storage and Parking Locations Seven bike supports in the park



Fauna/Birdwatching

mammals, birds, reptiles,

Mammals: otter, squirrel and

grey heron, mallard, red knot,

goshawk, peregrine falcon, little

owl. tawny owl. nightiar and little

bustard. Reptiles: Iberian emerald

lizard or Schreiber's green lizard,

salamander, bosca's newt, Iberian

greenshank, common tern,

Amphibians: gold-striped

common genet, wild rabbit, fox.

hedgehog and common pipistrelle.

Birds: purple heron, red seabream,

amphibians, fishes and

invertebrates.

grass snake.

froa.

Species belonging to the group of

Bike Rental and Repair

The park is expected to have four bike rental services

Closest Health Centre/Hospital

Centro de Saúde - USF Rua Abade Inácio Pimentel 4785-273 Trofa tel.: 252 416 932 e-mail: usfumaponteparasaude@ cstrofa.min-saude.pt

Hospital da Trofa Rua António Sá Couto Araúio, nº105 4785-409 Trofa tel.: 252 409 100 e-mail: geral@hospitaldatrofa.pt

Fishes: eel, bermejuela, boque and barbel. Invertebrates: dragonfly, damselfly, butterfly, marginwinged stick insect and parving mantid.

Flora

In the riparian gallery: black poplar (populus nigra), alder (alnus glutinosa), grey willow (salix atrocinerea), ash tree (fraxinus angustifolia), sycamore (acer pseudoplatanus), elderberry (sambucus nigra) and oriental plane (platanus orientalis). In the woods: English oak (quercus robur), cork oak (quercus suber), common gum cistus (*cistus sp.*), broom (cytiretum sp.) and heather (erica sp.)

Picnic Parks

Souto de Bairros Parks of Nossa Senhora das Dores and Dr. Lima Carneiro

Tourist Attractions

Alvarelhos Roman Castle Trofa House of Culture and Milestones of the Bracara Roman Road (Braga) and Olisipo (Lisbon) 16th century Roman road Religious buildings of Lagoa and Bairros Centre of the Alvarelhos Parish Church and Sacred Art Collection

Parks of Nossa Senhora das Dores and Dr. Lima Carneiro Engenheiro Hernâni Goncalves Cunha Cultural Space Alberto Carneiro Sculpture Garden Fernando Pereira Silva Azevedo Museum Sacred Art Workshops and Traditional Wood Toys Workshop Viewpoints of the St.ª Eufémia Mount and the S. Gens Mount

Gastronomy and Wines

"Feijoada" (bean stew), "pica no chão" (chicken blood rice), "rojões" (fried pork meat), roast kid and piglet, several codfish dishes. French toast, "sopa seca" (typical dessert), baked apple, "aletria" (sweet vermicelli and cinnamon), custard and sponge cake. Vinho Verde wine.

Festivities and Events

S. Gonçalo Pilgrimage, last Sunday of January Trofa Annual Fair, first weekend of March ExpoTrofa, first week of July (during the whole week) Be Live, third weekend of July Festivities in honour of Nossa Senhora das Dores, third Sunday of August Santa Eufémia Pilgrimage, third Sunday of September



VALE DE CAMBRA CITY PARK CYCLE TRACK VALE DE CAMBRA





Location: Vale de Cambra City Park, Vila Chā -Vale de Cambra Beginning: Link road (Via Variante) of the Vale de Cambra City Park End: Link road (Via Variante) of the Vale de Cambra City Park Length: 2,200 metres Access: N224 Road, next to Eng.⁹ Ilídio Pinho Avenue and M547 road, Rua de Vila Chā GPS coordinates: Beginning: N 40.848392 O -8.398589 End: N 40.848392 O -8.398589

Vale de Cambra City Park Cycle Track is a 1.2 metres wide circular route inserted in the Vale de Cambra City Park, stretching for 2,200 metres. Mostly flat, with only a slight inclination near the entrance to the City Park, this cycle track floor is painted in red and has a white sign identifying the cycle lane. It has lighting systems throughout its entire path, with a 2-metre width. Here you can also find several spots to park your bicycle.

Bicycle Storage and Parking Locations

Parking along the cycling circuit of the Vale de Cambra City Park

Bike Sale and Repair

Curvale (1 km away from the cycle track) Rua da Granja, nº61 3730-205 S. Pedro de Castelões

A. Carvalho Bikes (1.5 km away from the cycle track) Rua do Cimo de Aldeia, nº116 3730-053 S. Pedro de Castelões

Closest Health Centre/Hospital Centro de Saúde de Vale de Cambra Rua do Hospital, nº 91 3730-250 Vila Chã

Hospital São Miguel Oliveira de Azeméis Largo do Riso Terra 3720-275 Oliveira de Azeméis

Fauna/Birdwatching Leaf-cutter ant and cuckoo

Flora

Deciduous: eucalyptus (*eucalyptus* globulus). Resinous: maritime pine (*pinus pinaster*); English oak (*quercus robur*), black oak (*quercus pyrenaica*) and cork oak (*quercus suber*).

Picnic Parks

Senhora da Saúde Park Lagos Leisure Park, Codal Surroundings of the Burgães River Beach Surroundings of the Pontemieiro Leisure Area Surroundings of the Paço de Mato Leisure Area

Parks/Nature Reserves

Urban Park Senhora da Saúde Park Lagos Leisure Park, Codal

163 | CYCLE TRACKS, RAIL TRAILS AND GREENWAYS

Tourist Attractions

Church and Wayside cross of Roge Macieira de Cambra Pillory Outeiro dos Riscos (Rupestrian art) Burgães River Beach Pontemieiro Leisure Area Paço de Mato Leisure Area and the surrounding landscape Village of Felgueira Village of Trebilhadouro Paraduça Mills Codal Mills

Gastronomy and Wines

Veal from Arouca, "enchidos" (typical Portuguese smoked sausages), cornbread, cheese. Custard, "aletria" (sweet vermicelli and cinnamon), "sopa seca" (typical dessert) and rice pudding. Vinho Verde wine.

Festivities and Events

St. Anthony's (Santo António) Festivities, 13th of June Gastronomy Local Exhibition, Handicrafts and wines from Vale de Cambra, July Pilgrimage to the Senhora da Saúde Mountain, 15th of August Chestnut Fair, first weekend of November





MINHO RIVER RAIL TRAIL VALENÇA



Location: Valença Beginning: Friestas End: São Pedro da Torre Length: 20,000 metres Access: Roads N101 and N13 GPS coordinates: Beginning: 42°03'01.01"N 8°32'40.45"W End: 41°59'20.51"N 8°40'53.07"W

Bicycle Storage and Parking Locations

Interpretation Centre of the Minho River Rail trail

Closest Health Centre/Hospital Centro de Saúde de Valenca

tel.: 251 800 020

Birdwatching

Friestas, Minho River Rail trail Biotype of the Meadow of Mira

Fauna and Flora

The riparian forest of the banks of the Minho river is rich in salmon, shad, twaite shad, lamprey, trout and otter.

Picnic Parks

Friestas Leisure Park River mouth Picnic Park, Friestas Verdoejo Picnic Park Frades Picnic Park, Ganfei Senhora da Cabeça Park

Parks/Nature Reserves

Ínsua do Crasto (Crasto River Island) Ínsua do Conguedo (Conguedo River Island) Biotype of the Meadow of Mira São Pedro da Torre Island

Tourist Attractions

Gates of the Hill forts ("Castros"), Friestas

Old Churchyard, Verdoejo Ganfei Monastery Rail trail Interpretation Centre Valença/Tui International Centenary Bridge Valença Fortress, World Heritage Candidate Cristelo Côvo Traditional Fishing Pier Roman-medieval Bridge of the Mira Meadow (Veiga da Mira), São Pedro da Torre Traditional Fishing Pier of São Pedro da Torre São Pedro da Torre Fisheries

Gastronomy and Wines

"Caldo verde" (traditional green

broth), cod fish, lamprey, kid à la Sanfins. Typical sweets: "Valencianos" and "borrachinhos de Valença". Vinho Verde wine.

Festivities and Events

Lamprey Fest, April Sabores Serranos (Flavours of the Mountain), May Sabores da Aldeia (Flavours of the Village), June Valença Cidade Presépio, from the 1st of December until the 6th of January Classified as Europe's fourth best Greenway, Minho River Rail Trail is a route that runs side by side along the Minho River. The first sections used the old railway line between Valenca and Moncão, Today, the 20-kilometre track runs along the whole Minho riverbank of Valença, from North to South. This is an incredibly beautiful course, full of natural and scenic richness. The Rail Trail Interpretation Centre gives you the opportunity to get to know the railway memories

of the fauna and flora of the Minho River. In Friestas and in the Mira Meadow (Veiga) you can observe the environmental richness of "Ínsua do Crasto" and the biotype of the Mira Meadow (Veiga).

of Valença and the richness

Bike Rental and Repair

Bianinha Tours - Rent a Bike Viana Welcome Center Praça da Liberdade 4900 Viana do Castelo tel.: 258 098 415 e-mail: vianawelcomecenter@gmail.com www.vivexperiencia.pt/ vianawelcomecenter

Rodavinteoito Rua do Poço 4900-519 Viana do Castelo tel.: 258 407 904 e-mail: geralrodavinteoito.com www.rodavinteoito.com

Closest Health Centre/Hospital

Hospital de Santa Luzia Estrada de Santa Luzia 4904-858 Viana do Castelo tel.: 258 802 100 e-mail: administracao@ulsam. min-saude.pt www.ulsam.min-saude.pt

Picnic Parks

In the Santa Luzia Mount, close to the Sanctuary

Tourist Attractions

Church of Agonia Forts of Areosa and Santiago da Barra Coliseu Public Library



Nova Praça da Liberdade (New Square) Santa Luzia Church Old City Hall Church of Mercy (Igreja da Misericórdia) Mother Church

Gastronomy and Wines

Codfish à la Gil Eannes, "rojões" (fried pork meat) à la Minho. "Aletria" (sweet vermicelli and cinnamon). Vinho Verde wine

Festivities and Events Nossa Senhora da Agonia Festivities, August



CITY OF VIANA DO CASTELO CYCLE TRACK VIANA DO CASTELO

This cycle track starts at the city's Atlantic front and heads towards the historic centre. It runs along the entire maritime stretch until it ends at the source of the urban park, crossing the nautical equipment centre. Near the midpoint of the riverside front, a distributary channel crosses the historic centre towards Santa Luzia Mount, which is accessible by funicular. There, you can admire the landscape of the whole city, the Northern Coast and the final stretch of the Lima river.

Location: Viana do Castelo Beginning: Praia Norte Beach End: Argaçosa Length: 4,198 metres Access: A28 Motorway, bypass road of Viana do Castelo GPS coordinates: Beginning: N 41.693358 O -8.849036 End: N 41.697327 O -8.807020





LIMA RIVER Greenway -Meadows Route Viana do castelo





Bike Rental and Repair

À Moda Antiga Largo João Tomás da Costa, nº63 4900-509 Viana do Castelo tel.: 258 023 229 e-mail: geniusgrowing@gmail.com http://amodaantiga.pt/

Bianinha Tours - Rent a Bike Viana Welcome Centre Praça do Eixo Atlântico 4900-040 Viana do Castelo tel.: 258 098 415 e-mail: vwc@vivexperiencia.pt www.vivexperiencia.pt

Bicicletas Lavarinhas Estrada da Papanata, nº189 4900-470 Viana do Castelo tel.: 258 811 900/931 739 998 e-mail: info@lavarinhas.com www.lavarinhas.com

StressOff Bikes/Coffe/Running Estrada da Papanata, Loja nº 204, Fr.D 4900-470 Viana do Castelo tel.: 258 110 445 e-mail: stress.bike@sapo.pt

Viana Cycles (Bike Repair) Rua Ramalho Ortigão, nº161 4900-422 Viana do Castelo tel.: 258 847 376 e-mail: vianacycle@gmail.com www.vianacycles.pt

Closest Health Centre/Hospital Hospital de Santa Luzia Estrada de Santa Luzia 4904-858 Viana do Castelo tel.: 258 802 100 e-mail: administracao@ulsam. min-saude.pt www.ulsam.min-saude.pt

Picnic Parks

Leisure Area of Deão Village of Passagem

Tourist Attractions

Popular Architecture Centre of the Village of Passagem Quinta de Santo António

Gastronomy and Wines

Codfish à la Gil Eannes, "rojões" (fried pork meat) à la Minho. "Aletria" (sweet vermicelli and cinnamon). Vinho Verde wine.

Festivities and Events

Nossa Senhora da Agonia Festivities, August This rail trail follows the left bank of the Lima River and its wide valley with extensive meadows, riverside forests where the wide panoramic views conceal nooks and crannies, and where you can see the whole landscape dominated by the imposing granite mass of the Arga Mountain.

Location: Left bank of the Lima river. Viana do Castelo and Ponte do Lima Beginning: Leisure Area of Deão, Viana do Castelo End: Next to Nossa Senhora da Guia Bridge, Ponte do Lima Length: 13,452 metres (5,191 metres in Viana do Castelo) Access: A28 Motorway until the Dargue Ring road in Viana do Castelo and the R308 road towards Ponte de Lima until Deão GPS coordinates: Beginning: N 41.707266 0 -8.717073 End: N 41.763496 0 -8.590198

CARREÇO-AREOSA NORTH COAST GREENWAY VIANA DO CASTELO



Location: Viana do Castelo Coast, north the Lima river. between Paçô Beach, in Carreço and the Areosa Fort Beginning: In the car park near the Paçô Beach, in Carreço End: southeast of the Rego da Fonte Fort in Areosa Length: 6,955 metres Access: R13 Road, exit at the roundahout next to the supermarket "Minipreco", CP (Portugal Trains) regional/interregional or international service, Viana Station or Railroad Stops of Areosa or Carreco (regional service only)

GPS coordinates: Beginning: N 41.760806

0 -8.875982 End: N 41.699945 0 -8.855400

Carreco-Areosa North Coast Greenway stretches across Viana's coastline, north of the Lima River. On one side. you can see the Meadows of Carreço and Areosa, followed by the clusters with the same name (veiga) and with Santa Luzia Mountain on the top; the set illustrates an occupation of the landscape of excellent precision. On the sea side, a sheet of rocks, punctuated by small beaches, one or another anchorage, deactivated windmills. protects dunes and meadows from the high tides of the sea. The extremes are punctuated on the sea side by two local natural monuments, the Alcantilado de Montedor geological site, in the north, and the Pedras Ruivas, in the south, Halfway between them, it's the Canto Marinho Natural Monument.

Bike Rental and Repair

À Moda Antiga Largo João Tomás da Costa, nº63 4900-509 Viana do Castelo tel.: 258 023 229 e-mail: geniusgrowing@gmail.com http://amodaantiga.pt/



Bianinha Tours - Rent a Bike Viana Welcome Centre Praça do Eixo Atlântico 4900-040 Viana do Castelo tel.: 258 098 415 e-mail: vwc@vivexperiencia.pt www.vivexperiencia.pt

Bicicletas Lavarinhas Estrada da Papanata, nº189 4900 - 470 Viana do Castelo tel., 258 811 900/931 739 998 e-mail: info@lavarinhas.com www.lavarinhas.com/

StressOff Bikes/Coffe/Running Estrada da Papanata, Loja nº204, Fr.D 4900-470 Viana do Castelo

tel.: 258 110 445 e-mail: stress.bike@sapo.pt

Viana Cycles (Bike Repair) Rua Ramalho Ortigão, nº161 4900-422 Viana do Castelo tel.: 258 847 376 e-mail: vianacycle@gmail.com www.vianacycles.pt

Closest Health Centre/Hospital

Hospital de Santa Luzia Estrada de Santa Luzia 4904-858 Viana do Castelo tel.: 258 802 100 e-mail: administracao@ulsam. min-saude.pt www.ulsam.min-saude.pt

Fauna/Birdwatching

The diversity of natural habitats, between the sea and the land, explains why one finds a very rich and diversified fauna (mammals, amphibians, reptiles, birds etc.), thus emphasizing the presence of some endemism. Due to the variety of species that can be observed throughout the year, the resident and migratory bird fauna is one of the many aspects that make Viana's Coastline a high-quality space.

Flora

The floristic biodiversity is notorious, characterized by some

important endemic species. Southwards from the Lima river we find very deep dune systems with a remarkable set of phyto associations. North of the Lima river, the rocky coast merged by dune systems offers an alternation of habitats to which various endemic species and phytoassociations, typical of the North Coast, arise.

Parks/Nature Reserves

The greenway follows along a territorial area integrated in the National Ecological Reserve. underlining, within the scope of the Natura 2000 Network, the North Coast Sites of Community Importance (SIC PTCON0017 Litoral Norte) and the Lima River (SIC PTCON0020 Rio Lima). Besides an extremely rich and diversified geological (Geopark of Viana do Castelo's Coastline) and cultural heritage (Archaeological Stations and ethnographic experiences), emphasis is laid on a very well-preserved mosaic of natural habitats, highlighting the coastal habitats and halophytic vegetation, marine and inland dunes, freshwater habitats, moorlands and temperate zone forests, natural and semi-natural herbaceous forests and formations. All this natural and cultural

heritage will soon integrate the Protected Landscape Area of Viana do Castelo's Coastline.

Tourist Attractions

Natural Monuments - Cliffs of Montedor and Canto Marinho (Carreço) and Pedras Ruivas (Norte Beach) Rock Engravings Pias Salineiras ("troughs" scraped in granite rock) Montedor Windmills, Carreço Montedor Lighthouse Agro-Maritime Centre of Carreço Beaches Pedestrian Routes Areosa Small Fort Estate, Chapel and Wayside Cross of Boa Viagem

Gastronomy and Wines

Codfish à la Viana, codfish à la Gil Eannes, lamprey, "rojões" (fried pork meat) à la Minho, traditional Viana sweets (torta de Viana and meia-lua de Viana), Vinho Verde wine.

Festivities and Events

Nossa Senhora da Agonia Pilgrimage, August Viana do Castelo Medieval Fair, June Viana do Castelo Book Fair, July "Jazz na Praça da Erva" Festival, July

Bike Rental and Repair

À Moda Antiga Largo João Tomás da Costa, nº63 4900-509 Viana do Castelo tel.: 258 023 229 e-mail: geniusgrowing@gmail.com http://amodaantiga.pt/

Bianinha Tours – Rent a Bike Viana Welcome Centre Praça do Eixo Atlântico 4900-040 Viana do Castelo tel.: 258 098 415 e-mail: vwc@vivexperiencia.pt www.vivexperiencia.pt

Bicicletas Lavarinhas Estrada da Papanata, nº 189 4900 - 470 Viana do Castelo tel.: 258 811 900/931 739 998 e-mail: info@lavarinhas.com www.lavarinhas.com

StressOff Bikes/Coffe/Running Estrada da Papanata, Loja nº 204, Fr.D 4900-470 Viana do Castelo tel.: 258 110 445 e-mail: stress.bike@sapo.pt

Viana Cycles (bike repair) Rua Ramalho Ortigão, nº161 4900-422 Viana do Castelo tel.: 258 847 376 e-mail: vianacycle@gmail.com www.vianacycles.pt

Closest Health Centre/Hospital

Hospital de Santa Luzia Estrada de Santa Luzia 4904-858 Viana do Castelo tel.: 258 802 100 e-mail: administracao@ulsam. min-saude.pt www.ulsam.min-saude.pt

Fauna/Birdwatching

The diversity of natural habitats, between the sea and the land, explains why one finds a very rich and diversified fauna (mammals, amphibians, reptiles, birds etc.), thus emphasizing the presence of some endemism. Due to the variety of species that can be observed throughout the year, the resident and migratory bird fauna is one of the many aspects that make Viana's Coastline a high-quality space.

Flora

The floristic biodiversity is notorious, characterized by some important endemic species Southwards from the Lima river we find very deep dune systems with a remarkable set of phyto associations. North of the Lima river, the rocky coast merged by dune systems offers an alternation of habitats to which various endemic species and phytoassociations, typical of the North Coast, arise

Parks/Nature Reserves

The greenway follows along a territorial area integrated in the National Ecological Reserve, underlining, within the scope of the Natura 2000 Network, the North Coast Sites of Community Importance (SIC PTCON0017 Litoral Norte) and the Lima River (SIC PTCON0020 Rio Lima). Besides an extremely rich and diversified geological (Geopark of Viana do Castelo's Coastline) and cultural heritage (Archaeological Stations and ethnographic experiences), emphasis is laid on a very well-preserved mosaic of natural habitats, highlighting the coastal habitats and halophytic vegetation, marine and inland dunes, freshwater habitats. moorlands and temperate zone forests, natural and semi-natural herbaceous forests and formations. All this natural and cultural heritage will soon integrate the Protected Landscape Area of Viana do Castelo's Coastline.

Tourist Attractions

Beaches; Water Sports; Surfing High Performance Centre (Centro de Alto Rendimento de Surf); Senhora das Areias Chapel S. Lourenço's Chapel; Lime kiln Galeão Mount; Natural Monument



 - Ribeira de Anha; Pias Salineiras ("troughs" scraped in granite rock);
Paço de Anha Village.

Gastronomy and Wines

Codfish à la Viana, codfish à la Gil Eannes, lamprey, "rojões" (fried pork meat) à la Minho, traditional Viana sweets (torta de Viana and meia-lua de Viana), Vinho Verde wine.

Festivities and Events

Nossa Senhora da Agonia Pilgrimage, August Viana do Castelo Medieval Fair, June Viana do Castelo Book Fair, July "Jazz na Praça da Erva" Festival, July

NORTH COAST Greenway South Section of Cabedelo - Ribeira Do Rodanho Viana do Castelo



Location: Viana Coast, south of the l ima river Beginning: In Cabedelo Avenue, Dargue, close to the southwestern edge of Viana do Castelo Trade Port End: In the access to Rodanho Beach Length: 2.007 metres Access: A28 Motorway, exit through the Dargue/Mazarefes bypass road, towards west along the roads N203 and N13. CP regional and interregional services of the Minho Line: Darque Railroad Stop. GPS coordinates: Beginning: N 41.682093 0 -8.824530 End: N 41.667970 0 -8.819345

This greenway begins on the

sand platform bearing the same

name, next to the estuary. It

protected corner of that body of

water, known as "Water Mirror".

Cabedelo Beach. The path begins

once again 700 metres south,

Rendimento de Surf (Surfing

and runs along the dune forest,

Network. It also borders with

geological site, Eastwards, a

campsite accompanies the

High Performance Centre),

which is part of the Natura

the "Ribeira do Rodanho"

beginning of the section.

next to the Centro de Alto

and stops at the car park of

runs along the margin of a



Bicycle Storage and Parking Locations

Parking area in the surroundings of the S. João Baptista Fort

Bike Rental and Repair

Bike Garage Av. Infante D. Henrique, nº520 r/c 4480 Vila do Conde tel.: 926 817 082 e-mail: geral@bikegarage.pt

Closest Health Centre/Hospital

Largo Dr. António José de Almeida 4480-711 Vila do Conde tel.: 252 299 100 e-mail: ca@chpwc.min-saude.pt www.chpwc.pt

Centro de Saúde de Vila do Conde Rua Dr. António José de Sousa Pereira 4480-807 Vila do Conde tel.: 252 299 030 e-mail: acespovoa-vconde@ csvconde.min-saude.pt

Centro de Saúde - Unidade de Saúde Familiar Navegantes Av. D. Manuel I 4480-793 Vila do Conde tel.: 252 611 148 e-mail: usfnaveg@csvconde.min-saude.pt

Fauna/Birdwatching

Dune Preservation of the Atlantic Front

Flora

Dune Preservation of the Atlantic Front



Parks/Nature Reserves Old Primary Dune northwards from the S. João Fort

Tourist Attractions

S. João Baptista Fort - Property of Public Interest (PPI) Nossa Senhora da Guia Church -Property of Public Interest (PPI) Nossa Senhora dos Navegantes Church, Caxinas

Gastronomy and Wines

Roast kid, small sardines à la Caxinas and a whole variety of fresh fish and seafood. Conventual confectionery from the Santa Clara or Vairão Monasteries recipes, "folar de Páscoa" (Easter cake) and "rosca" (traditional sweet bread).

Festivities and Events

Nossa Senhora da Guia Festivity, end of January/beginning of February Nossa Senhora dos Navegantes Festivity, Caxinas, first week of August *Nelo Summer Challenge* - Sea Kayak International Competition, beginning of September Medieval Market and entertainment in the surrounding area of the S. João Baptista Fort, March/Aoril This is a cycle track with a practically flat longitudinal profile and a completely paved road. It runs side by side along the maritime promenade, which is widely used for walking. It has support areas with equipment for exercising, as

well as water supply points.

Location: Avenida Brasil and Avenida Infante D. Henrique Beginning: Passeio Manuel Barros. next to S. João Fort End: Limit of the municipality with a connection to the sea front cycle track of Póvoa de Varzim Lenath: 3.700 metres Access: Road: Direction northsouth - take the A28 Motor way or the N13 road, with exits in Vila do Conde. Direction east-west - take the A7 Motorway or the N206 road, with exits in Vila do Conde. Railway: surface underground with exits in the stations of Santa Clara (except express service); Vila do Conde or Portas Fronhas GPS coordinates: Beginning: N 41.342576 0 -8.752785 End: N 41.372451 0 -8.761692







Bike Rental and Repair

Bike Garage Av. Infante D. Henrique, nº 520 r/c Vila do Conde tel.: 926 817 082 e-mail: geral@bikegarage.pt

Closest Health Centre/Hospital

Centro Hospitalar Póvoa de Varzim/ Vila do Conde, Unidade de Vila do Conde Largo Dr. António José de Almeida 4480-711 Vila do Conde tel.: 252 299 100 e-mail: ca@chpwc.min-saude.pt www.chpwc.pt Centro de Saúde de Vila do Conde Rua Dr. António José de Sousa Pereira 4480-807 Vila do Conde tel.: 252 299 030 e-mail: acespovoa-vconde@ csvconde.min-saude.pt

Centro de Saúde - Unidade de Saúde Familiar Navegantes Av. D. Manuel 4480-793 Vila do Conde tel.: 252 611 148 e-mail: usfnaveg@csvconde. min-saude.pt

Tourist Attractions

Santa Clara Monastery, PPI

Monastery Church, MN Aqueduct, MN Nossa Senhora da Encarnação Convent St. Francis' (São Francisco) Convent Public Archive, Memory Centre, Largo de São Sebastião

Gastronomy and Wines

Roast kid, small sardines à la Caxinas and a whole variety of fresh fish and seafood. Conventual confectionery from the Santa Clara or Vairão Monasteries recipes, "folar de Páscoa" (Easter cake) and "rosca" (traditional sweet bread).

Festivities and Events

Memories in the Fest Centre -Memory Centre, first weekend of September Ash Procession – St. Francis' (S. Francisco) Church, first Sunday of Lent Santo Amaro's Pilgrimage, Santo

Amaro's Chapel, 15th of January Twelfth Night - Lapa Church, 5th of January

AVENIDA DA LIBERDADE CYCLE TRACK VILA DO CONDE

Avenida da Liberdade Cvcle

Track is a double cycle track

that runs parallel along the

light rail (Metro) track.

inside the city. This is a

completely paved cycle

track, with a longitudinal

Ave Coastal Road Cycle

track.

profile with a less than 1%

slope and a connection to the



Beginning: Avenida Alexandre Herculano End: Avenida Portas Fronhas Length: 3.100 metres (x2) Access: Road: north-south direction - take the A28 Motorway or the N13 road, with exits in Vila do Conde. East-west direction - take the A7 Motorway or the N206 road, with exits in Vila do Conde. Railway: light-rail (Metro) with exits in the stations of Santa Clara (except express service); Vila do Conde; Alto de Pêga (except express service) and Portas Fronhas GPS coordinates: Beginning: N 41.358862

Location: Avenida da Liberdade

Beginning: N 41.358862 O -8.732950 **End:** N 41.369008 O -8.749199

AVENIDA DO CASTELO CYCLE TRACK VILA DO CONDE





Location: Avenida do Castelo Beginning: Avenida Júlio Graça End: Avenida do Brasil Length: 640 metres (x2) Access: Road: Direction northsouth - take the A28 Motorway or the N13 road, with exits in Vila do Conde, East-west direction – take the A7 Motorway or the N206 road, with exits in Vila do Conde. Railway: light rail (Metro) with exits in the stations of Vila do Conde and Santa Clara (except express service). **GPS** coordinates: Beginning: N 41.347080 0 -8.745994 End: N 41.342956 0 -8.750619

Avenida do Castelo Cycle Track is made of two lanes that run parallel to Avenida do Castelo's Avenue's road. It has a longitudinal profile practically flat and is completely paved. This cycle track also connects the Coastal Road Cycle track to the City's Game Park.

Bicycle Storage and Parking Locations

Parking area in the surroundings of the São João Baptista Fort

Bike Rental and Repair

Bike Garage Av. Infante D. Henrique, nº520 r/c 4480 Vila do Conde tel.: 926 817 082 e-mail: geral@bikegarage.pt

Closest Health Centre/Hospital

Centro Hospitalar Póvoa de Varzim/ Vila do Conde - Unidade de Vila do Conde Largo Dr. António José de Almeida 4480-711Vila do Conde tel.: 252 299 100 e-mail: ca@chpwc.min-saude.pt www.chpwc.pt

Centro de Saúde de Vila do Conde Rua Dr. António José de Sousa Pereira, 4480-807 Vila do Conde tel.: 252 299 030 e-mail: acespovoa-vconde@ csvconde.min-saude.pt

Tourist Attractions

São João Baptista / St. John Baptist Fort - Property of Public Interest, PPI Nossa Senhora da Guia Church - Property of Public Interest, PPI Nossa Senhora dos Navegantes Church, Caxinas

Gastronomy and Wines

Roast kid, small sardines à la Caxinas and a whole variety of fresh fish and seafood. Conventual confectionery from the Santa Clara or Vairão Monasteries recipes, "folar de Páscoa" (Easter cake) and "rosca" (traditional sweet bread).

Festivities and Events

Nossa Senhora da Guia Festivity, end of January/beginning of February Nossa Senhora dos Navegantes Festivity, Caxinas, first week of August *Nelo Summer Challenge* - Sea Kayak International Competition, beginning of September Medieval Market and entertainment in the surrounding area of the S. João Batista Fort, March/April



AVENIDA NASSICA CYCLE TRACK VILA DO CONDE



Bike Rental and Repair

Bike Garage Rua S. Miguel o Anjo, nº 1131 Argivai - Póvoa de Varzim tel.: 926 817 082 e-mail: bikegarage.reservas@gmail.com

Closest Health Centre/Hospital

Centro Hospitalar Póvoa de Varzim/ Vila do Conde Largo Dr. António José de Almeida 4480-711 Vila do Conde tel.: 252 299 100 e-mail: ca@chpwc.min-saude.pt www.chpwc.pt Centro de Saúde de Vila do Conde Rua Dr. António José de Sousa Pereira 4480-807 Vila do Conde tel.: 252 299 030 e-mail: acespovoa-vconde@ csvconde.min-saude.pt

Unidade de Saúde Familiar de Modivas Rua do Padrão, nº166 Modivas - Vila do Conde tel.: 229 272 024 e-mail: usf4373a@csmodivas.min-saude.pt

Tourist Attractions Vila do Conde Style Outlet, Modivas

Gastronomy and Wines

Roast kid, small sardines à la Caxinas and a whole variety of fresh fish and seafood. Conventual confectionery from the Santa Clara or Vairão Monasteries recipes, "folar de Páscoa" (Easter cake) and "rosca" (traditional sweet bread). Paved with ceramic tile, part of the longitudinal profile of this cycle track forms an arc that crosses unevenly the light rail (Metro) line.

Location: Avenida Nassica. Parish of Modivas Beginning: Rua EN13/Rua da Aldeia Nova, Modivas End: Rua dos Combatentes, Vila Chã Length: 875 metres Access: Road: A28 Motorway (exit 13) or N13 road (exit km. 16.35) Railway: light rail / Metro (exit in the station of Modivas-centro) GPS coordinates: Beginning: 41°18'14"N 8°42'14"W End: 41°17'59"N 8°42'41"W



Bike Rental and Repair

Bike Garage Av. Infante D. Henrique, nº520 r/c Vila do Conde / tel.: 926 817 082 e-mail: geral@bikegarage.pt

Closest Health Centre/Hospital

Centro Hospitalar Póvoa de Varzim/ Vila do Conde - Unidade de Vila do Conde Largo Dr. António José de Almeida 4480-711 Vila do Conde tel.: 252 299 100 e-mail: ca@chpwc.min-saude.pt www.chpwc.pt

Centro de Saúde de Vila do Conde Rua Dr. António J. Sousa Pereira 4480-807 Vila do Conde tel.: 252 299 030 e-mail: acespovoa-vconde@ csvconde.min-saude.pt

Tourist Attractions

Sixteenth century Mill (left bank of the Ave river) Monument to the Dead of World War I.

Gastronomy and Wines

Roast kid, small sardines à la Caxinas and a whole variety of fresh fish and seafood. The conventual confectionery is a secular tradition in Vila do Conde. The typical sweets - "folar de Páscoa" (Easter cake) and "rosca" (traditional sweet bread) are also very traditional in some parishes.

Festivities and Events

Nossa Senhora da Guia Festivity, end of January/beginning of February Nossa Senhora dos Navegantes Festivity, Caxinas, first week of August *Nelo Summer Challenge* - Sea Kayak International Competition, beginning of September Medieval Market and entertainment in the surrounding area of the S. João Baptista Fort, March/April

AVE COASTAL ROAD CYCLE TRACK VILA DO CONDE



Following along the bank of the Ave river, this cycle track is completely paved and has a longitudinal profile practically flat. It is also connected to Avenida da Liberdade Cycle track

Faria End: Rua Afonso Costa Length: 680 metres Access: Road: For the northsouth direction take the A28 Motorway or the N13 road, with exits in Vila do Conde and for the east-west direction take the A7 Motorway or the N206 road (Vila do Conde exit) Railway: light rail (Metro) with exits in the stations of Vila do Conde and Santa Clara (except express service) GPS coordinates: Beginning: N 41.351938 0 -8.737288 End: N 41.355036 0 -8.730950

Location: Avenida do Ave

Beginning: Avenida Figueiredo



ESPAÇO NATUREZA CYCLE TRACK VILA DO CONDE



Bike Rental and Repair

Bike Garage Av. Infante D. Henrique, nº520 r/c 4480 Vila do Conde tel.: 926 817 082 e-mail: geral@bikegarage.pt

Closest Health Centre/Hospital

Centro Hospitalar Póvoa de Varzim - Vila do Conde Unidade de Vila do Conde Largo Dr. António José de Almeida 4480-711 Vila do Conde tel.: 252 299 100 e-mail: ca@chpwc.min-saude.pt www.chpwc.pt Centro de Saúde de Vila do Conde Rua Dr. António José de Sousa Pereira 4480-807 Vila do Conde tel.: 252 299 030 e-mail: acespovoa-vconde@ csvconde.min-saude.pt

Unidade de Saúde Familiar de Modivas Rua do Padrão, 166 4485-591 Modivas-Vila do Conde tel.: 229 272 024 e-mail: usf4373a@csmodivas.min-saude.pt

Tourist Attractions

Santa Clara Monastery, PPI

Monastery Church, NM Aqueduct, NM Nossa Senhora da Encarnação, St. Francis' (São Francisco) Convent Public Archive - Memory Centre, São Sebastião Square

Gastronomy and Wines

Roast kid, small sardines à la Caxinas and a whole variety of fresh fish and seafood. Conventual confectionery from the Santa Clara or Vairão Monasteries recipes, "folar de Páscoa" (Easter cake) and "rosca" (traditional sweet bread).

Festivities and Events

Memories in the Fest Centre -Memory Centre, first weekend of September Ash Procession – St. Francis' (São Francisco) Church, first Sunday of Lent

Santo Amaro's Pilgrimage, Santo Amaro's Chapel, 15th of January Twelfth Night - Lapa Church, 5th of January With the particularity of being connected to a Metro (light rail) station, this cycle track is completely paved and has a longitudinal descending profile, in the east/west direction, with a moderate average slope (about 5%). Location: Mindelo, Vila do Conde Beginning: Rua da Estrada Velha, Mindelo End: Rua de Tróia, Light rail (Metro) "Espaço Natureza" in Mindelo Length: 460 metres Access: Road: A28 Motorway (exit 14) or N13 road (exit km 18,6) Railway: light rail (Metro), exit in the "Espaço Natureza" station GPS coordinates: Beginning: N 41.317678 0 -8.722543 End: N 41.320495 0 -8.718509



Bike Rental and Repair Bike Garage Av. Infante D. Henrique, nº520 r/c 4480 Vila do Conde tel.: 926 817 082 e-mail: geral@bikegarage.pt

Closest Health Centre/Hospital

Centro de Saúde USF Santa Clara/ Aqueduto Rua Dr. António José de Sousa Pereira 4480-807 Vila do Conde tel.: 252 299 030 e-mail: acespovoa-vconde@ csvconde.min-saude.pt

Centro de Saúde USF de Modivas Rua do Padrão, nº166 4485-591 Modivas - Vila do Conde tel.: 229 272 024 e-mail: usf4373a@csmodivas. min-saude.pt Centro de Saúde USF de Santo Amaro Rua do Parque 4485-324 Labruge - Vila do Conde tel.: 229 271 082 e-mail: usfsantamaro@gmail.com

Fauna/Birdwatching

In the Regional Protected Landscape of the Vila do Conde Coastline and in the Ornithological Reserve of Mindelo.

Flora

In the Regional Protected Landscape of the Vila do Conde Coastline and in the Ornithological Reserve of Mindelo: sand dune



belts, cliffs, wetlands, soils and agricultural areas.

Parks/Nature Reserves

Regional Protected Landscape of the Vila do Conde Coastline Ornithological Reserve of Mindelo.

Tourist Attractions

Regional Protected Landscape of the Vila do Conde Coastline Ornithological Reserve of Mindelo S. Paio "Castro" (hill fort) from the Iron Age, considered the only maritime hill fort of the Portuguese part of the Peninsular Northwest Moreiró Beach Parishes of Azurara, Árvore, Mindelo, Vila Chã and Labruge and respective bathing areas

Gastronomy and Wines

Roast kid, small sardines à la Caxinas and a whole variety of fresh fish and seafood. Conventual confectionery from the Santa Clara or Vairão Monasteries recipes, "folar de Páscoa" (Easter cake) and "rosca" (traditional sweet bread).

Festivities and Events

Azurara Beach Party, last Saturday of August

SOUTH COAST GREENWAY VILA DO CONDE



mouths of Ave and Onda rivers Beginning: Rua das Salinas. Azurara End: Municipality limit, Labruge Length: 8,600 metres Access: Road: Through the A28 Motorway (exits number 13 or number 14). Through the N13 road with exits in Árvore (Km20); Mindelo (Km17.8); Vila Chã (Km16.4) and Vilar (Km13.8) Railway: light rail (Metro) with exits in the stations of Varziela. Espaço Natureza, Mindelo, Modivas-norte, Modivas-centro and Modivas-sul GPS coordinates: Beginning: N 41.340396 0 -8.745369 End: N 41.270440 0 -8.726210

Location: Seafront, between the

South Coast Greenway follows along the coastline, south of Ave, in the parishes of Azurara, Árvore, Mindelo, Vila Chã and Labruge. It is a pedestrian and cycle route that runs along the entire coast of the municipality, south of the Ave River. It covers almost 8.600 metres, of which 6,000 metres correspond to raised wooden walkways, 2,000 metres for walks and paths in the crossing between villages and 600 metres for local roads. between the promontory of Sampaio and the Labruge beach.



Location: Maintenance Circuit Beginning: Bus Terminal End: Near the Touristic Complex of Peneireiro Length: 500 metres Access: IP2 and IC5 Roads, Vila Flor GPS coordinates: Beginning: 41°18'9.01"N 7°9'21.16"W End: 41°17'52.92"N 7°9'40.45"W This route allows cyclists to go from the Bus Terminal to the surroundings of the Tourist Complex of Peneireiro. Made in painted porous concrete, surrounded by agricultural land, the surrounding landscape of vineyards and olive trees stands out.





Closest Health Centre/Hospital Centro de Saúde de Vila Flor tel.: 278 510 000

Fauna/Birdwatching Podiceps Cristatus

Flora Pine trees, cork oaks, eucalyptus

Picnic Parks

There are two Picnic Parks: one near the reservoir and the other near the local stadium.

Parks/Nature Reserves Campsite, Mini Zoo, Picnic Park

Tourist Attractions Public Swimming pool Campsite Peneireiro Reservoir Maintenance Circuit Mini Zoo Picnic Park Local Stadium

Gastronomy and Wines

Roast lamb and kid. "enchidos" (typical Portuguese smoked sausages), bread baked in woodfired oven, "folar" (Easter cake) and "económicos" (typical sweet). Olive oil from Vila Flor and PDO Douro wines.

Festivities and Events Raid TT, February or March

Accessibility for People with Reduced Mobility

All the accesses to the River Path Rail trail do not have architectonical barriers and are accessible for people with reduced mobility.

Bike Rental and Repair

Animaminho Parque de Lazer do Castelinho tel.: 962 892 606 e-mail: info@nimaminho.eu www.animaminho.eu

Olá Vida Rua César Maldonado tel.: 964 994 420 e-mail: info@olavida.pt www.olavida.pt

Closest Health Centre/Hospital

Centro de Saúde de Vila Nova de Cerveira Largo das Oliveiras tel.: 251 795 289

Hospital da Luz Av. Manuel José Lebrão tel.: 251 706 100

Hospital Santa Luzia de Viana do Castelo Estrada de Santa Luzia tel.: 258 802 100 e-mail: administracao@ulsam. min-saude.pt

www.ulsam.min-saude.pt

Fauna/Birdwatching

The following species make for important habitats: the mallard, the heron, the cormorant and the kingfisher. Mammals: otter and European pine marten. Amphibians: Perez's frog, newt and salamander. Fishes: bogue, European chub and trout.

Flora

The flora is dominated by dense tree formations of riverine forests, consisting essentially of alders, poplars and shrub species such as elderberry and reeds.

Picnic Parks

Moutorros Picnic Park Lenta Beach Picnic Park Castelinho Leisure Park Nossa Senhora da Encarnação Park

Parks/Nature Reserves

Castelinho Leisure Park

Tourist Attractions

Moutorros Picnic Park in Vila Meã Lenta River Beach in Lovelhe Cultural Forum and Cerveira Biannual Museum Historic Centre and Castle of Cerveira Castelinho Leisure Park Minho River Aquamuseum



Mota River Beach in Gondarém Deer Viewpoint São Paio's Convent Interpretative Centre of the Gávea Mills

Gastronomy and Wines

Shad thresh, marinated shad, fried shad and boiled shad. Lamprey rice, lamprey à la Bordalesa, "galo de cabidela" (cock and giblets rice) and deer à la D. Dinis. Corn biscuit, "trovador" and "cerveirenses" (typical sweets), rice pudding and custard.

Festivities and Events Cerveira International Art

RIVER PATH RAIL TRAIL VILA NOVA DE CERVEIRA



Location: Banks of the Minho River Beginning: Mota Beach (Parish of Gondarém – Vila Nova de Cerveira) End: Montorros Picnic Park (Parish of Vila Meã - Vila Nova de Cerveira) Length: 12,600 metres Access: Mota Beach in Gondarém, Ligo Pier in Gondarém. Castelinho Leisure Park in Vila Nova de Cerveira. Lenta Beach in Lovelhe, Lentas in Reboreda. Furnas (Caves) in Campos and Montorros Picnic Park in Vila Meã GPS coordinates: Beginning: 41°55'13.28"N 8°46'24.44"W End: 41°59'21.49"N 8°41'08.38"W

Biannual, from July until September Local Festivities in honour of São Sebastião, first weekend of August Acoustic Cerveira, August History Fest, August

The River Path Rail trail follows along the left bank of the Minho River, in a place of great scenic beauty, that allows visitors to fully admire the Estuary of the Minho River: the riverbed, riparian galleries, islands and the calming scent of the sea breeze. It is quite an isolated route, except in some sections where the path is crossed mainly by green spaces of collective use and leisure areas. Throughout the rest of the track, the human presence is felt since agricultural activity hans been practically abandoned.







Closest Health Centre/HospitalParks/Nature ReservesCentro Hospitalar Médio AveVinhal ParkRua Arthur Cupertino de Miranda,Gondifelos CampsiteApartado 31Apartado 31

4764-958 Vila Nova de Famalição

tel.: 252 300 800/252 311 917

e-mail: hfamalicao@hfamalicao.

Extensão de Saúde de Gondifelos

In the riparian area of the River East

Tourist Attractions

Vinhal Park Casa do Vinhal Senhor do Monte Chapel and Viewpoint Parish Church of Outiz Parish Church of Cavalões Capela das Almas (Chapel of the Souls) São Gonçalo's Chapel São Veríssimo's Bridge Quinta de Cruges (Villa) Conjunto de Penices (Mills), Mocha Mill House and Sr. Raposo Mill House

Gastronomy and Wines

Louro Cheese (from the parish of Louro) and Vinho Verde wine.

Festivities and Events

Festivity in honour of Santo António - Vila Nova de Famalicão, 13th of June Festivity in honour of the Blessed Sacrament - Brufe, first weekend of July Festivities in honour of São Martinho – Cavalões, third weekend of September Annual Onion Fair - Gondifelos, last Sunday of August

FAMALICÃO - PÓVOA DE VARZIM RAIL TRAIL VILA NOVA DE FAMALICÃO

The Vila Nova de Famalição

Rail Trail is the result of the

recovery work carried by the

City Hall on the old railway

line between Famalicão and the city of Póvoa de Varzim,

under a protocol signed in

route stretches between

Famalicão and the limit of

partnership with REFER. The

the municipality, in the parish

of Gondifelos, covering 10.2

It is located in a rural and

of "Verde Minho" (Green

Minho). Surrounded by

woods and hills, typical

forest area, right in the heart

kilometres.



Location: Vila Nova de Famalicão, Brufe, Louro, Outiz, Cavalões and Gondifelos Beginning: Vila Nova de Famalicão End: Gondifelos Length: Junction of V.N. de Famalicão: 10,000 metres, total of 29,000 metres Access: Vila Nova de Famalicão Railway Station, roads: N206 and N204 GPS coordinates: Beginning: N 41.413932 0 -8.528108 End: N 41.411261 0 -8.622836

villages and vineyards, this route is an excellent way to enjoy the region's nature and to practice sports in a wonderful and relaxing environment.

Picnic Parks

(linha azul)

min-saude.pt

tel.: 252 952 139

Fauna/Birdwatching

Gondifelos Picnic Park

Location: Areinho de Oliveira do Douro Beginning: Quebrantões Pier End: Alameda do Areinho (Avenue) Length: 1,375 metres Access: From the west side (at Largo Luís I) through Rua Cabo Simão (Santa Marinha); from the south/west side, through Rua Manuel Pinto de Lima; Rua Silva Tapada (Oliveira do Douro) from the east/south side, Rua do Mirante/Rua do Areinho (Oliveira do Douro)

GPS coordinates:

Beginning: N 41.137458 0 -8.596269 End: N 41.139511 0 -8.581500

You can access the beginning of the Areinho de Oliveira do Douro Cycle track, at Quebrantões Pier, starting at Largo D. Luís I and through Rua Cabo Simão. It crosses the Quebrantões Valley. covering 550 metres. This route allows you to contemplate the view over the river and some of its bridges. Southwards, you can admire Quebrantões Valley's landscape. The Areinho de Oliveira do Douro cycle track begins at the end of the walkway. It goes around the Areinho Garden



AREINHO DE

CYCLE TRACK

VII A NOVA DE GAIA

OLIVEIRA DO DOURO

and follows along the Alameda do Areinho (Avenue), for 760 metres.

Accessibility for People with Reduced Mobility

There is access for people with reduced mobility.

Bicycle Storage and Parking Locations

You can find bicycle storage and parking locations along the riverbank.

Bike Rental and Repair Efungpstours

Rua Cândido dos Reis, nº55



4400-072 Vila Nova Gaia tel.: 220 923 270/914 173 671/ 913 496 213 e-mail: info@efungpstours.com www.efungpstours.com

Closest Health Centre/Hospital

Centro Hospitalar de Vila Nova de Gaia/Espinho Rua Conceição Fernandes 4434-502 Vila Nova de Gaia tel.: 227 865 100 e-mail: geral@chvng.min-saude.pt www.chvng.pt

Fauna/Birdwatching

Quebrantões Valley: being a purely agricultural valley you can still

observe animals grazing and the agricultural activity. Areinho de Oliveira do Douro: Starling, ruddy turnstone, blackheaded gull, common chiffchaff, European pied flycatcher and migratory birds.

Flora

Quebrantões Valley: alluvial soil crossed by two water lines, with riverside and riparian vegetation. Extensive forests of oaks, poplars and willows. Areinho Garden: plane trees Alameda do Areinho (Avenue): plane trees and ash trees.

Tourist Attractions

Historic Centre Port Wine Cellars River cruises Corpus Christi Convent Monastery of the Pilar Mountain D. Luiz I Bridge Dona Maria Pia Bridge Infante Bridge Freixo Bridge

Gastronomy and Wines

The privileged location of Vila Nova de Gaia, overlooking the sea and the river, allowed for its gastronomy to be enriched. Vila Nova de Gaia's cuisine is dedicated to the typical flavours of fish, in



which the lamprey, the shad and the stew stand out. In the inland area, traditional dishes of pork, kid and chicken are the most popular. The "caldo verde" (traditional green broth), along with "broa" (type of cornbread) from Avintes, is the perfect complement to the main course. The typical "dessert" *Velhotes* is a must-have in the local pilgrimage festivities. The Port wine, a nectar with a unique distinctive flavour, is the perfect choice to have with Gaia's rich cuisine.

Festivities and Events

Festivity in honour of Santo António do Freixieiro, 9th until the 12th of June Festivities in honour of S. Tiago, 22nd until the 25th of July Festivities in honour of Santa Eulália, 19th until the 22nd of August

Accessibility for People with Reduced Mobility

Vila Nova de Gaia waterfront has privileged the conditioned mobility, through the implementation of appropriate signalling, accesses, reserved parking areas, toilets and other support facilities.

Bicycle Storage and Parking Locations

You can find bicycle storage and parking locations along Gaia's Waterfront.

Bike Rental and Repair

Oporto Moto Rent Rua da Praia, nº430 Douro Marina - Loja4 4400-554 Vila Nova de Gaia tel.: 220 993 160/914 133 499 e-mail: info@oportomotorent.com www.oportomotorent.com

RégiaBike (repairing) Rua da Estação, nº710 - Granja 4410-178 São Félix da Marinha / VNG tel.: 223 187 967 e-mail: regiabike@gmail.com www.regiabike.com

Closest Health Centre/Hospital

Centro Hospitalar de Vila Nova de Gaia/Espinho Rua Conceição Fernandes 4434-502 Vila Nova de Gaia tel.: 227 865 100 e-mail: geral@chvng.min-saude.pt www.chvng.pt

Hospital Privado da Arrábida (Private Hospital) Praceta Henrique Moreira, nº150 4400-346 Afurada VNG tel.: 223 776 800 e-mail: geral@hospitaldaarrabida.pt www.hospitaldaarrabida.pt

Fauna/Birdwatching

Throughout the annual cycle, in the estuary of the Douro river there are kingfishers, cormorants, herons, great white egrets, sandpipers, turnstones, golden plovers, red knots, seagulls of various species, among many other birds. The São Paio's bay is the perfect place for birdwatchers.

Flora

In the Douro Estuary Reserve, the profusion of plants adapted to this environment creates aquatic labyrinths, drawn by stems and roots. Among other plants, in this marsh you can find the sea purslane (*Halimione portlulacoides*) and several species of dune flora like the *Jasione lusitanica*, sea holly, cotton weed and sea rockets.

Picnic Parks

Alameda do Senhor da Pedra (Lord of the Rock Avenue)

Parks/Nature Reserves

Nature Reserve of the Douro Estuary and Valley of S. Paio Park Aguda Dunes Park

Tourist Attractions

Fishing Area of Afurada Interpretative Centre of the bida.pt Afurada Heritage Local Nature Reserve of the Douro Estuary Blue flag Beaches in the Douro Marina

> Campsite School Horses - Horse riding Centre of Valadares Senhor da Pedra (Lord of the Rock) Chapel Fishmarket/Aguda Beach Aguda Coastal Station

Gastronomy and Wines

The privileged location of Vila Nova de Gaia, overlooking the sea and the river, allowed for its gastronomy to be enriched. Vila Nova de Gaia's cuisine is dedicated to the typical flavours of fish, in which the lamprey, the shad and the stew stand out. In the inland area, traditional dishes of pork, kid and chicken are the most popular. The "caldo verde" (traditional green broth), together with "broa" (type of cornbread) from Avintes, is the perfect complement to the main course. The typical "dessert"



Velhotes is a must-have in the local pilgrimage festivities. The Port wine, a nectar with a unique distinctive flavour, is the perfect choice to have with to Gaia's rich cuisine.

Festivities and Events

"Marés Vivas" Festival, second half of July S. Pedro of Afurada, 29th of June Senhor da Pedra (Lord of the Rock) Pilgrimage, weekend before the

Corpus Christi holiday Nossa Senhora da Nazaré Festivities - Aguda, on the last but one Sunday of August

CABEDELO - AGUDA Cycle Track Vila Nova de Gaia



The cycle track between Foz do Cabedelo and Aguda Beach makes the transition between the river and maritime scenery. With an incomparable natural beauty. it offers a panoramic view of the ornithological nature reserve of the Douro estuary and the beaches awarded with the blue flag and gold quality. During this journey. you can catch a glimpse of the Sr. da Pedra (Lord of the Rock) Chapel, considered an icon among the religious architectural heritage. This route ends in Aguda, where vou can visit the Marine Aguarium - Estação Litoral da Aguda (ELA - Portuguese Zoo Park) and get to know the characteristics of the sea people. Along the track, the pavement is in coloured

Location: Cabedelo and Waterfront Beginning: Cabedelo End: Aguda Beach Length: 12.000 metres Access: By car: from Arrábida Bridge directions: take the A1 Motorway, Rua António Bessa Leite and the A1 Motorway to Rua Abílio de Azevedo in Lagos. Take the "Afurada" exit on the A1 Motorway. At the roundabout, take the third exit to Rua Abílio de Azevedo, Continue to Rua da Praia (Beach Street), Head towards Avenida Deoceliano Monteiro and then to Rua da Praia (Beach Street) where you will find the beginning of this cycle track By bus: lines 11 and 12 of the Espirito Santo company - Porto-Lavadores By train: railroad stops of Aguda and Granja, where several urban

and regional trains stop **GPS coordinates:**

Beginning: N 41.138579 O -8.658092 End: N 41.044789 O -8.652553

bituminous, well signalled and identified, served by a panoply of supporting infrastructures, thus allowing an easy and safe circulation by the user.

196 | NORTHERN PORTUGAL

Location: Historic Centre Beginning: Via Rosa Mota End: Madalena Beach Length: 5,000 metres Access: By car: from Luís I Bridge. Directions: head south towards Largo Dom Luis I and continue until Avenida Ramos Pinto. Turn left towards Rua Serpa Pinto, stay on its right side to continue in that street and turn left towards Via Rosa Mota, where the Historic Centre Cycle track begins

By train: General Torres railroad stops, where several urban and regional trains stop

GPS coordinates:

Beginning: N 41.132825 0 -8.615696 End: N 41.106396 0 -8.661567

HISTORIC CENTRE - WATERFRONT CYCLE TRACK VILA NOVA DE GAIA



The Historic Centre -Waterfront (Madalena) Cycle track is connected to the Cabedelo - Aguda Cycle track. This is a cycle track with medium difficulty and more pronounced slopes in the section of Avenida Manuel de Oliveira. Its main characteristic is a predominantly urban landscape marked by intense traffic. Along the track, the pavement is in coloured bituminous, well signalled and identified, allowing an easy and safe circulation.



Accessibility for People with Reduced Mobility

Vila de Gaia waterfront has privileged reduced mobility, through the implementation of walkways and appropriate signage, reserved parking areas, toilets and other support facilities.

Bicycle Storage and Parking Locations

You can find bicycle storage and parking locations along Gaia's Waterfront.

Bike Rental and Repair

Efungpstours Rua Cândido dos Reis, nº55 4400-072 Vila Nova Gaia tel.: 220 923 270/914 173 671/ 913 496 213 e-mail: info@efungpstours.com www.efungpstours.com

Closest Health Centre/Hospital

Centro Hospitalar de Vila Nova de Gaia/Espinho Rua Conceição Fernandes 4434-502 Vila Nova de Gaia tel.: 227 865 100 e-mail: geral@chvng.min-saude.pt www.chvng.pt

Hospital Privado de Gaia - Unidade Trofa Saúde Rua Fernão de Magalhães, nº 2 - Fração E 4404-501 Vila Nova de Gaia tel.: 220 439 600/220 439 591 e-mail: geral@hospitalprivadodegaia.pt www.hospitalprivadodegaia.pt

Parks/Nature Reserves

Quinta das Devesas Park: Camellia Garden in Rua D. Leonor de Freitas, number 162.

Tourist Attractions

Historic Centre Port Wine Cellars River cruises Corpus Christi Convent Quinta do Fojo Golf Club Blue flag Beaches Campsite

Gastronomy and Wines

The privileged location of Vila Nova de Gaia, overlooking the sea and the river, allowed for its gastronomy to be enriched. Vila Nova de Gaia's cuisine is dedicated to the typical flavours of fish, in which the lamprey, the shad and the stew stand out. In the inland area, traditional dishes of pork, kid and chicken are the most popular. The "caldo verde" (traditional green broth), together with "broa" (type of cornbread) from Avintes, is the perfect complement to the main course. The typical "dessert" Velhotes is a must-have in the local pilgrimage festivities. The Port wine, a nectar with a unique distinctive flavour, is the perfect choice to have with Gaia's rich cuisine.

Festivities and Events

São Gonçalo, first Sunday after the 10th of January St. John (São João), 24th of June Santa Marinha Festivities, second half of July

Accessibility for People with Reduced Mobility

Vila de Gaia waterfront has privileged reduced mobility, through the implementation of walkways and appropriate signage, reserved parking areas, toilets and other support facilities.

Bicycle Storage and Parking Locations

You can find bicycle storage and parking locations along Gaia's Waterfront.

Bike Rental and Repair

RégiaBike (repairing) Rua da Estação, 710 - Granja 4410-178 São Félix da Marinha / VNG tel.: 223 187 967 e-mail: regiabike@gmail.com www.regiabike.com

Closest Health Centre/Hospital

Centro Hospitalar de Vila Nova de Gaia/Espinho Rua Conceição Fernandes 4434-502 Vila Nova de Gaia tel.: 227 865 100 e-mail: geral@chvng.min-saude.pt www.chvng.pt

Flora

Several species of dune flora can be found here, like the *Jasione lusitanica*, sea holly, cotton weed and sea rocket.



Picnic Parks

Alameda do Senhor da Pedra (Lord of the Rock Avenue).

Tourist Attractions

S. Félix da Marinha Beach Granja Beach Boca-mar Beach Brito Beach

Gastronomy and Wines

The privileged location of Vila Nova de Gaia, overlooking the sea and the river, allowed for its gastronomy to be enriched. Vila Nova de Gaia's cuisine is dedicated to the typical flavours of fish, in which the lamprey, the shad and the stew stand out. In the inland area, traditional dishes of pork, kid and chicken are the most popular. The "caldo verde" (traditional green broth), together with "broa" (type of cornbread) from Avintes, is the perfect complement to the main course. The typical "dessert" *Velhotes* is a must-have in the local pilgrimage festivities. The Port wine, a nectar with a unique distinctive flavour, is the perfect choice to have with Gaia's rich cuisine.

Festivities and Events

São Félix and Mártir São Sebastião Festivity, closest Sunday to the 1st

of August

Nossa Senhora das Necessidades Festivity, Sunday before the 15th of August Nossa Senhora do Amparo Festivity, São Vicente and São Tomé, first Sunday of September Senhora da Soledade Festivity, closest Sunday to the 15th of September

GRANJA - SÃO FÉLIX DA MARINHA CYCLE TRACK VILA NOVA DE GAIA





This cycle track starts next to the Solverde Hotel, in Granja and connects the cycle track of Cabedelo -Aguda to the cycle track of the neighbouring city of Espinho. It has a pavement in coloured bituminous, vertical signage and is physically separated from the motorized ways, allowing users to go for a ride with greater security. Location: Grania and S. Félix da Marinha Beginning: Granja End: Espinho Length: 2,500 metres Access: By car: from Arrábida Bridge, directions: A1, A44 and A29 Motorways to Arcozelo, second exit of A29 and head to Rua Oliva Teles until Granja Beach By train: railroad stops of Granja, where several urban and regional trains stop GPS coordinates: Beginning: N 41.040401 0 -8.650098

End: N 41.018662 O -8.640646

CORGO RAIL TRAIL VII A POLICA DE AGLIJAR



crosses the entire

the two towns of the

Aquiar (head office) and

from the main roads, it

and a magnificent rural

environment, allowing

Pedras Salgadas (thermal

town). Physically separated

offers you safety conditions

Location: Vila Pouca de Aquiar Beginning: Torencinho, Parish of Telões End: Sabroso de Aquiar Length: 20 Km Access: N2 Road GPS coordinates: Beainnina: N 41.407639 0 -7.682827 End: N 41.596941 0 -7.573100



Accessibility for People with Reduced Mobility

Toilets available: Old Train Station of Vila Pouca de Aquiar, Sports Complex of Vila Pouca de Aquiar, Old Train Station of Pedras Salgadas and Interactive Tourist Shop of Pedras Salgadas.



Bicycle Storage and Parking Locations

External bicycle parking supports available throughout the rail trail and in the crossed urban perimeters, namely: Tourencinho, Gralheira, Zimão, Parada, Fontes, Mariais Roundabout, House of Culture (Casa da Cultura), Sports Complex and Pedras Salgadas.

Bike Rental and Repair

Casa Fontes / Pedras Salgadas tel.: 259 434 231

Creative Moto (repairing) Vila Pouca de Aquiar tel.: 259 107 500



José Joaquim David Cruz Pedras Salgadas tel.: 259 434 171 (SOS number)

Closest Health Centre/Hospital Centro de Saúde de Vila Pouca de Aquiar, N2 5450-011 Vila Pouca de Aquiar tel: 259 419 460 e-mail: csvilapouca@srsvreal. min-saude.pt

Fauna/Birdwatching

The rail trail crosses the extensive Aquiar Valley, in the heart of the national distribution area of the Therian wolf. Here visitors can see a wide range of birds of prey,

particularly the common buzzard and the common kestrel, which fly over the Alvão and Padrela Mountains. It is also common to find the grey heron and the stork. The gold-striped salamander and the Iberian emerald lizard or schreiber's green lizard are also easy to find, as well as a variety of butterflies, specially the alcon large blue (maculinea alcon).

Flora

While walking through the rail trail. you can also identify the trees that border the path. The most common are the oak and chestnut tree compositions, to which species such as the common hawthorn, holly, or birch are associated. In the fall, wild mushrooms sprout along the paths: from the dangerous amanita, to the delicious bloody milk cap, parasol mushroom and the bolete.

Picnic Parks

Forest Park of Vila Pouca de Aquiar Sabroso de Aguiar Leisure Park

Parks/Nature Reserves

Marão Forest Park of Vila Pouca de Aquiar Thermal Park of Pedras Salgadas

Natura 2000 Network - STC Alvão/

Tourist Attractions

Aquiar Castle Alvão Lagoon Roman Gold Complex of Tresminas Padre José Rafael Rodrigues Local Museum House of Culture (Old Train Station of Vila Pouca de Aquiar) Sports Complex of Vila Pouca de Aquiar Interactive Tourist Shop of Vila Pouca de Aquiar, in Pedras Salgadas Thermal Park of Pedras Salgadas Equestrian Centre of Pedras Salqadas Nature Shelters Network

Gastronomy and Wines

Wild kid, "maronesa" grilled yeal steak, wild mushrooms, Padrela chestnut, heather and blueberry honey.

Festivities and Events

Granite and Municipality Fair, June Honey and Handicraft Fair - Pedras Salgadas, August Onion Fair, September Gastronomic Exhibition (kid. chestnut, mushrooms), November



Mateus Palace

Piscais Bridge

São Bento

Real Cellar

June and July

Senhora da Guadalupe Church

Men's Hand Rock Engravings

"Tripas aos molhos" (cow entrails

with smoked ham and parsley),

"maronesa" PDO meat. Typical

galo", "pitos de Santa Luzia".

Festivities and Events

sweets: "covilhetes". "cristas de

Douro PDO Wines from the Vila

Vila Real International Circuit.

St. Peter (São Pedro), June

St. Anthony (Santo António), June

Handicraft and Gastronomy Fair,

end of November and beginning of

Gastronomy and Wines

Closest Health Centre/Hospital Centro Hospitalar de Trás-os-Montes e Alto Douro Centro de Saúde Nº 1 e Nº 2 de Vila Real

Fauna/Birdwatching Alvão Natural Park

Flora Alvão Natural Park


Picnic Parks Codessais Picnic Park

Parks/Nature Reserves Corgo Park Alvão Natural Park

Tourist Attractions

Forest Park Corgo Park Santa Margarida Bridge UTAD (University of Trás-os-Montes and Alto Douro)

December



CORGO RAIL TRAIL VILA REAL



The Corgo Rail trail is the result of the recovery of the old railway, which connected Vila Real to Vila Pouca de Aguiar, and was deactivated in 1990.

It is an uninterrupted, safe and enjoyable infrastructure where you can easily walk, ride a bike or a horse. Here vou can also admire a magnificent landscape where the Marão and Alvão Mountains and some heritage do stand out, without forgetting the outstanding wealth of fauna and flora along the way. It is a panoramic route with several leisure areas. Along the rail trail there are many trees, benches for a short rest, leisure areas and green spaces.

Location: Vila Real Beginning: Vila Real Station End: Municipality limits with Vila Pouca de Aguiar Length: 17,800 metres Access: Old railway GPS coordinates: Beginning: 33°15'8.6188"N 18°06'71.1413 "0 End: 37°64'9.2768"N 19°32'49.8017 "0

205 | CYCLE TRACKS, RAIL TRAILS AND GREENWAYS

Bicycle Storage and Parking Locations Vimioso Campsite

Closest Health Centre/Hospital Centro de Saúde de Vimioso Avenida de Alcanices Vimioso tel.: 273 512 705

Fauna/Birdwatching

Iberian Nature Park, Vimioso Tourism and Adventure

Flora

Iberian Nature Park, Vimioso Tourism and Adventure

Picnic Parks

Picnic Parks across the municipality

Parks/Nature Reserves

Iberian Nature Park, Vimioso Tourism and Adventure/Natura 2000 Network

Tourist Attractions

Algoso Castle Algoso Mother Church Vimioso Mother Church Atalaia Vimioso Thermal Spa Vimioso and Algoso Pillory City Archive Mother Church and Cabanais de Caçarelhos (Sheds)



Location: Fitness area Beginning: Vimioso Campsite End: Vimioso Public Swimming pools Length: 2,800 metres Access: Fitness area, public swimming pools and campsite GPS coordinates:

0 -6.516636

Beginning: N 41.593856

End: N 41.608272 0 -6.519472

stretches for 2,800 metres. It has a 2-metre-wide profile, a cement-coloured pavement, and connects the Campsite to the Public Swimming pools. It is a cycle and pedestrian circuit that has several fitness stations, distributed along the circuit, wooden facilities intended for physical, individual or group activity. The surrounding landscape is characterized by pine forests groves mounts

The Vimioso maintenance

circuit is a greenway that

thus being a route where the contact with nature is privileged. The spaces designed for leisure and where visitors can relax are placed in strategic points that allow splendid views on the surroundings, thus appealing appeal to the senses, balance and innerpeace.

VIMIOSO PARK

GREENWAY

VIMIOSO

forests, groves, mounts, grassland and wild forests,

Roman Bridges: Vimioso-Carção;

Vimioso - Cacarelhos; Algoso -

Pinelo - Argozelo: Santulhão -

Izeda; Algoso - S. Martinho do

Gastronomy and Wines

Typical Portuguese smoked

sausages (alheira, salpicão, botelo,

chabiana doce), "butelo" with dried

green bean pods (special smoked

wrapped with pork bladder), lamb

Mirandesa, hare rice, hoar stew.

dish), home-made bread, wild

"garrotes no pote" (traditional calf

sausage from Trás-os-Montes

stew, roast kid, steak à la

Matela;

Peso: S. Joanico

mushrooms. Local desserts:

marmalade, homemade goat

Festivities and Events

Bread Fair in Cacarelhos, Palm

"King of Portugal", September

Arts, Crafts and Flavours of

Vimioso, weekend hefore

S. Lourenço's Day, 10th of August

cheese.

Sunday

Christmas

chestnut pudding, chestnut cake,

Local wine and traditional liqueurs.



RIVERSIDE ROAD Greenway Vizela





Location: Riparian Area Beginning: Mourisco Surroundings End: Regato de Sá Length: 3,000 metres (approximately) Access: Riparian area of the Vizela River GPS coordinates: Beginning: 41°22'20.21"N 8°18'23.19"W End: 41°22'16.51"N 8°17'56.88"W

The Riverside Road Greenway is located on the left bank of the Vizela River. next to the beautiful Vizela Thermal Spa Park. This is a space that was recently requalified by the Vizela City Hall. The Riverside Road Greenway is often used by cyclists and even pedestrians who want to enjoy some long hikes. It has a self-draining painted floor, with horizontal signalling. The level of difficulty is quite low.

Bicycle Storage and Parking Locations

In the entrances of the Vizela Thermal Spa Park

Bike Rental and Repair

City Bike Edifício das Polés Parish Union of S. Miguel and S. João

Casa Coelho Rua Dr. Abílio Torres Parish Union of S. Miguel and S. João

Closest Health Centre/Hospital

Centro de Saúde de Vizela Travessa das Teixugueiras, nº7 Parish Union of S. Miguel and S. João 4815-531 Vizela tel.: 253 589 040 e-mail: director@csvizela-min-saude.pt

Fauna/Birdwatching Peacocks, squirrels and ducks

Flora

Sequoia sempervirens Endl. (coast redwood), magnolia grandiflora L, camellia japonica L, platanus x acerifolia (london plane) willd (plane tree), acer pseudoplatanus L. (other species of plane tree) and L. 'moltkey' (American basswood).

Picnic Parks

Picnic Park of São Bento das Peras'

Sanctuary São João Picnic Park Vizela Thermal Spa Park

Parks/Nature Reserves Vizela Thermal Spa Park

Tourist Attractions

Roman Bridge, NM Palace of Gominhães, PPI

Casa de Sá (Rural House) Mother Church of São Miguel (Classified Heritage) São Bento das Peras Sanctuary Manuel Faria Garden Praça da República, Bica Quente (Square) Praça do Município (City Hall Square), Vizela Forum Vizela Thermal Spa Park Vizela Thermal Spa

Gastronomy and Wines

"Bolinhol" or Vizela topped sponge cake. Vinho Verde wine.

Festivities and Events

Holy Week Celebration, week before Easter Vizela Roman Fair, June São Bento das Peras Festivity, 11th of June and the weekend after City and Municipality Festivities of Vizela, first half of August TOURIST INFORMATION CENTRE Largo São Sebastião Tel: +351 279 462 739 e-mail: turismo.alfandegafe@gmail.com www.cm-alfandegadafe.pt

ALFÂNDEGA DA FÉ

TOURIST INFORMATION CENTRE

Av. 25 de Abril Tel: +351 259 950 095 e-mail: turismo@cm-alijo.pt http://turismo.cm-alijo.pt/

AMARANTE INTERACTIVE TOURIST SHOP

Largo Conselheiro António Cândido Tel: +351 255 420 246 e-mail: turismo@cm-amarante.pt www.cm-amarante.pt/turismo

ARCOS DE VALDEVEZ INTERACTIVE TOURIST SHOP

Rua Prof. Doutor Mário Júlio Almeida Costa Tel: +351 258 520 530 e-mail: pit.arcosvaldevez@portoenorte.pt www.cmav.pt

SOAJO TOURIST INFORMATION CENTRE

Junta de Freguesia Lugar do Eiró 4970-660 Soajo Tel: +351 258 576 747

e-mail:

jf-soajo@freguesiasdeportugal.com www.cmav.pt

ARMAMAR

INTERACTIVE TOURIST SHOP

Av. Dr. António Oliveira Salazar Tel: +351 254 850 807 e-mail: turismo@cm-armamar.pt www.cm-armamar.pt

BARCELOS

TOURIST INFORMATION CENTRE

Largo Dr. José Novais, nº27 Tel: +351 253 811 882 e-mail: turismo@cm-barcelos.pt www.cm-barcelos.pt

BRAGA INTERACTIVE TOURIST SHOP

Av. da Liberdade, nº1 Tel: +351 253 262 550 e-mail: turismo@cm-braga.pt www.cm-braga.pt

BRAGANÇA

TOURIST INFORMATION CENTRE Avenida Cidade de Zamora Tel: +351 273 381 273 e-mail: turismo@cm-braganca.pt www.cm-braganca.pt

INTERACTIVE TOURIST SHOP

Rua Abílio Beça, 104 Tel: +351 273 304 200 e-mail: cmb@cm-braganca.pt www.cm-braganca.pt CABECEIRAS DE BASTO

TOURIST INFORMATION CENTRE

Praça da República, nº203 Tel: +351 253 669 100 +351 253 669 070 e-mail: pturismo@cabeceirasdebasto.pt www.cabeceirasdebasto.pt

CAMINHA

INTERACTIVE TOURIST SHOP Praça Conselheiro Silva Torres Tel: +351 258 921 952 e-mail: turismo@cm-caminha.pt www.caminhaturismo.pt

CASTELO DE PAIVA INTERACTIVE TOURIST SHOP

Largo do Conde Tel: +351 255 689 500 e-mail: pit.castelopaiva@portoenorte.pt www.cm-castelo-paiva.pt

CELORICO DE BASTO

INTERACTIVE TOURIST SHOP Praça Cardeal D. António Ribeiro Tel: +351 255 323 100 e-mail: lojaturismo@cmceloricodebasto.pt www.mun-celoricodebasto.pt

CHAVES

TOURIST INFORMATION CENTRE Praça de Camões Tel.: +351 276 340 500 - Ext. 416 e-mail: municipio@chaves.pt www.chaves.pt

VIDAGO TOURIST INFORMATION CENTRE

Estrada Nacional 2, nº 23-25 5425 - 323 Vidago e-mail: info@vidagustermas.com www.chaves.pt

CHAVES/VERÍN

TOURIST INFORMATION CENTRE OF VERÍN

Rua Irmáns La Salle Verín - Ourense (Espanha) Tel: +34 988 411 614 e-mail: turismo@verin.net

ESPINHO

INTERACTIVE TOURIST SHOP

Alameda 8, Centro Comercial Solverde 2, Loja 5 Tel: +351 224 901 316 e-mail: turismo@cm-espinho.pt www.cm-espinho.pt

ESPOSENDE

INTERACTIVE TOURIST SHOP Av. Eng. Eduardo Arantes e Oliveira, nº62 Tel: +351 253 961 354 e-mail: cit.esposende@cm-esposende.pt

www.visitesposende.com

FAFE

INTERACTIVE TOURIST SHOP Praça 25 de Abril

Tel: +351 253 504 294 +351 962 118 946 e-mail: geral@cm-fafe.pt www.cm-fafe.pt

FELGUEIRAS

INTERACTIVE TOURIST SHOP

Casa das Torres Av. Dr. Magalhães Lemos, nº23 Tel: +351 255 925 468 e-mail: lojadeturismo@cm-felgueiras.pt www.cm-felgueiras.pt

GONDOMAR

INTERACTIVE TOURIST SHOP

Travessa da Convenção de Gramido, nº41 Tel: +351 224 664 310 e-mail: turismo@cm-gondomar.pt www.cm-gondomar.pt

GUIMARĂES

INTERACTIVE TOURIST SHOP

Praça de S. Tiago Tel: +351 253 421 221 email: info@guimaraesturismo.com www.guimaraeturismo.com

LOUSADA Interactive tourist shop

Praça D. António Meireles, nº18 Silvares Tel: +351 255 820 580 e-mail: turismo@cm-lousada.pt www.lousada.pt

MACEDO DE CAVALEIROS

TOURIST INFORMATION CENTRE

Casa Falcão, Largo Manuel Pinto de Azevedo Tel: +351 278 426 193

e-mail: turismo@cmmacedodecavaleiros.pt www.cm-macedodecavaleiros.pt

MAIA

MAIA WELCOME CENTER INTERACTIVE TOURIST SHOP

Parque Central da Maia - 1º Piso, Loja 19 Rua Simão Bolívar Tel: +351 229 444 732 e-mail: turismo@cm-maia.pt www.visitmaia.pt

MATOSINHOS

INTERACTIVE TOURIST SHOP

Av. General Norton de Matos Tel: +351 229 392 412 e-mail: turismo@cm-matosinhos.pt www.cm-matosinhos.pt

LEÇA DA PALMEIRA TOURIST Information centre

Rua Hintze Ribeiro Tel: +351 229 392 413 e-mail: turismo@cm-matosinhos.pt www.cm-matosinhos.pt

MIRANDA DO DOURO Tourist information centre

Largo do Menino Jesus da Cartolinha Tel: +351 273 431 132 e-mail: turismo@cm-mdouro.pt www.cm-mdouro.pt

MIRANDELA TOURIST INFORMATION CENTRE

Rua D. Afonso III Tel: +351 278 203 143 e-mail: postoturismo@cm-mirandela.pt

www.visitmirandela.com

MONÇÃO Interactive tourist shop

Praça Deu-La-Deu, Casa do Curro Tel: +351 251 649 013 e-mail: turismo@cm-moncao.pt www.cm-moncao.pt

OLIVEIRA DE AZEMÉIS Interactive tourist shop

Rua Dr. Ernesto Soares dos Reis, nº156 Tel: +351 256 674 463 e-mail: turismo@cm-oaz.pt www.cm-oaz.pt

PAÇOS DE FERREIRA TOURIST INFORMATION CENTRE

Praça Dr. Luís Tel: +351 300 400 014

e-mail: cit@cm-pacosdeferreira.pt www.cm-pacosdeferreira.pt

PAREDES INTERACTIVE TOURIST SHOP

Largo da Estação, nº227

212 I NORTHERN PORTLIGAL

Tel: +351 255 788 952 e-mail: turismo@cm-paredes.pt www.cm-paredes.pt

PESO DA RÉGUA Interactive tourist shop

Avenida do Douro Tel: +351 254 320 230 e-mail: cmregua@cmpr.pt www.cm-pesoregua.pt

PONTE DA BARCA Interactive tourist shop

Rua Conselheiro Rocha Peixoto, 9 Tel: +351 258 455 246 e-mail: pit.pontedabarca@portoenorte.pt ww.cmpb.pt

PONTE DE LIMA

INTERACTIVE TOURIST SHOP Torre da Cadeia Passeio 25 de Abril, nº29 Tel: +351 258 240 208 e-mail: lojaturismo@cm-pontedelima.pt www.visitepontedelima.pt

PORTO

TOURIST INFORMATION CENTRE (CENTRE)

Rua Clube dos Fenianos, nº25 Tel: +351 223 393 472 e-mail: visitporto@cm-porto.pt www.visitporto.travel

TOURIST INFORMATION CENTRE (SÉ)

Terreiro da Sé Tel: +351 223 393 472 e-mail: visitporto@cm-porto.pt www.visitporto.travel

PORTO WELCOME CENTER

Praça Almeida Garrett, nº27 Tel: +351 258 820 270 e-mail: loja.pwc@portoenorte.pt www.portoenorte.pt

PÓVOA DE VARZIM Interactive tourist shop

Largo do Passeio Alegre Tel: +351 252 090 190 e-mail: pturismo@cm-pvarzim.pt www.cm-pvarzim.pt

RIBEIRA DE PENA

TOURIST INFORMATION CENTRE

Praça do Município Tel: +351 259 490 500 e-mail: geral@cm-rpena.pt www.cm-rpena.pt

SANTA MARIA DA FEIRA INTERACTIVE TOURIST SHOP

Rua Dr. Roberto Alves, nº52 Tel: +351 256 370 802 e-mail: gab.tuirsmo@cm-feira.pt www-cm-feira.pt

SANTO TIRSO

INTERACTIVE TOURIST SHOP

Largo Coronel Batista Coelho, porta 5 Tel: +351 252 830 411 e-mail: turismo@cm-stirso.pt www.cm-stirso.pt

S. JOÃO DA MADEIRA Interactive tourist shop

Torre da Oliva Rua Oliveira Júnior, nº591 Tel: +351 256 200 204 e-mail: turismoindustrial@cm-sjm.pt www.turismoindustrial.cm-sjm.pt

SERNANCELHE

INTERACTIVE TOURIST SHOP Avenida Dr. Oliveira Serrão, nº6

Tel: +351 254 598 300 e-mail: sasc@cm-sernancelhe.pt www.cm-sernancelhe.pt

TAROUCA

INTERACTIVE TOURIST SHOP

Av. Professor Leite Vasconcelos Tel: +351 254 781 461 e-mail: turismo@cm-tarouca.pt www.tarouca.ot

TORRE DE MONCORVO

INTERACTIVE TOURIST SHOP Rua dos Sapateiros, nº15 Tel: +351 279 252 289 e-mail: turismo@torredemoncorvo.pt TROFA

INTERACTIVE TOURIST SHOP

Parques Nossa Senhora das Dores e Dr. Lima Carneiro / Rua Padre Joaquim Augusto da Fonseca Pedrosa / Fórum Trofa XXI, nº92 Tel: +351 965 862 971 e-mail: turismo@mun-trofa.pt www.mun-trofa.pt

VALE DE CAMBRA

INTERACTIVE TOURIST SHOP

Av. Camilo Tavares de Matos, nº458 Tel: +351 256 420 510 e-mail: geral@cm-valedecambra.pt www.cm-valedecambra.pt

VALENÇA

TOURIST INFORMATION CENTRE

Paiol do Campo de Marte Coroada - Praça Forte de Valença Tel: +351 251 823 329 / +351 251 823 374 e-mail: turismo@visitvalenca.com www.visitvalenca.com

VIANA DO CASTELO VIANA WELCOME CENTER TOURIST INFORMATION CENTRE

Praça do Eixo Atlântico Tel: +351 258 098 415 e-mail: vwc@vivexperiencia.pt www.vivexperiencia.pt/ vianawelcomecenter

www.torredemoncorvo.pt

VILA DO CONDE

TOURIST INFORMATION CENTRE Rua 25 de Abril, nº103 Tel: +351 252 248 473/74/75 e-mail: turismo@cm-viladoconde.pt

www.cm-viladoconde.pt

INTERACTIVE TOURIST SHOP

Rua Cais das Lavandeiras Tel: +351 252 248 445 e-mail: turismo@cm-viladoconde.pt www.cm-viladoconde.pt

VILA FLOR

TOURIST INFORMATION CENTRE

Largo Doutor Alexandre de Matos Tel: +351 278 512 373 e-mail: geral@vilaflor.pt www.cm-vilaflor.pt

VILA NOVA DE CERVEIRA

INTERACTIVE TOURIST SHOP

Praça do Município Edifício da Casa do Turismo Tel: +351 251 708 023 e-mail: turismo@cm-vncerveira.pt www.cm-vncerveira.pt

VILA NOVA DE FAMALICÃO Interactive tourist shop

Praça D. Maria II Tel: +351 252 320 900 e-mail: camaramunicipal@ vilanovadefamalicao.org www.vilanovadefamalicao.org

VILA NOVA DE GAIA Interactive tourist shop

Avenida Diogo Leite, nº135 Tel: +351 223 758 288 e-mail: turismo@cm-gaia.pt www.cm-gaia.pt

VILA POUCA DE AGUIAR Interactive tourist shop

Avenida Lopes de Oliveira Pedras Salgadas Tel: +351 259 439 000 e-mail: turismo@cm-vpaguiar.pt www.cm-vpaguiar.pt

VILA REAL Interactive tourist shop

Avenida Carvalho Araújo, nº94 Tel: +351 259 308 170 e-mail: geral@cm-vilareal.pt www.cm-vilareal.pt

VIMIOSO

TOURIST INFORMATION CENTRE

Largo Mendo Rufino Tel: +351 273 518 120 e-mail: gi.cmv@cm-vimioso.pt www.cm-vimioso.pt

VIZELA Interactive tourist shop

Rua Dr. Alfredo Pinto, nº42 -Caldas 4815-397 Vizela Tel: +351 253 489 644 e-mail: turismo@cm-vizela.pt www.vizela.pt

AEROPORTO FRANCISCO SÁ Carneiro

INTERACTIVE TOURIST SHOP

Aeroporto do Porto - Pedras Rubras Tel: +351 258 820 270 e-mail: loja.aeroporto@ portoenorte.pt www.portoenorte.pt

> **general coordination** Isabel Ferreira de Castro

design Cristina Lamedo

technical coordination Paula Reis

Lidergraf legal deposit 444750/18

print

Isabel Lima technical team Pedro Botelho

Sandra Martins

organization

Paula Reis

edition tpnp©2018

texts and photographs Municipalities represented

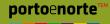
translation BabeliUM Centro de Línguas da Universidade do Minho Cofinanciamento







Fundo Europeu de Desenvolvimento Regiona



Turismo do Porto e norte de Portugal, E.R. Castelo de Santiago da Barra 4900-360 Viana do Castelo Portugal



www.portoenorte.pt

turismo@portoenorte.pt tel.: +351 258 820 270 edition©tpnp '18